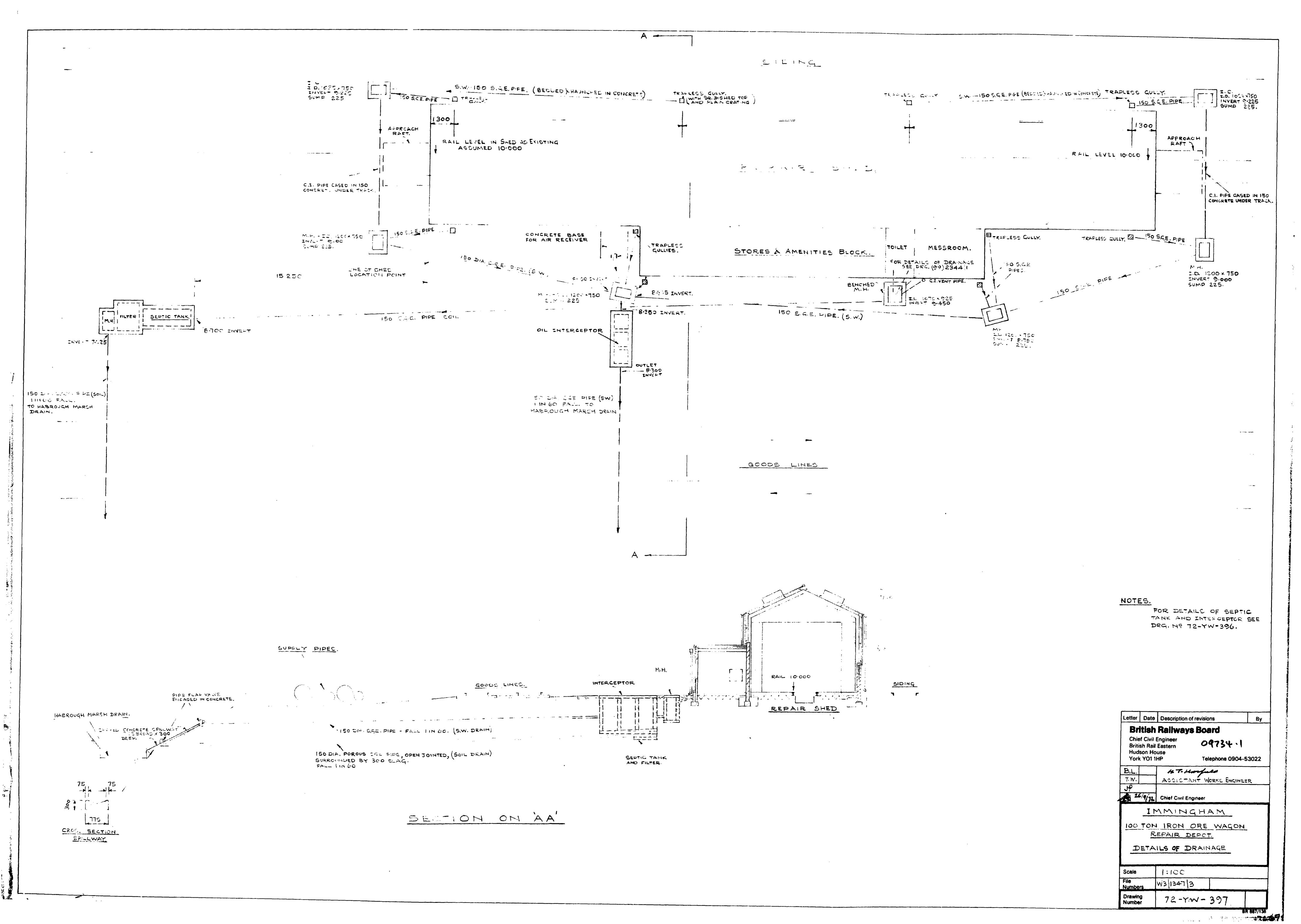
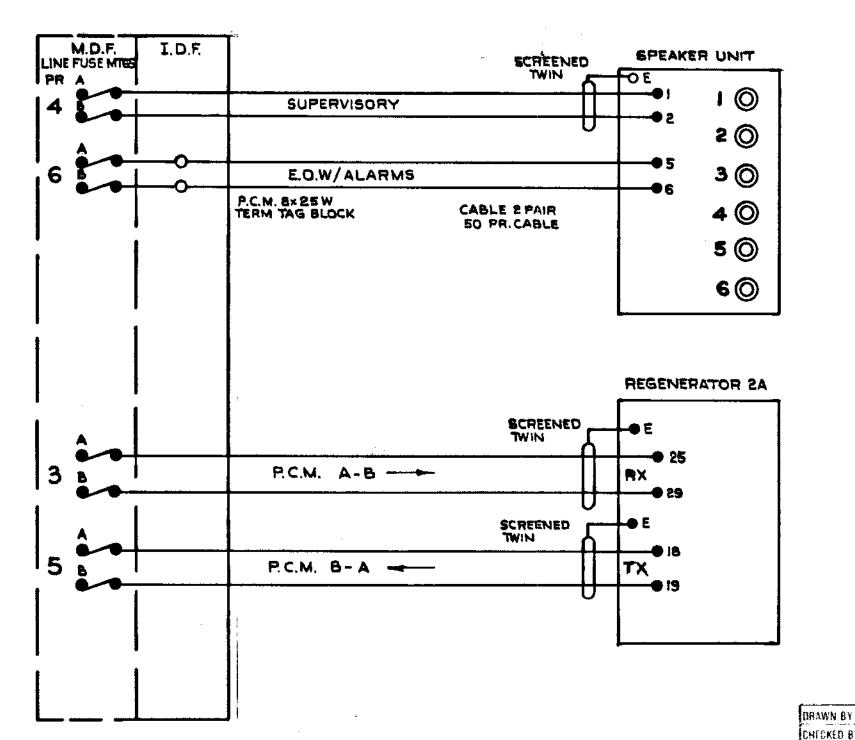
Appendix D – Utilities Report (5/6)







A.F.C./M.F.C. char CHECKED BY

ASST, LEL FNG

57.2990 CORR. REF. 199120 10531 AUTHORITY 14.6.74

PHO. BALDWIN

BRITISH RAILWAYS

E REGION

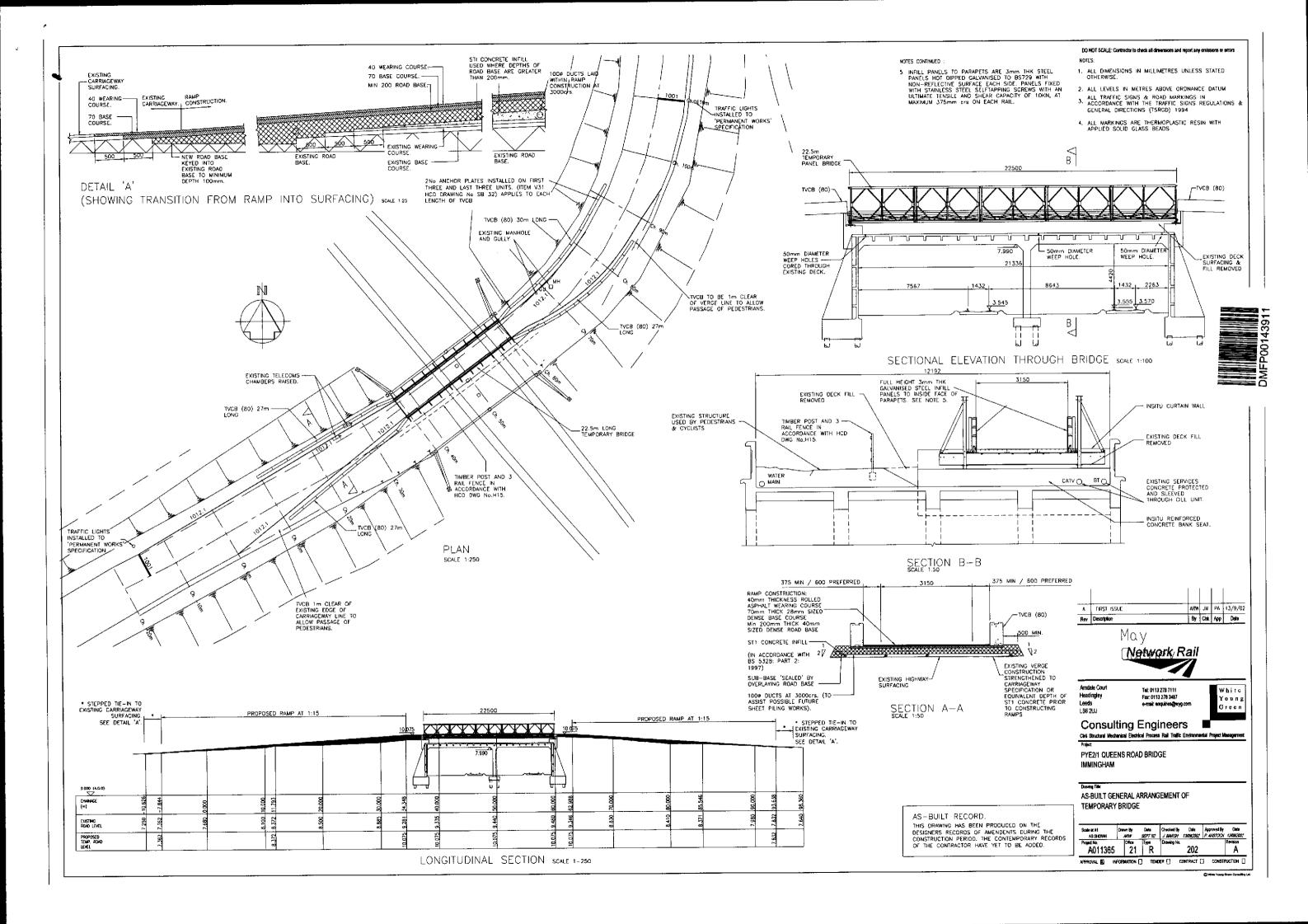
#290.] (A1#P

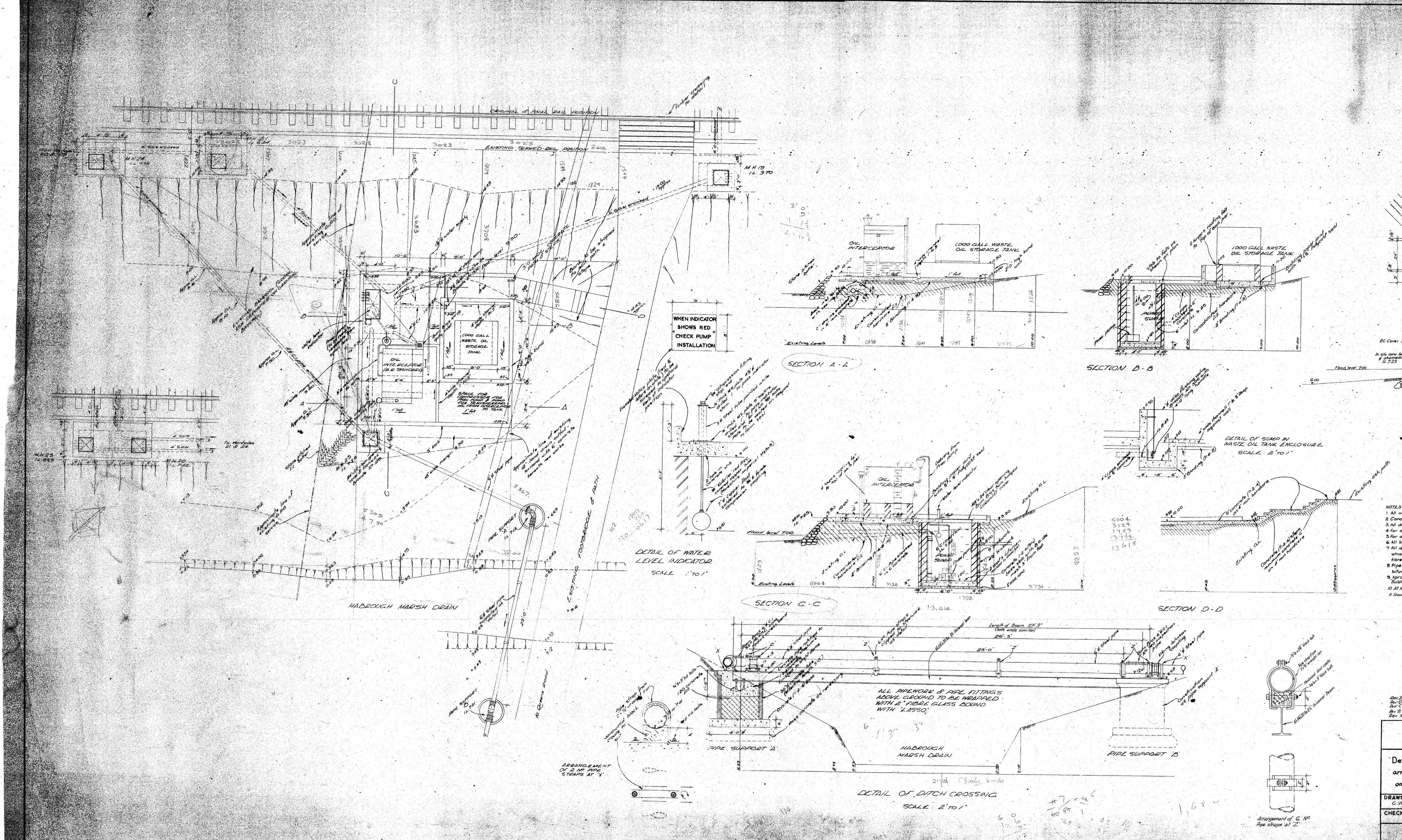
ENGINEER'S OFFICE YORK

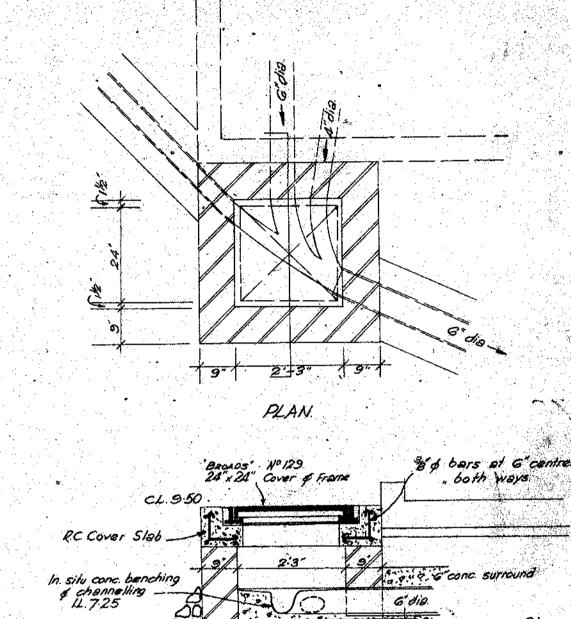
ISSUE

IMMINGHAM P.C.M. SYSTEM

TERMINAL - M.D.F. WIRING DETAILS







week mix conc. fill where

1 All concrete to be 1:2:4 (3v) mix unless noted. 2. Concrete blinding to be 1:4:8 (I.N.) mix.
3. All drains cased in 6" thick concrete 1:24:6 (2.N.) mix

4. For details of reinforced concrete work see drawing nos PD/616/DEA
5. For details of mechanical and electrical work see particular drawings
6. All brickwork to be 2nd quality engineering bricks.
7. All drainage pipework and fittings shown on this drawing which are above ground, are to be wrapped with 2" of fibre glass and bound with 'Lasso'.
8. Pipe support beam and fittings to be painted 2 casts bituminous paint.
9. Append to be treated with 'Luthurin' No. 5. Oblemeble from

9 Apron to be treated with 'Lithurin' No 5. Oblainable from "Building Products" Warpla Ro. S.W. 18. 10. All horizontal joints in paving to be scaled with Polycast 2'x 2 cross-section Il Stone pitching to better to be jointed with & badded in cement moter. (1:6)

Rev. E. 29065 Inverte levels afeffluent atrain from office defores amerided.

Rev'D 5865 Levels added to slab. Level Indicator, Pump Sumplase & steps amended.

Rev'C 29665 Pipe support beam & strap details amended.

Rev. B' 15665 Steps, path & position of M.H. 25 amended.

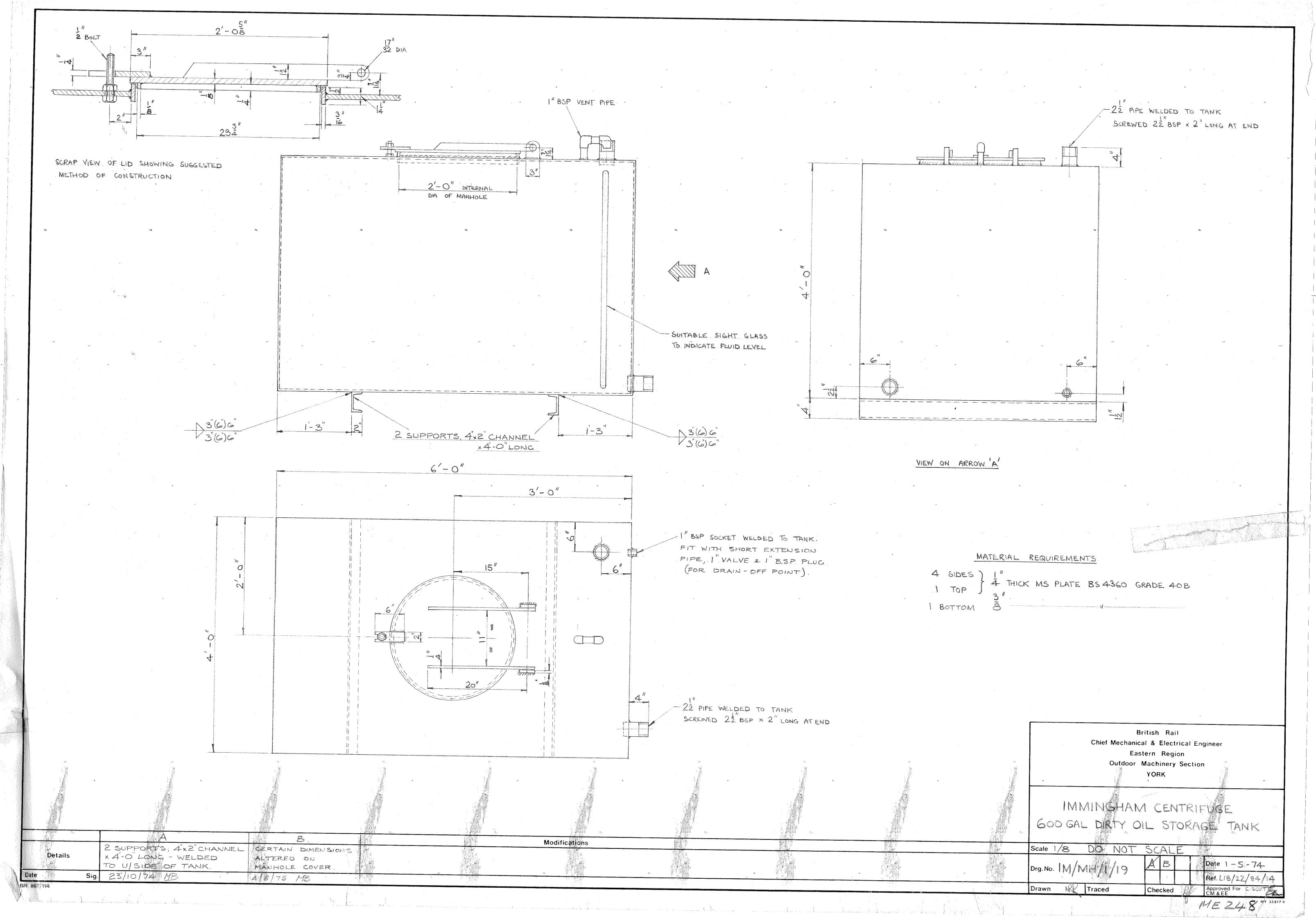
Rev. A Generally Revised and Redrawn

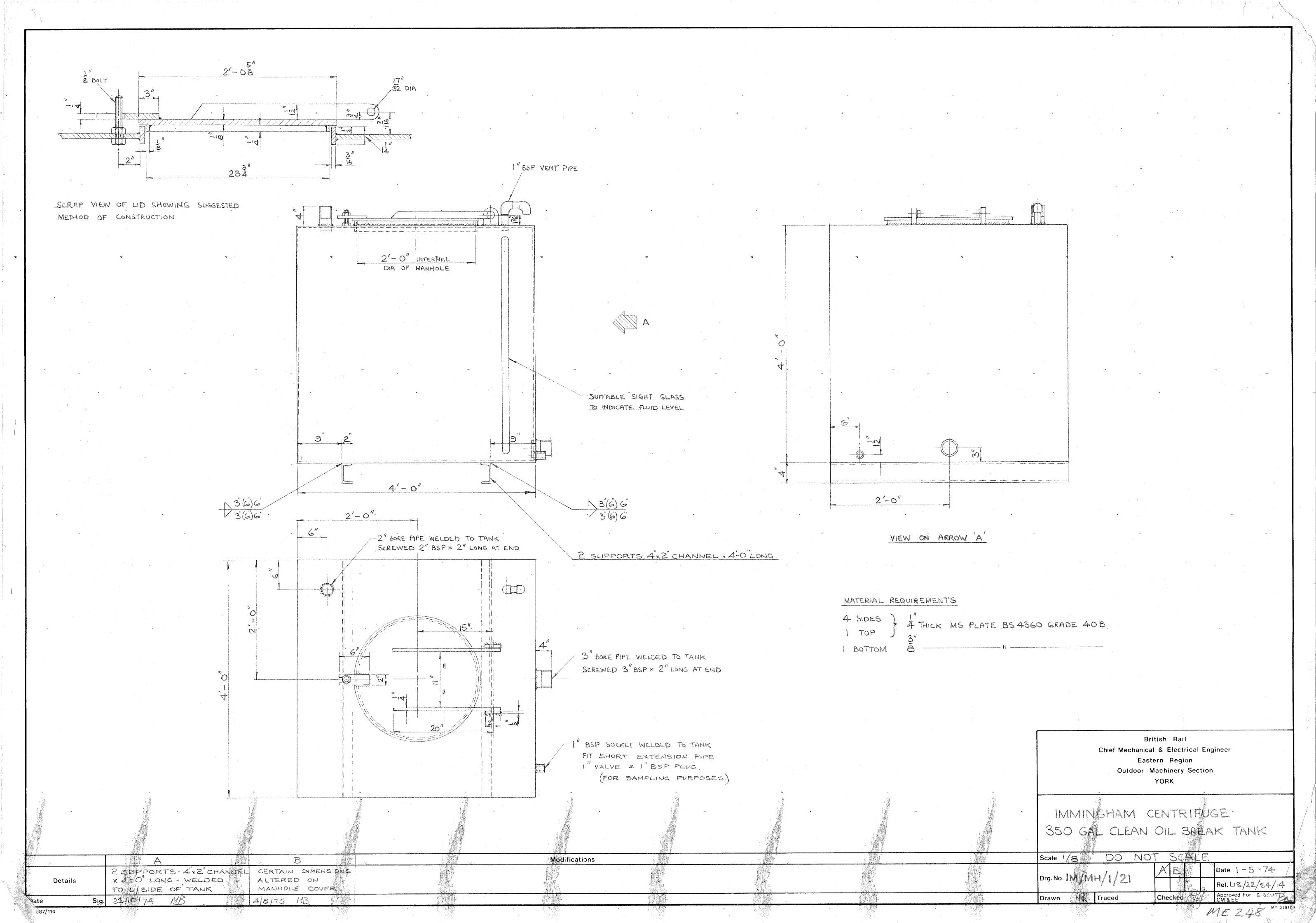
BRITISH RAIL

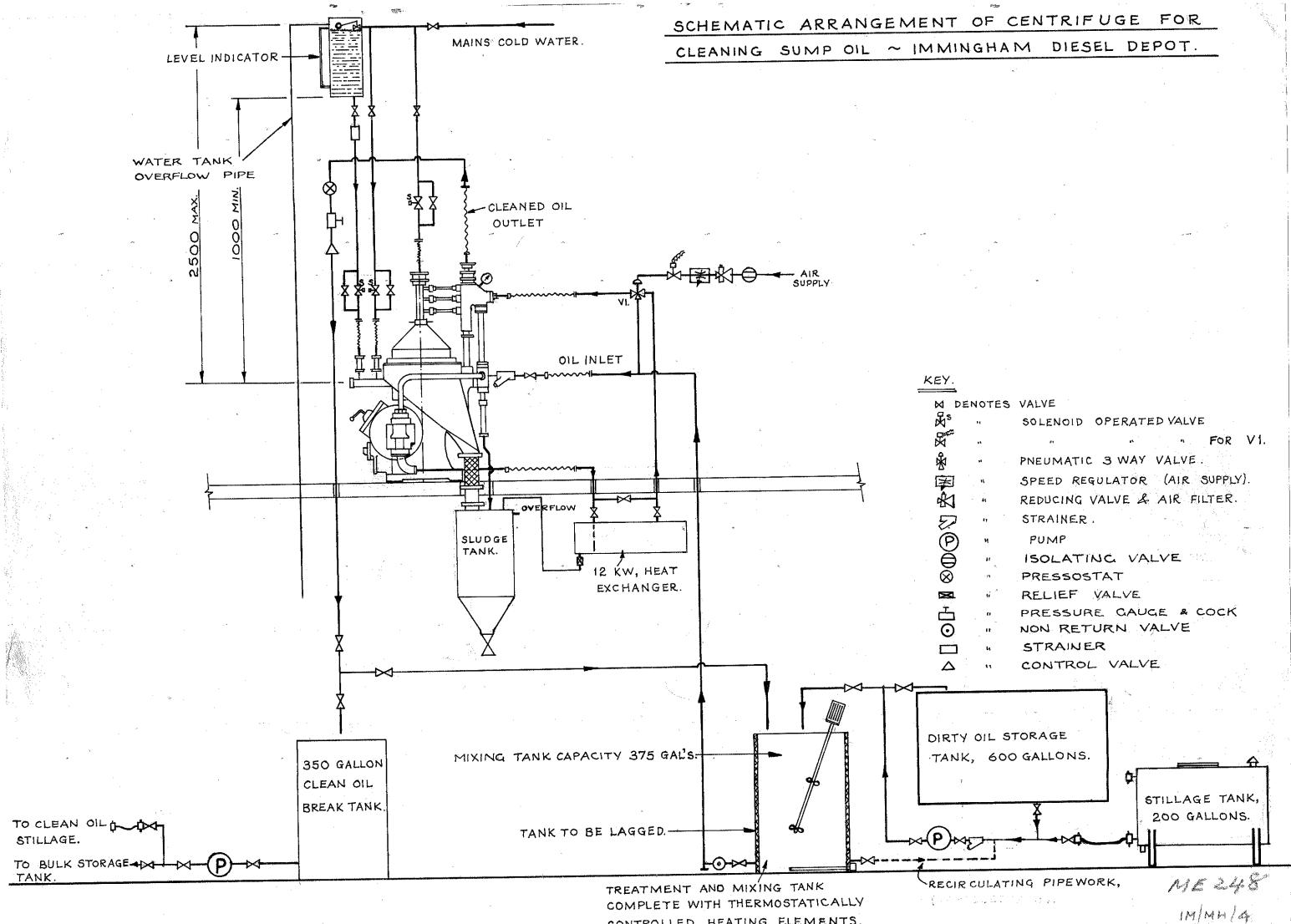
Diesel Service Station Immingham.

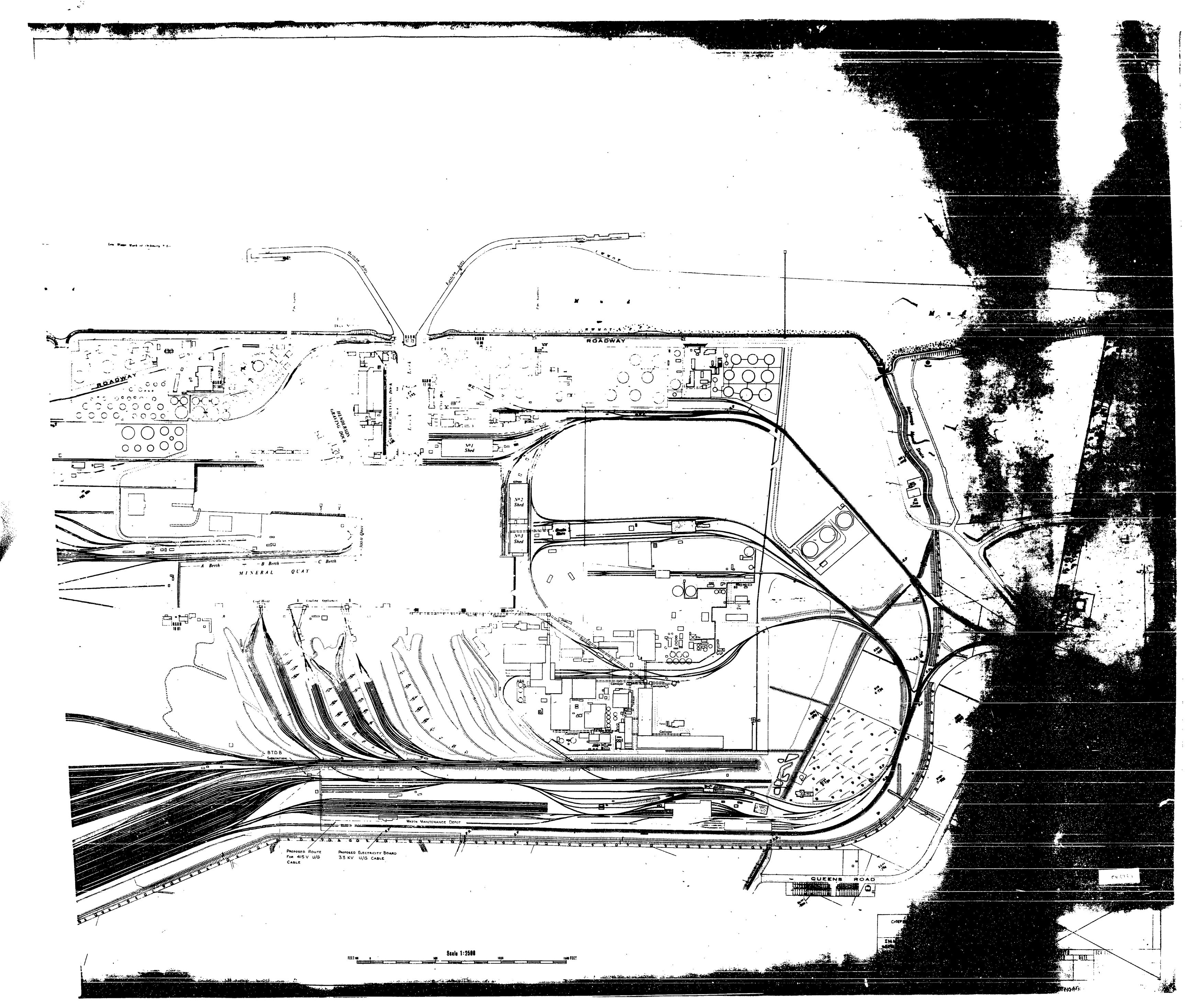
Detail of Outfall Drain and General arrangments of waste oil installation on outfall drain.

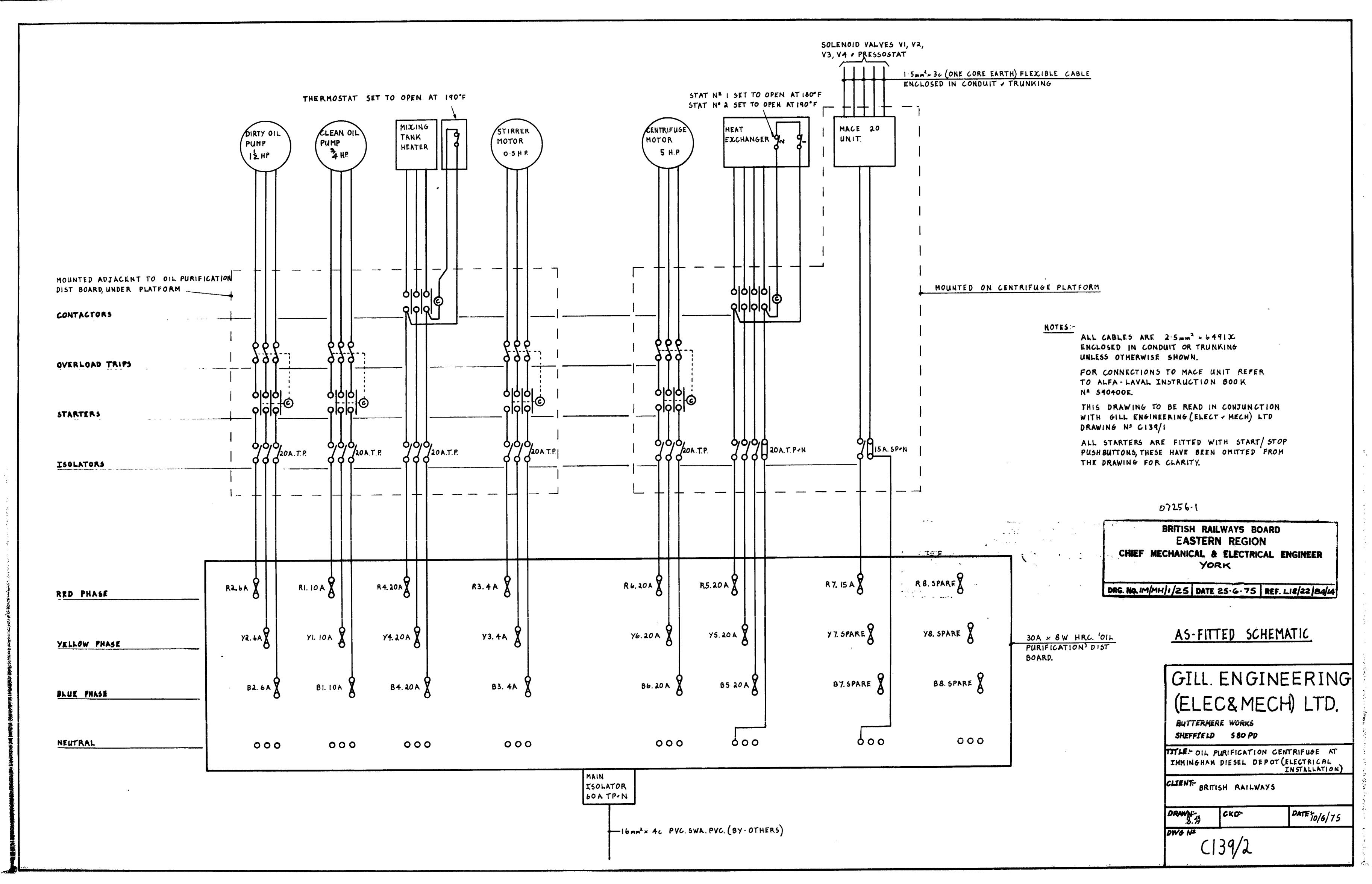
E.D. 1897/2 GEORGE WIMPET & COLLTD. 27 HAMMERSMITH GROVE. E.D. N. D. C. N. W. 6

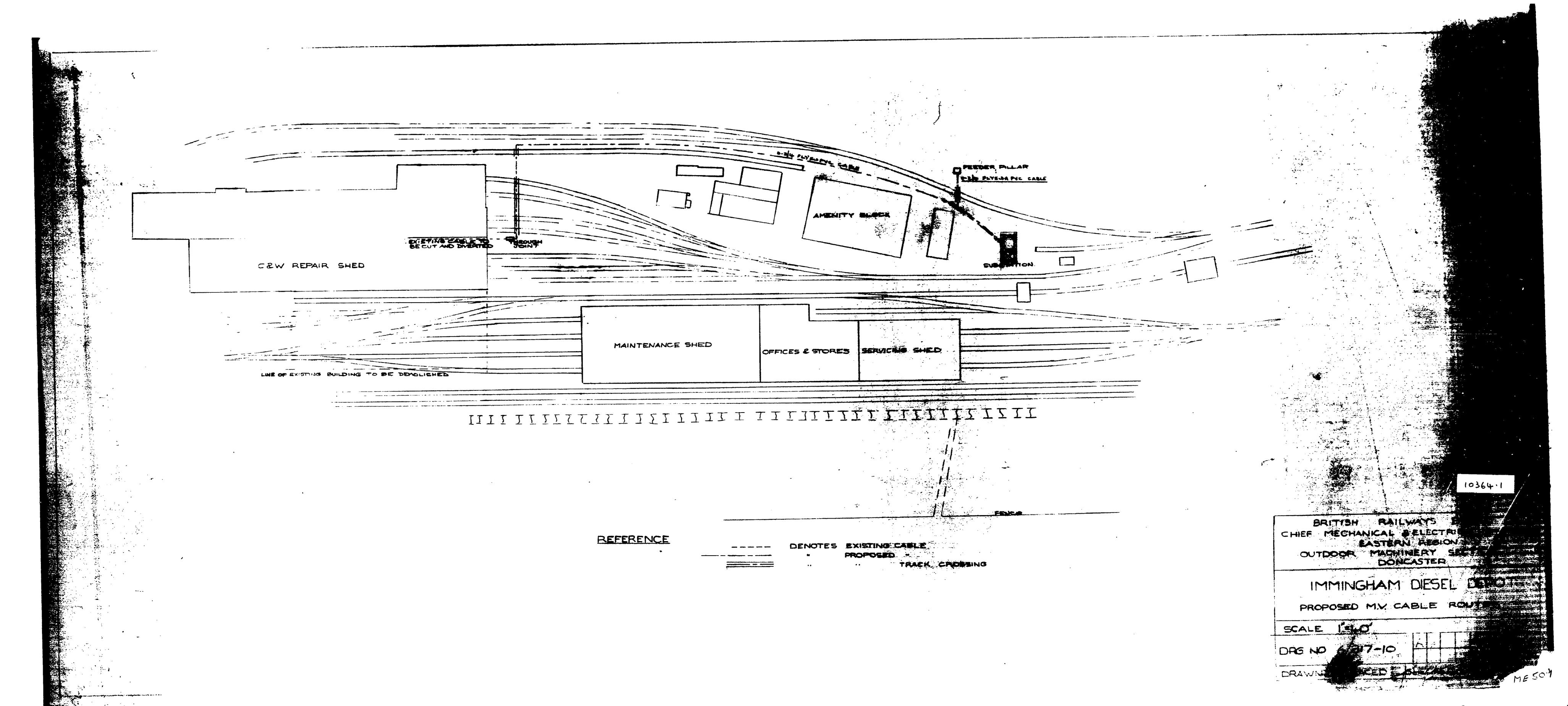












The Court of the Court of the Court of the Court of the The The True of the Article Article of the Court of t THE THE THE THE THE THE PERSON AND A DESTRUCTION OF THE STEWARD THE SELECTED BY OFFERT ON OF THE STREET & HALLE The state of the state of the state of The Company of the Company of the Company of the Company of the Carrest The Carrest Live The Rack Provided the The Host, Firmed THE REPORT OF THE RESERVE OF A CONTROL THE THE TIME OF MAIN OF A PROMERT AND THE DEF LOAD IN FIRE OF THE PARTY OF THE POST AND THE PARTY OF THE PART The Control of the Control of the Control of the Control of the State of the State State of the State of the Control of the Co The state of the s A Land on the contract of the second of the TO THE TO THE TOTAL CONNECT ON WAITE CONSTITUTE CEREATE. AND AFTEN FALLER the contract of the state of th TO THE TO THE PERSON OF THE THE THE THE PARTY CONTINUE CONTROL OF EACH IS EFFECTED BY A PRESSURE SUITER INTERCH THE RESPECT OF THE PROPERTY OF 1 4. TE . THE THAN A THE SEE LEADING POINT TO BE OF SUITABLE HOUSE METALLI PIND MATERIAL 2 to come the terrest to be one to BSS 1287 HEAVENING BY MEANING BY MEANINGS. I Such a Expansion Jungs To be princed where Necessary On Non-Metablic Prework 4 SEE THE 'IL C. 317-4 FOR SEE TALOUT OF SERVICES IN SERVICING SHED AND CRIMPY BLOCK (LOWER LEVEL) GIL ; - - - MAINTENANCE SHED The first term of the first of the first term of GERMAN GHED

I - WATE VALUE TO WISH OF STREET

Marie Carlot Car

Z = 200 / 100 10

🕳 👚 🚅 🕶 🕬

X - Same and the second

- 👊 - Calle Calaborie Color - Mai

The first of the second second

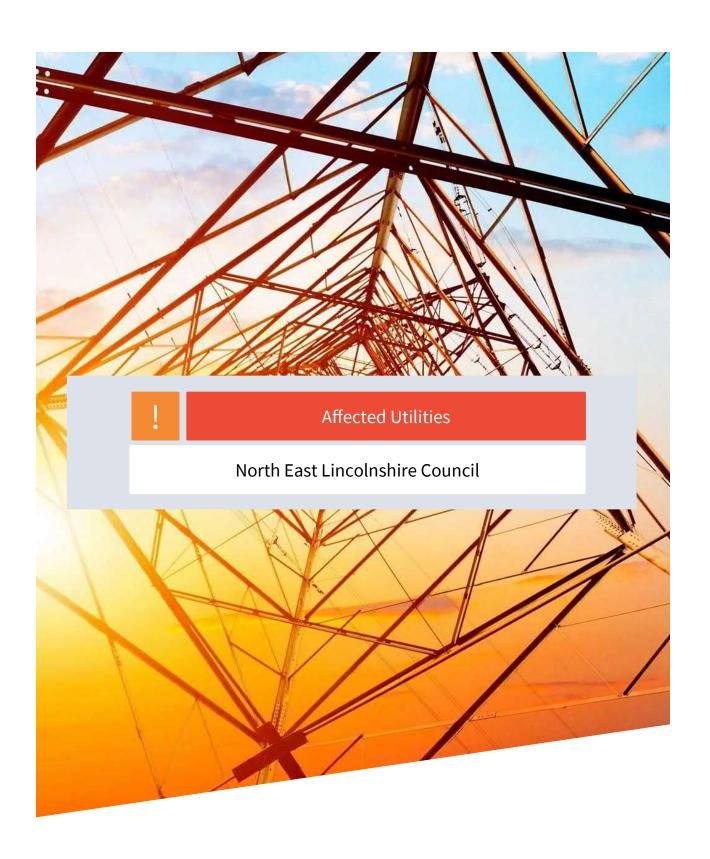
KI - Checo was

- - M-

We there we want

OUTCULE MACHINERY SECTION

LUBRICATING O'L METALLATION





From: Malcolm Kearns (Engie) < Malcolm.Kearns@nelincs.gov.uk>

Sent: 29 September 2021 16:49
To: Utility Solutions GDC Requests

Subject: Saved/RPA RE: Plant Enquiry - 100245 - Site off Queens Road, Immingham

- Please respond by 13/10/2021

Attachments: LM_100245.pdf

Reference: 100245

Site Name: Site off Queens Road, Immingham

I refer to your email dated 27th September 2021, regarding the location of any highway underground apparatus **Site off Queens Road, Immingham.**

I have enclosed plans from within our authority area indicating highway assets within the vicinity and only in area 2, DN41 please note however, none of the gully leads are shown, but should be anticipated to be connected directly into the public sewers. Apparatus which is visible on the surface such as lighting, traffic signal equipment and illuminated signs are shown. I would advise you that there might be electrical cables serving highway apparatus, which are not shown on Electricity Company's records. These cables could be connected to a photocell switch and may therefore not be energised during daylight hours.

My records of underground apparatus are not complete. Please take reasonable care to identify and protect any additional apparatus, which you may discover. I will require an adequate replacement of any apparatus, which is damaged. Should any pipe, drain, sewer, culvert or land drain be damaged during the works then a member of the Council's Drainage Section should be contacted to arrange inspection and agree the method of repair.

I would appreciate your assistance in informing me of the location of any additional apparatus, which you may discover, so that I can improve my records.

Regards

Malcolm

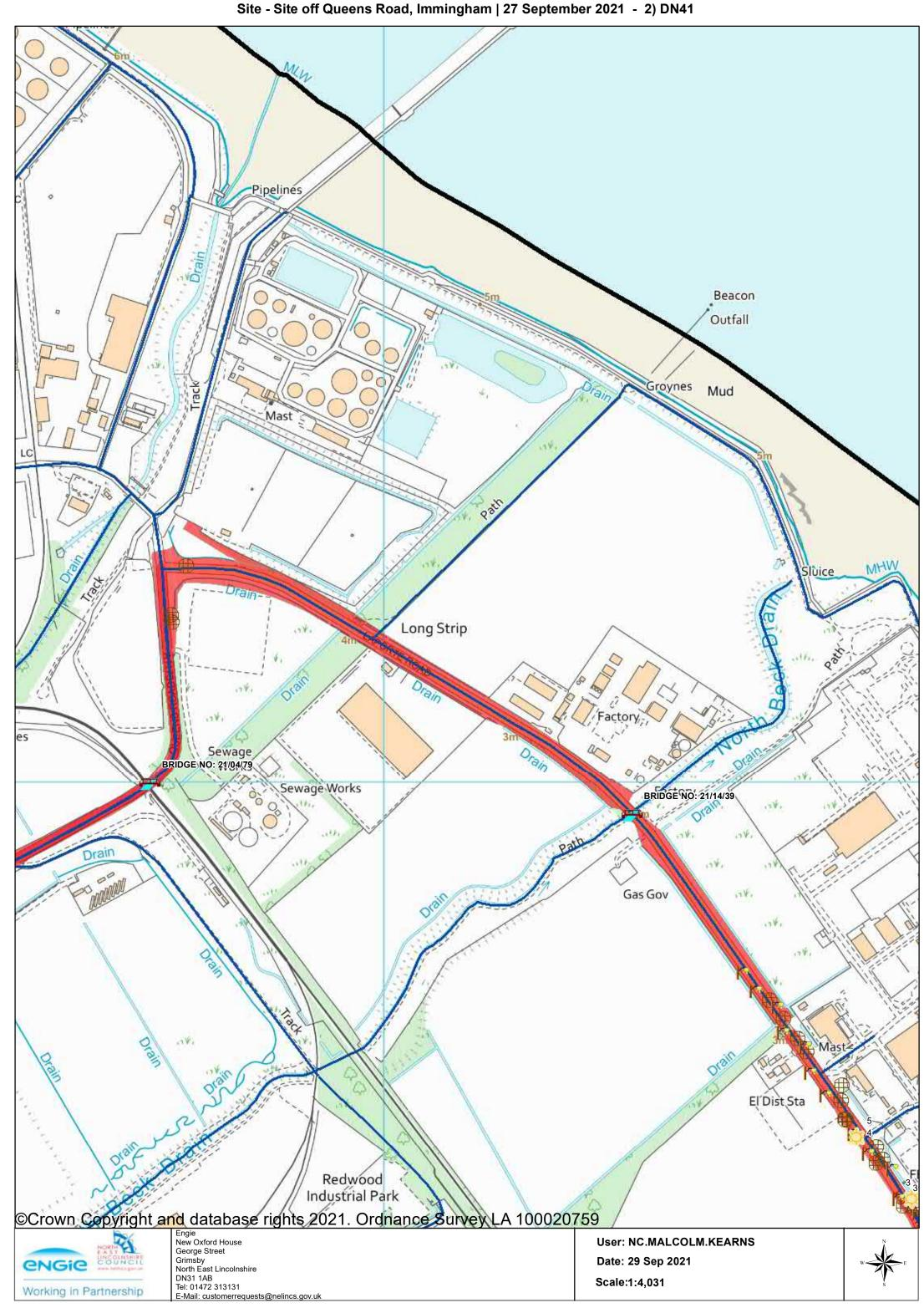
Malcolm Kearns

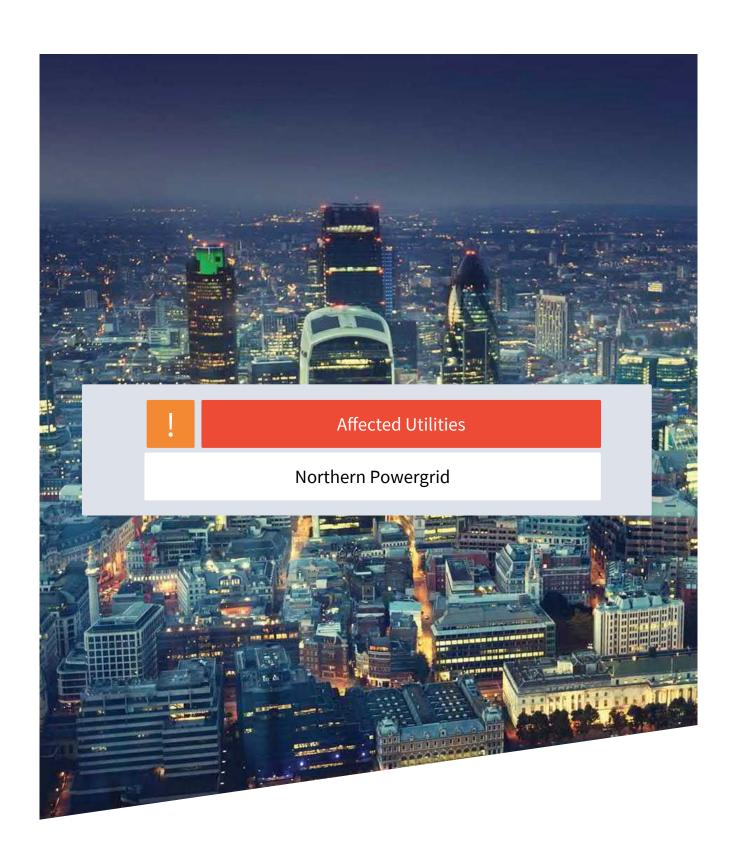
Higway Asset Management Officer, Street Authority Custodian Highway Assets Places & Communities North – NEL Te +44 (0) 14 7232 4496 Mobile +44 (0) 7775 018247 | Fax +(0) 14 7232 5657



engie.co.uk

New Oxford House, George Street Grimsby, North East Lincolnshire, DN31 1HB











Date: 30/09/2021

Mr Evans The Hub, 500 Park Avenue, Aztec West, Bristol BS32 4RZ Tel: 0191 229 4294
Northern Powergrid Records Information Centre
New York Road
Shiremoor
Newcastle Upon Tyne
NE27 0LP

Dear Mr Evans

Enquiry No: SD641834 Scheme Reference: 100245

Thank you for using Northern Powergrid's online Safedig service for your planned works.

Your plan has been generated using our most up to date information. Due to the nature of the information we hold and how often works on the network are carried out, we can only guarantee this plan at the time of generation. We will do our best to notify you if we update the information in your indicated area, but you should endeavour to obtain an up to date plan whenever you commence your works.

The map that has been provided to you will show all the relevant Northern Powergrid electricity cables that are in your indicated dig site, we have included some of the surrounding area as well in case your dig extends further than you previously thought. At any point you may re-apply for your plan to increase the indicated area using the previously submitted details. This plan will be valid for 30 days from the point at which it became available to you.

The enclosed mains records only give the approximate location of known Northern Powergrid apparatus in the area. Great care is therefore needed and all cables and overhead lines must be assumed to be live.

Please note that while all efforts are made to ensure the accuracy of the data, no guarantee can be given. We would refer you to the Health & Safety Executive's publication HS(G)47 "Avoiding Danger From Underground Services" which emphasises that:

- Plans must only be used as a guide in the location of underground cables. The use of a suitable cable-tracing device is essential and careful hand digging of trial holes must be carried out to positively identify and mark the exact route of the cable. You should also bear in mind that a cable is unmistakably located only when it has been safely exposed.
- Cable depths are not generally indicated on our records and can vary considerably even when shown.
- Great caution must be exercised at all times when using mechanical plant. Careful trial digging should always be carried out on the whole route of the planned excavation to ascertain if cables exist.

The Health & Safety executive have another publication, GS6 "Avoidance of Danger from Overhead Electric Lines" that you should be aware of if your work is near overhead powerlines. Both of these documents provide comprehensive guidance for observance of statutory duties under the Electricity at Work Regulations 1989 and the Health & Safety at Work Act 1974. Our provision of these records is based upon the assumption that people using them will have sufficient competence to interpret the information given. Any damage or injury caused will be the responsibility of the organization concerned who will be charged for any repairs.

Please note ground cover must not be altered either above our cables or below overhead lines, in addition no trees should be planted within 3 metres of existing underground cables or 10 metres of overheadlines. All our apparatus is legally covered by a wayleaves agreement, lease or deed or alternatively protected under

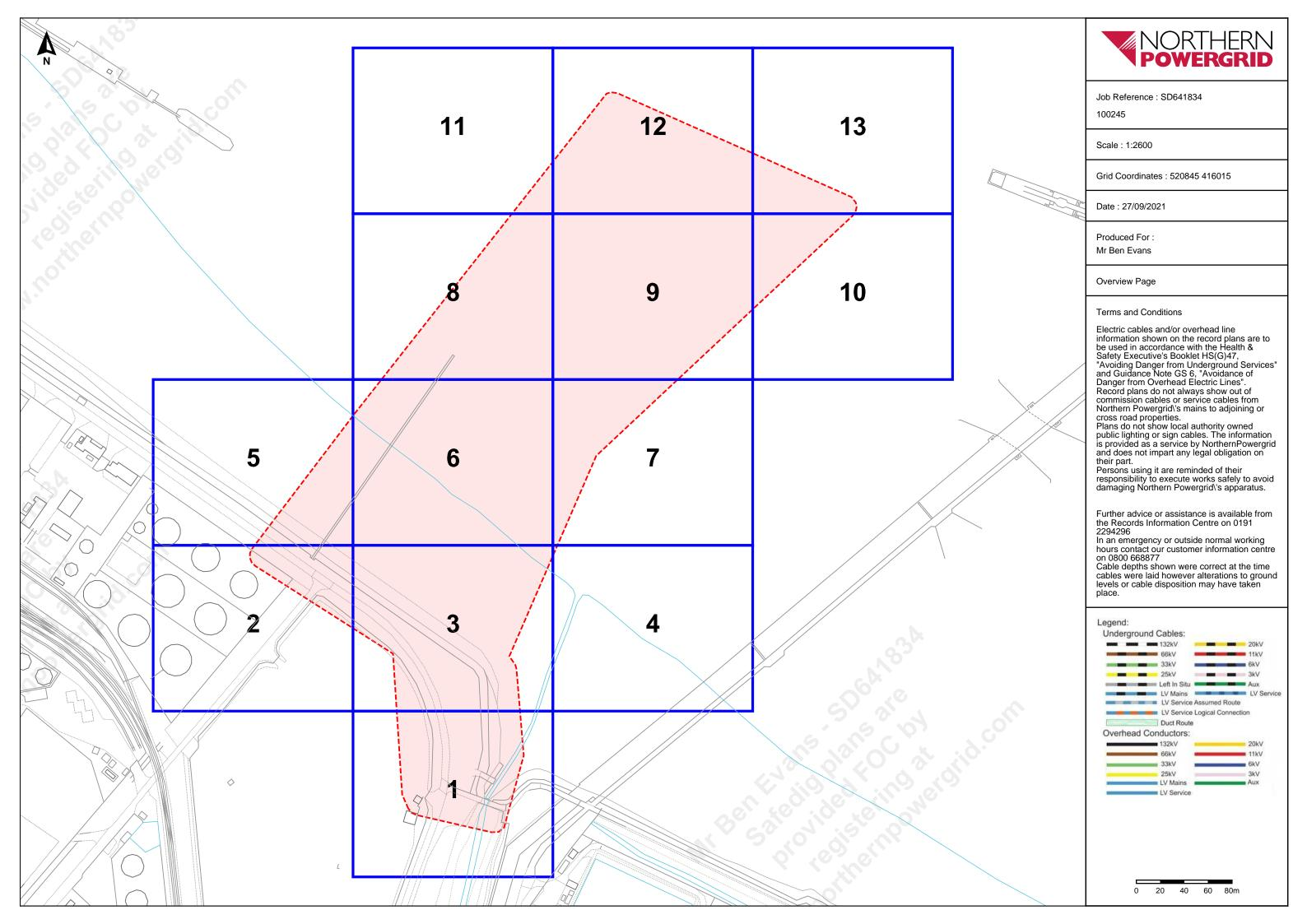
the Electricity Act 1989. Should any alteration/diversion of our Company's apparatus be necessary to allow your work to be carried out, budget costs can be provided by writing to Network Connections, Alix House, Falcon Court, Stockton On Tees, TS18 3TU.

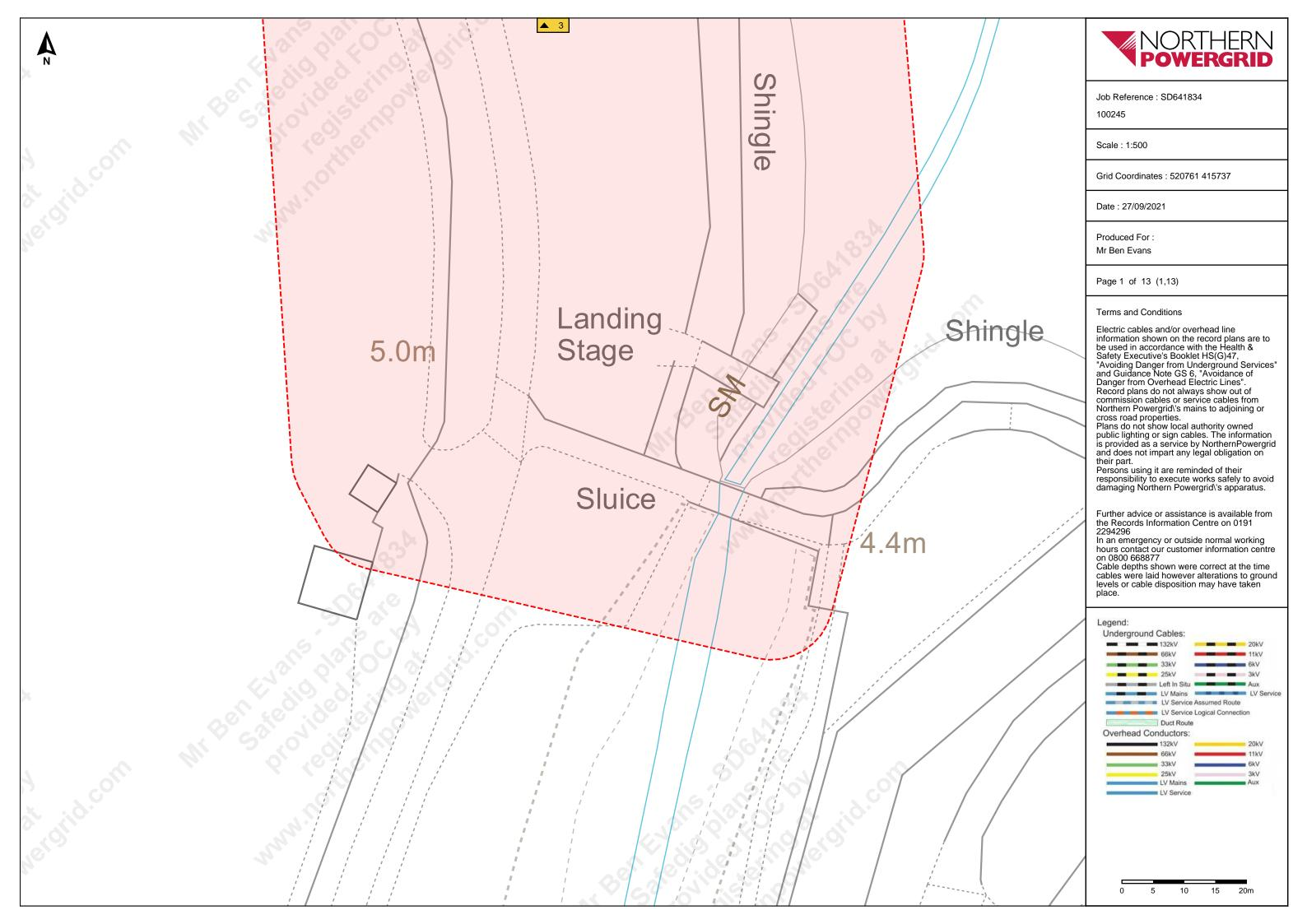
Tel:0800 0113433

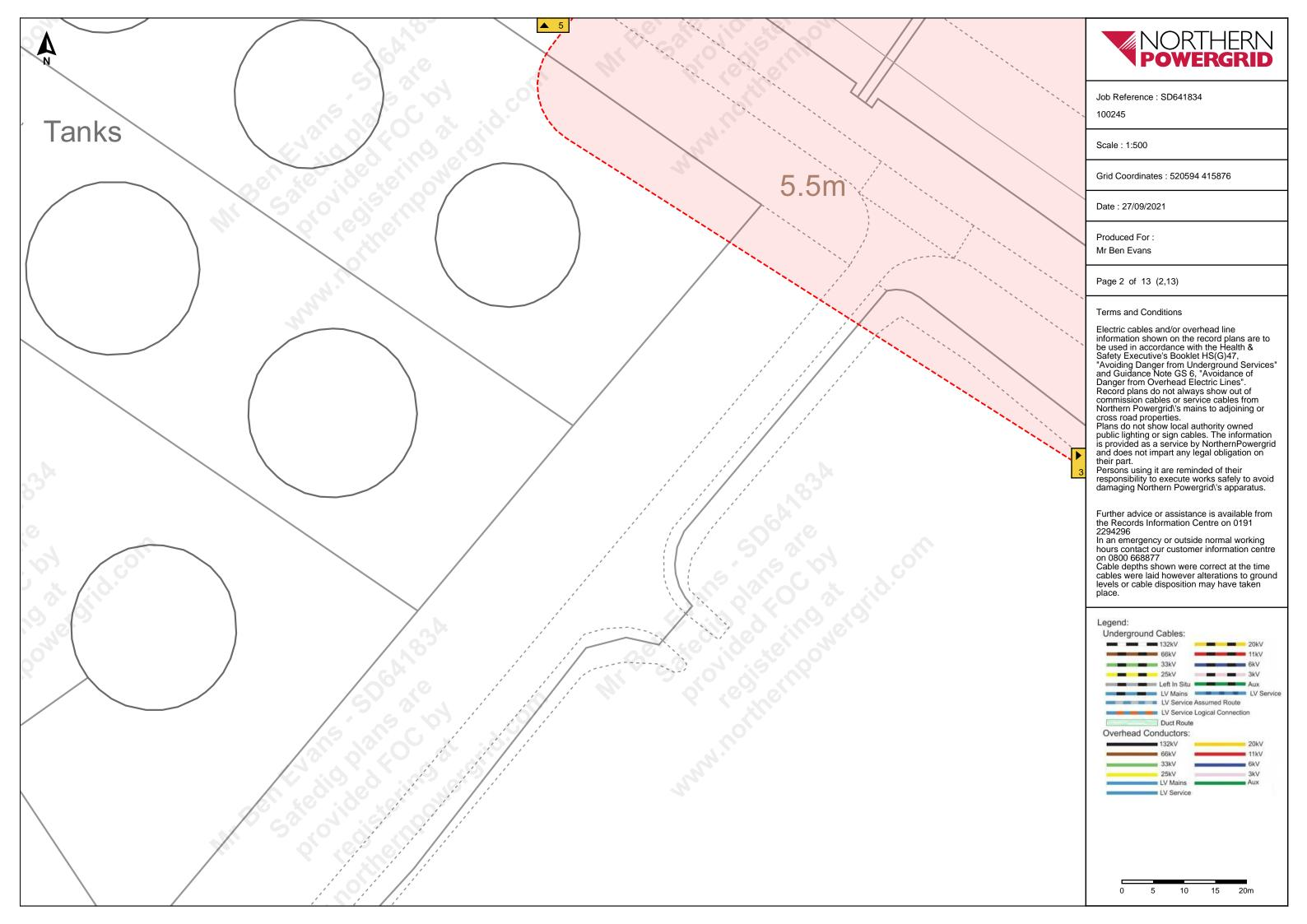
Yours faithfully,

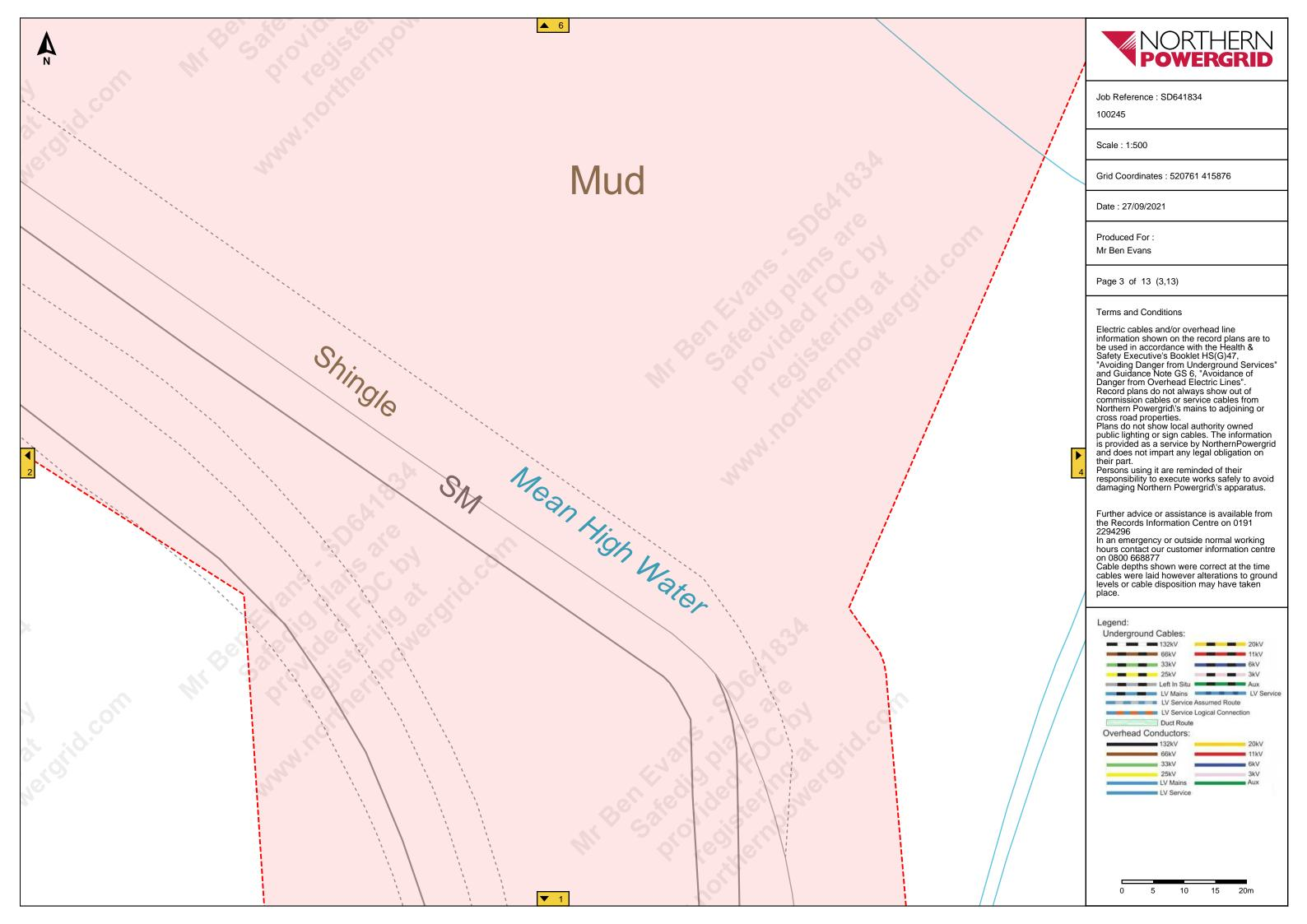
Safedig Team Northern Powergrid

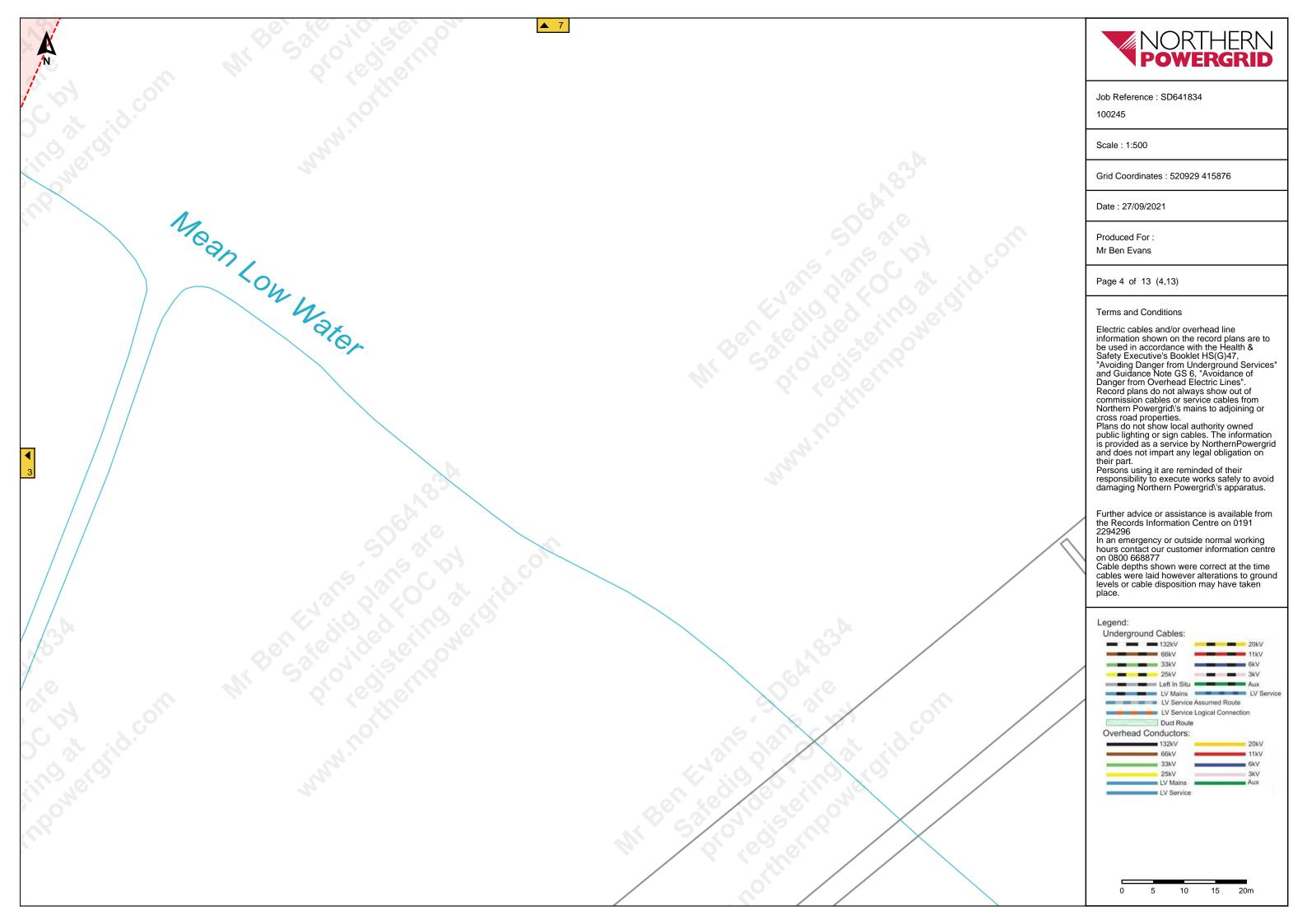
NORTHERNPOWERGRID is the trading name of Northern Powergrid(Northeast) limited(RegisteredNo:2906593) and Northern Powergrid(Yorkshire) pic(Registered No:4112320) Registered Office: lloydsCourt, 78 Grey Street, Newcastle upon Tyne NEI 6AF.Registered in England and Wales.

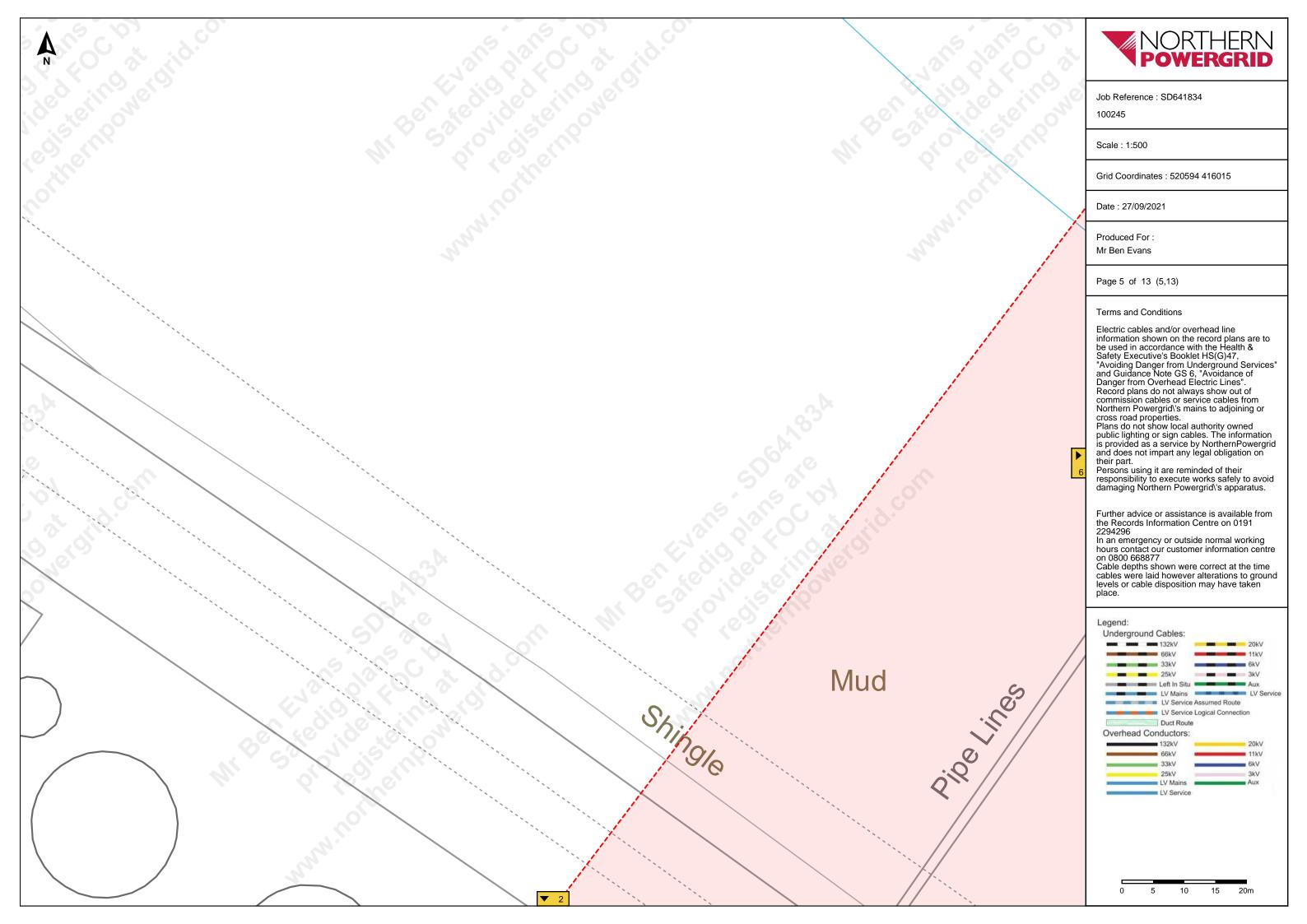


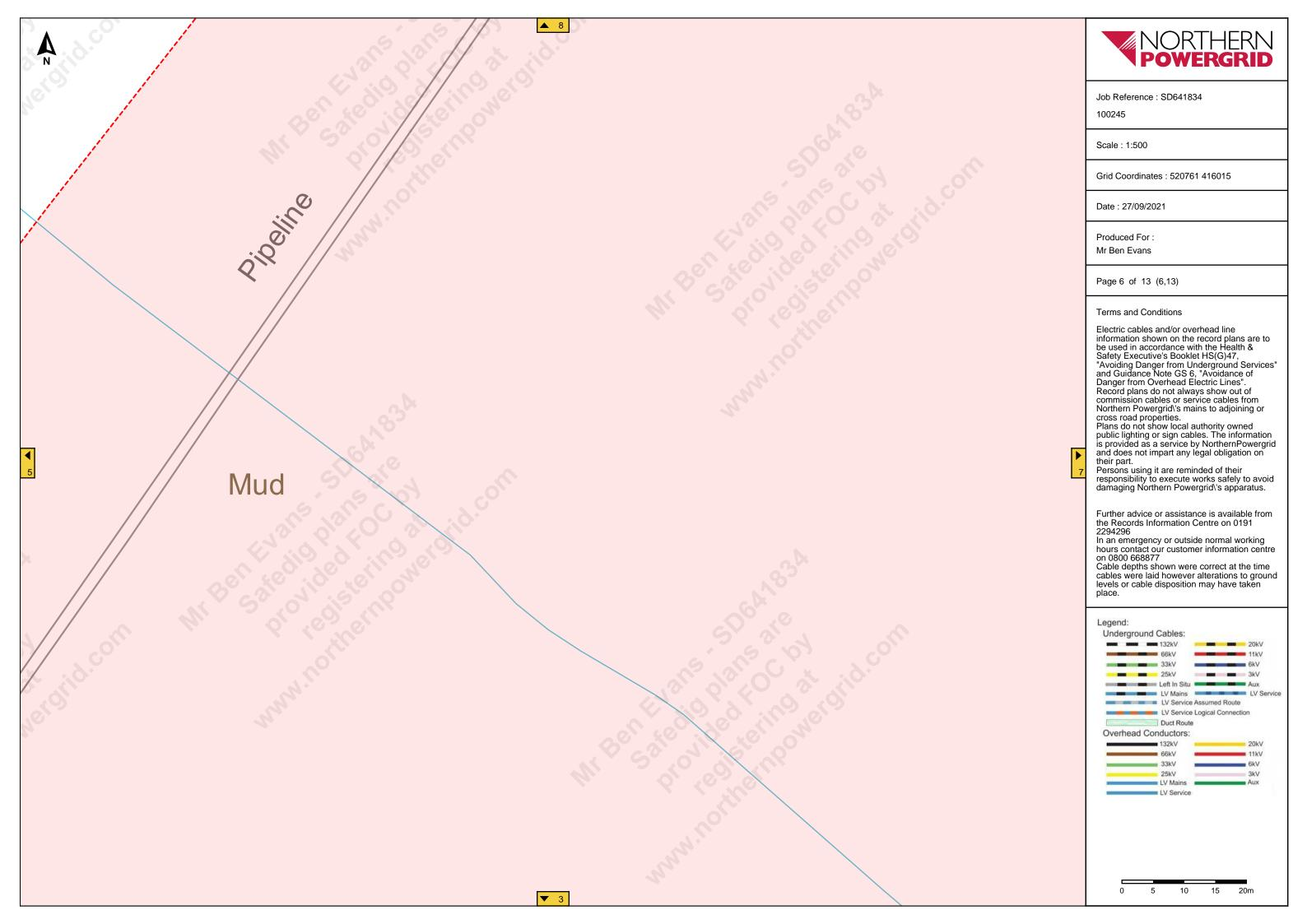


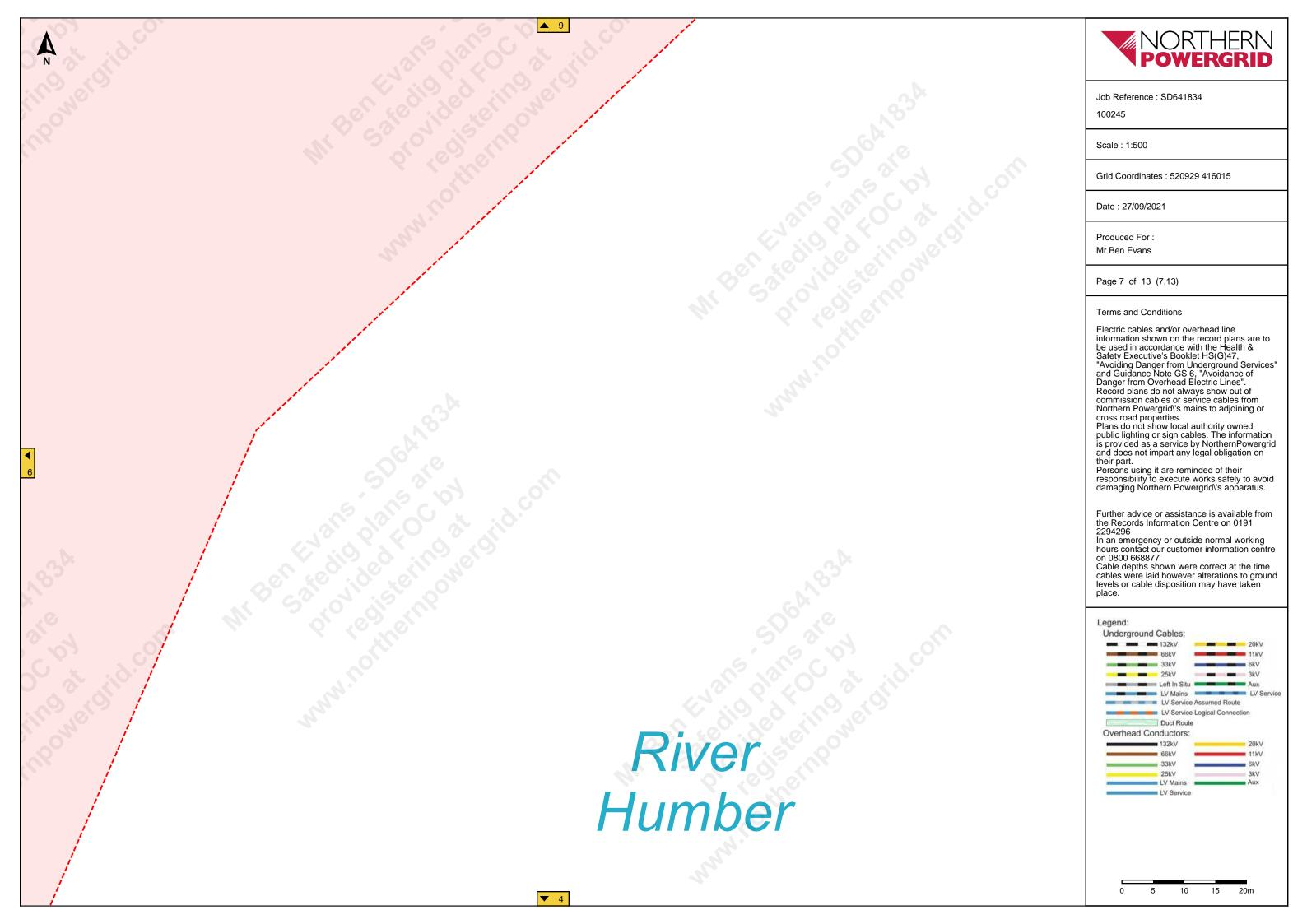


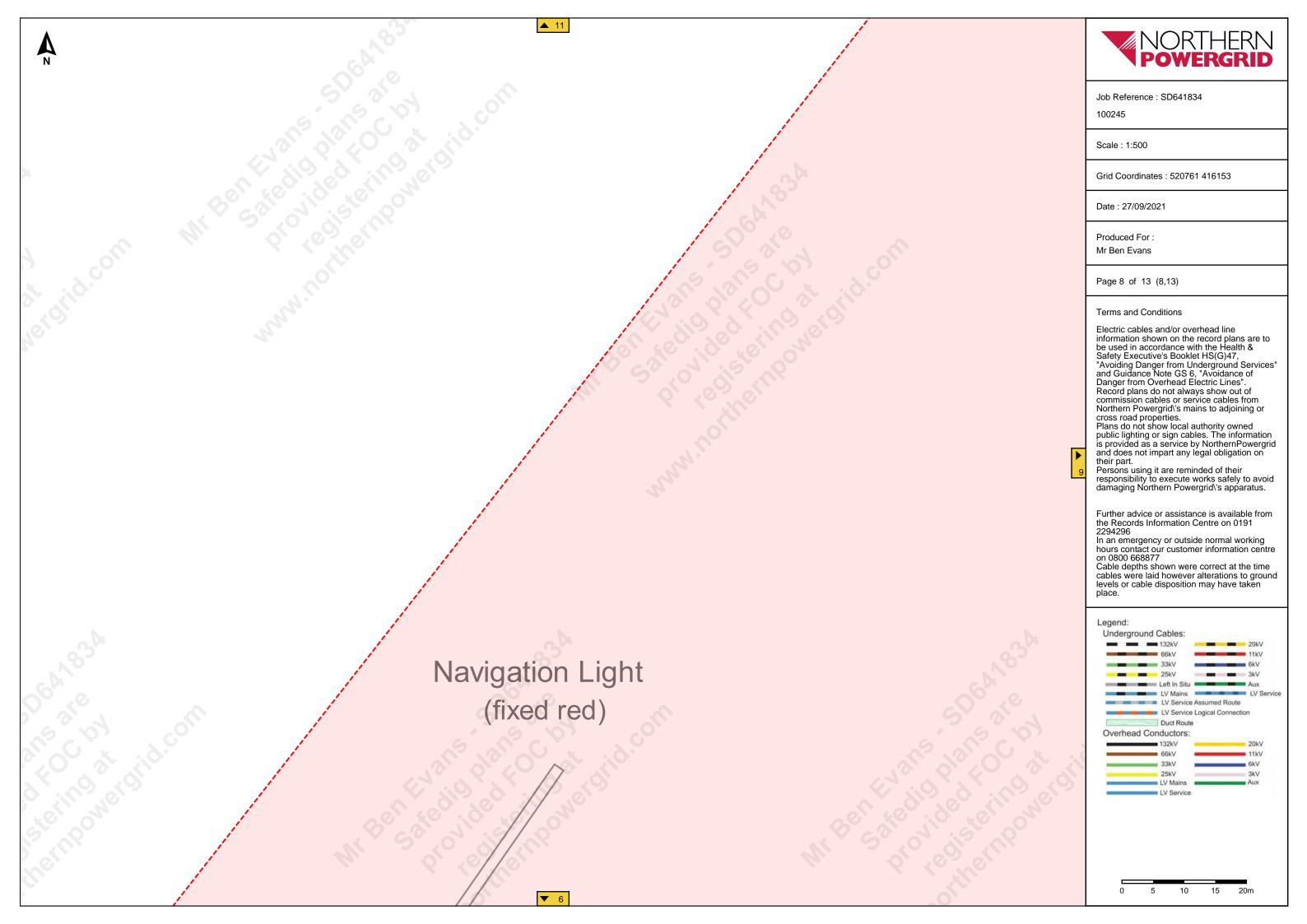




















▼ 8



Job Reference: SD641834

100245

Scale: 1:500

Grid Coordinates : 520761 416292

Date: 27/09/2021

Produced For: Mr Ben Evans

Page 11 of 13 (11,13)

Terms and Conditions

Electric cables and/or overhead line information shown on the record plans are to be used in accordance with the Health & Safety Executive's Booklet HS(G)47,
"Avoiding Danger from Underground Services"
and Guidance Note GS 6, "Avoidance of Danger from Overhead Electric Lines". Record plans do not always show out of commission cables or service cables from Northern Powergrid\'s mains to adjoining or

cross road properties.


Plans do not show local authority owned public lighting or sign cables. The information is provided as a service by NorthernPowergrid and does not impart any legal obligation on

Persons using it are reminded of their responsibility to execute works safely to avoid damaging Northern Powergrid\'s apparatus.

Further advice or assistance is available from

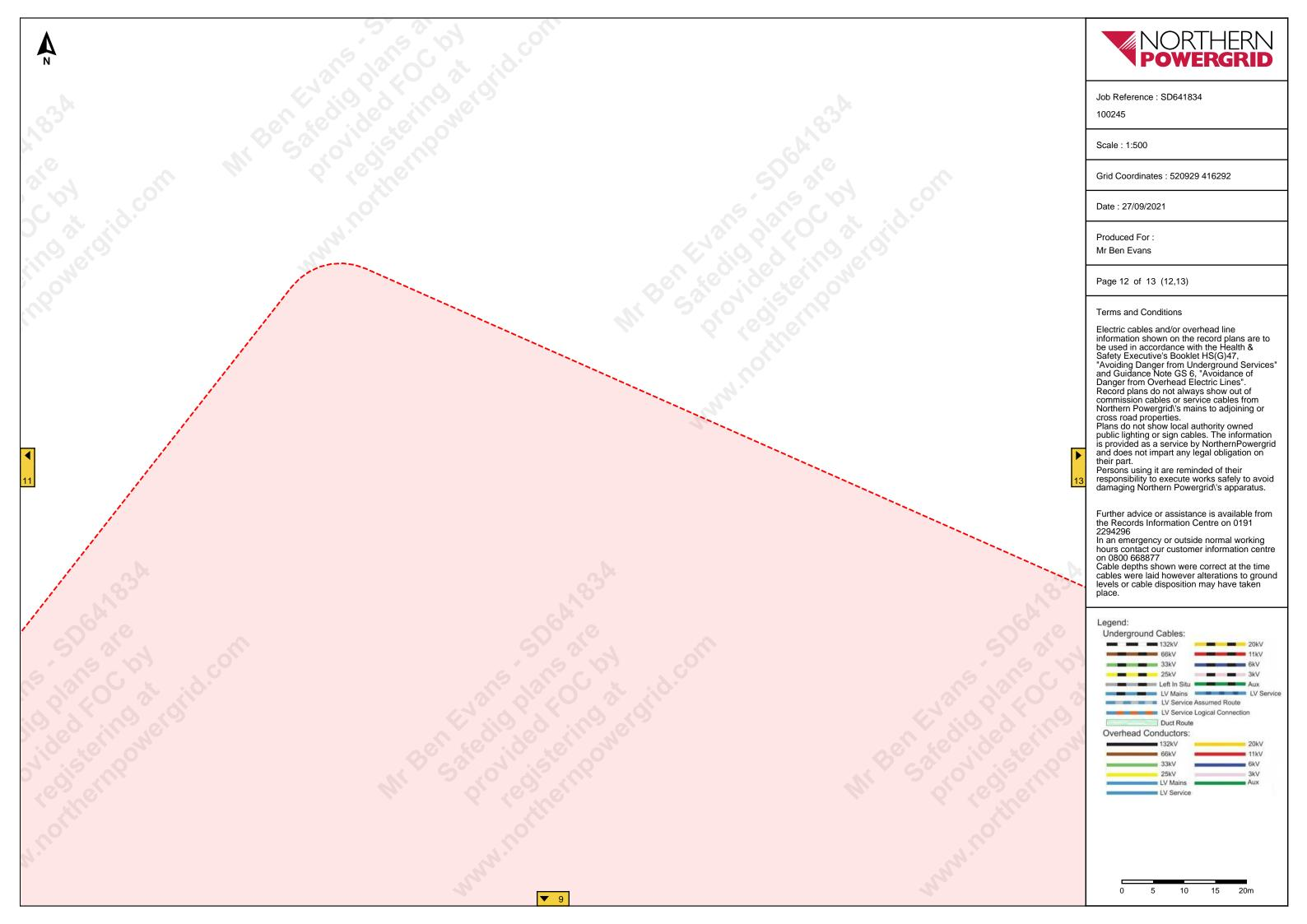
the Records Information Centre on 0191
2294296
In an emergency or outside normal working hours contact our customer information centre on 0800 668877

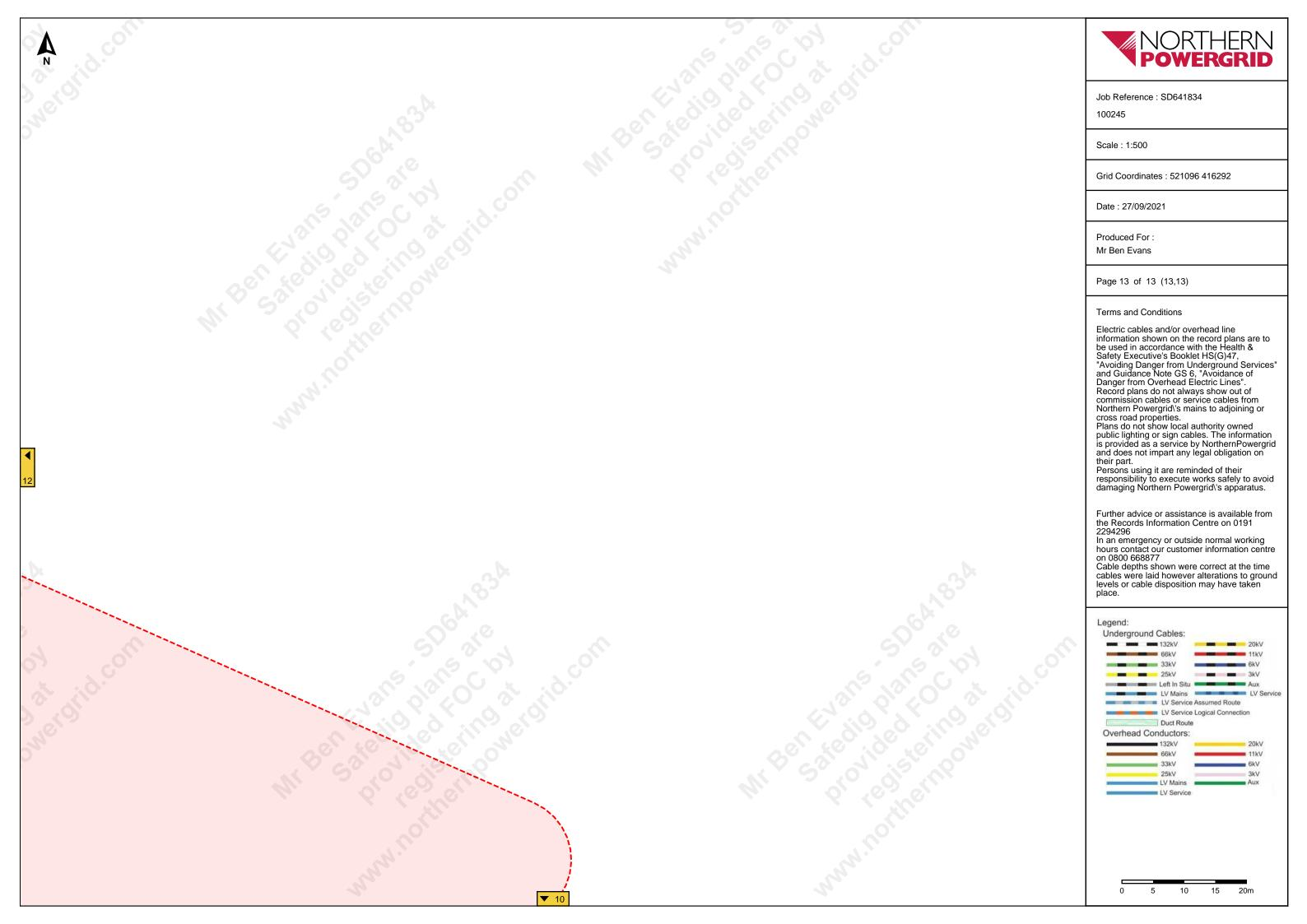
Cable depths shown were correct at the time cables were laid however alterations to ground levels or cable disposition may have taken place.

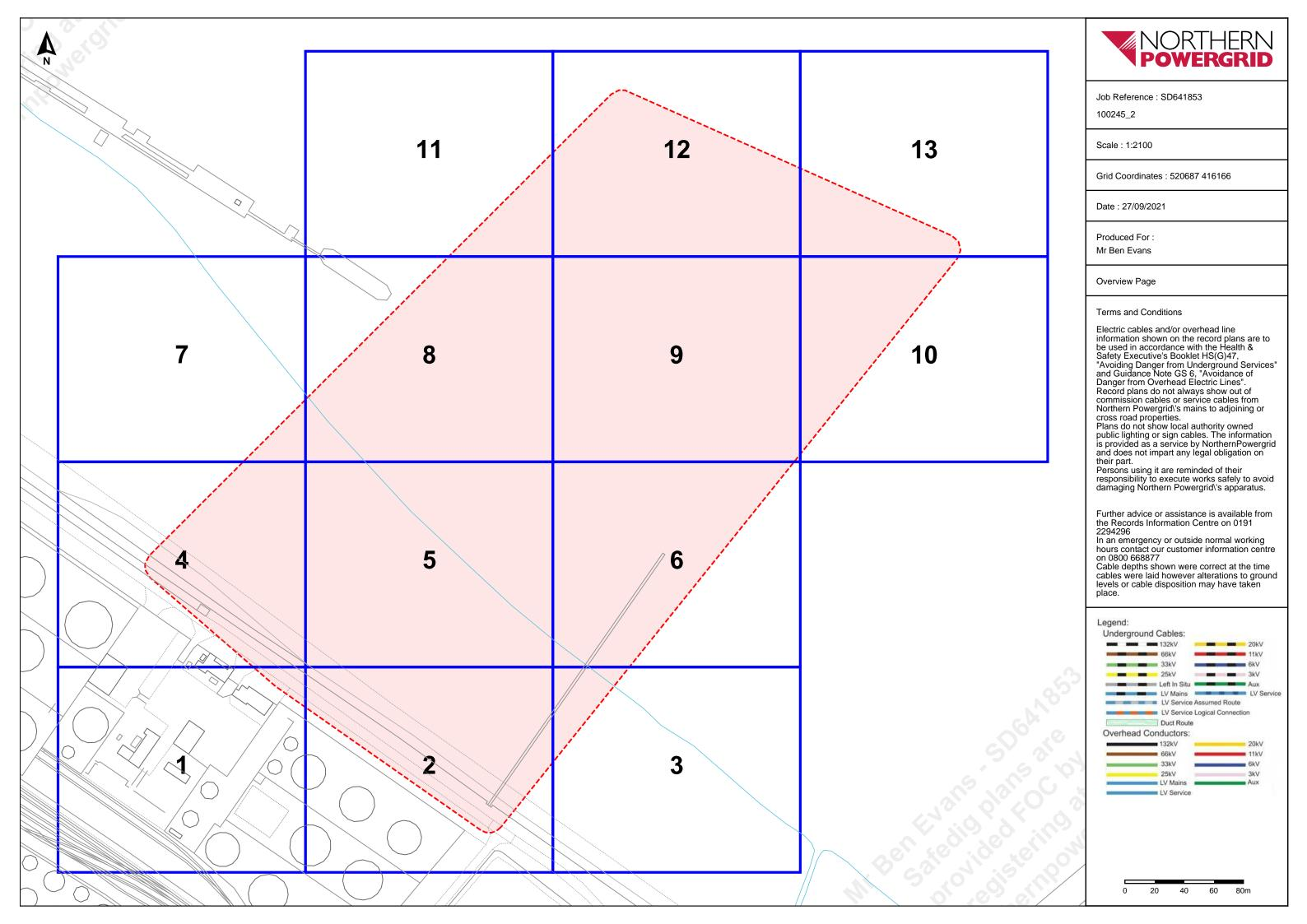


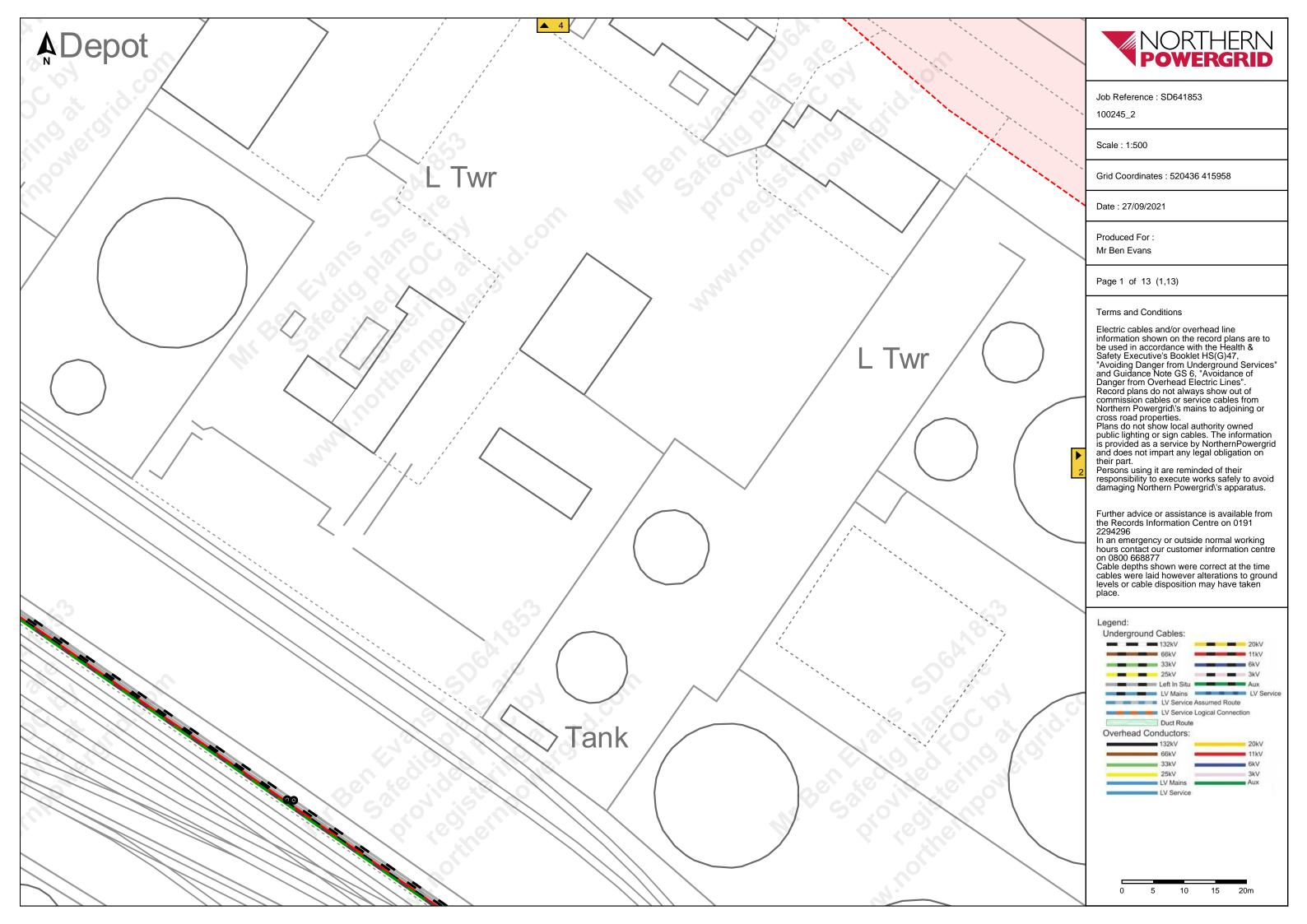
15

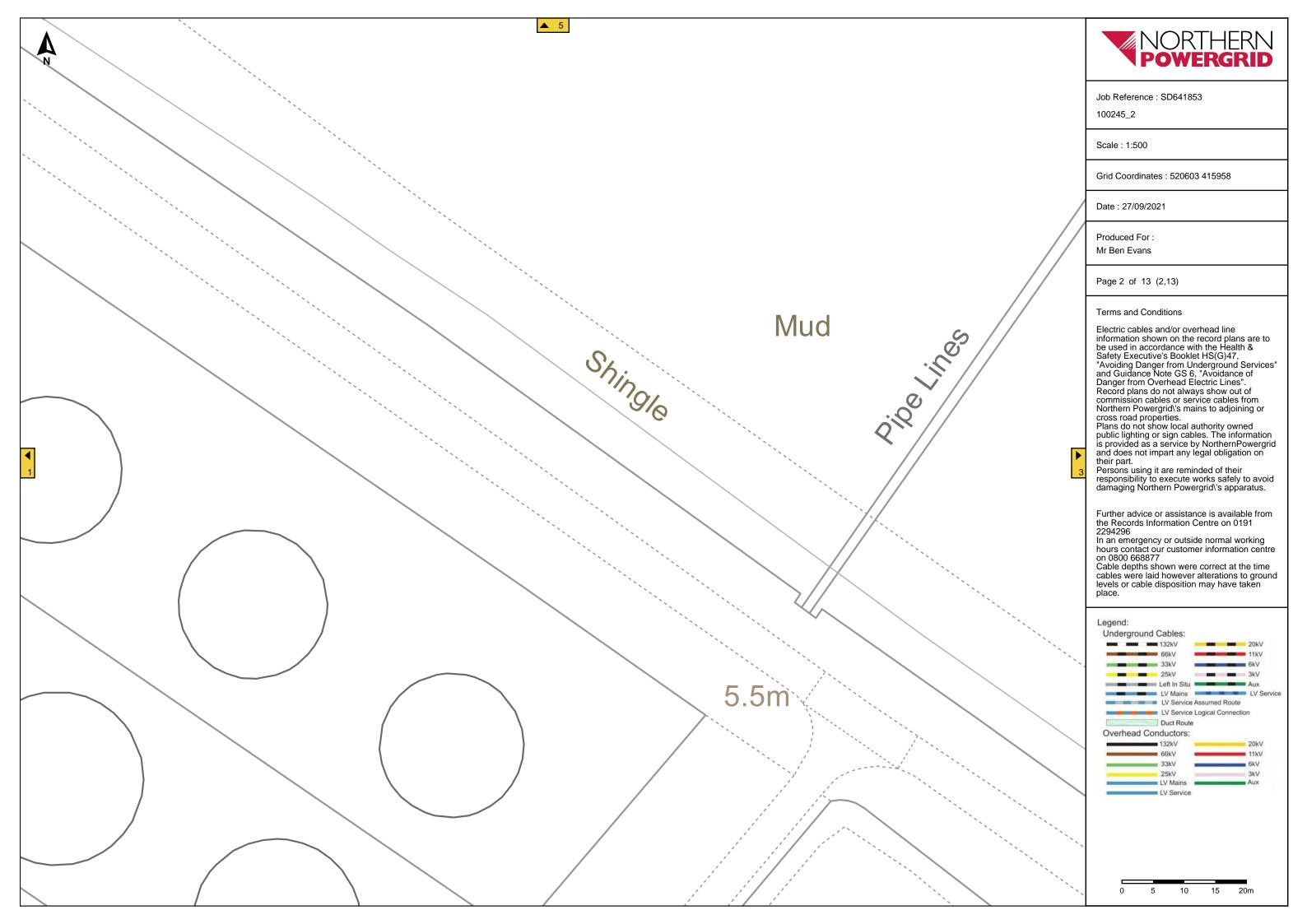
10

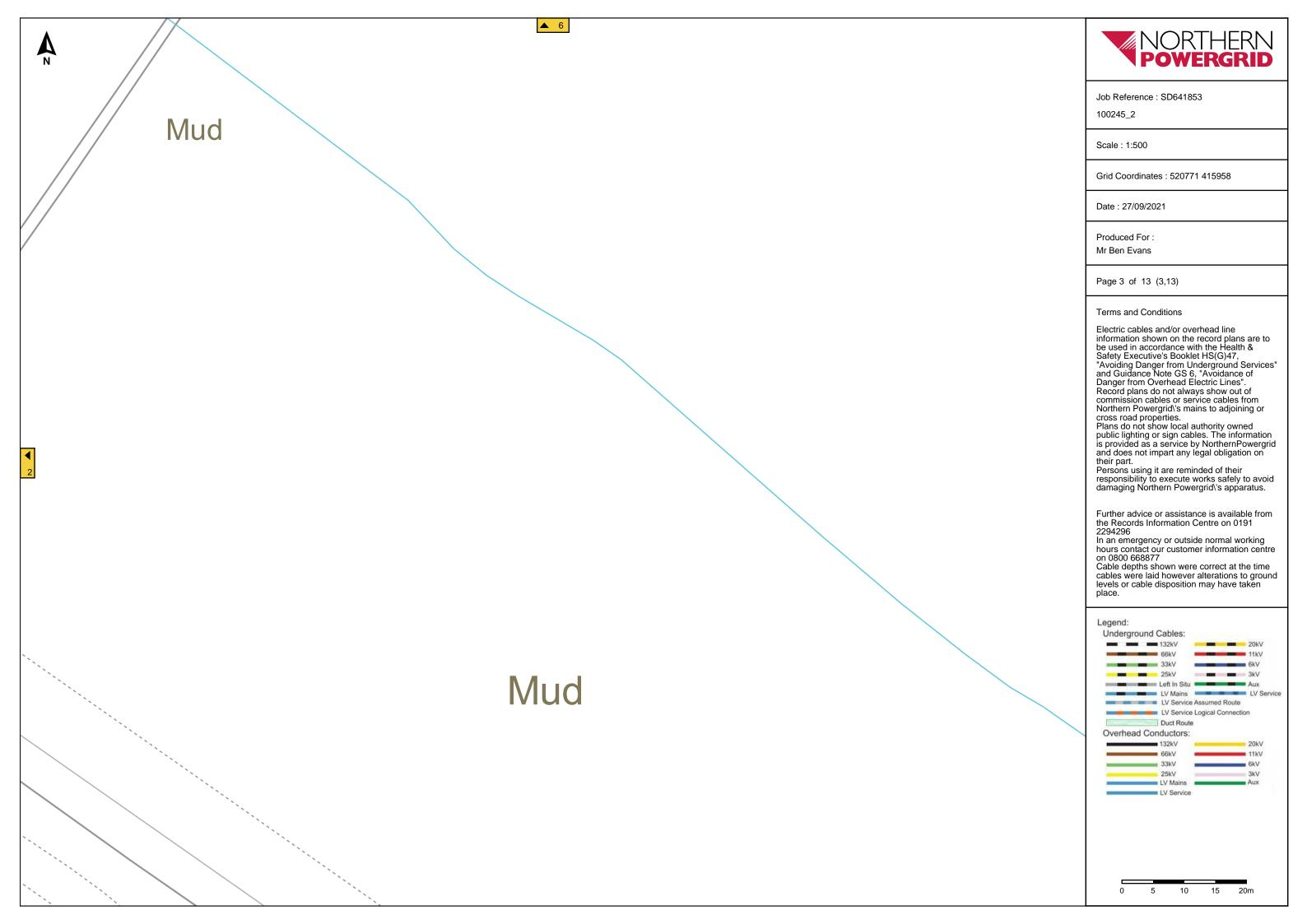


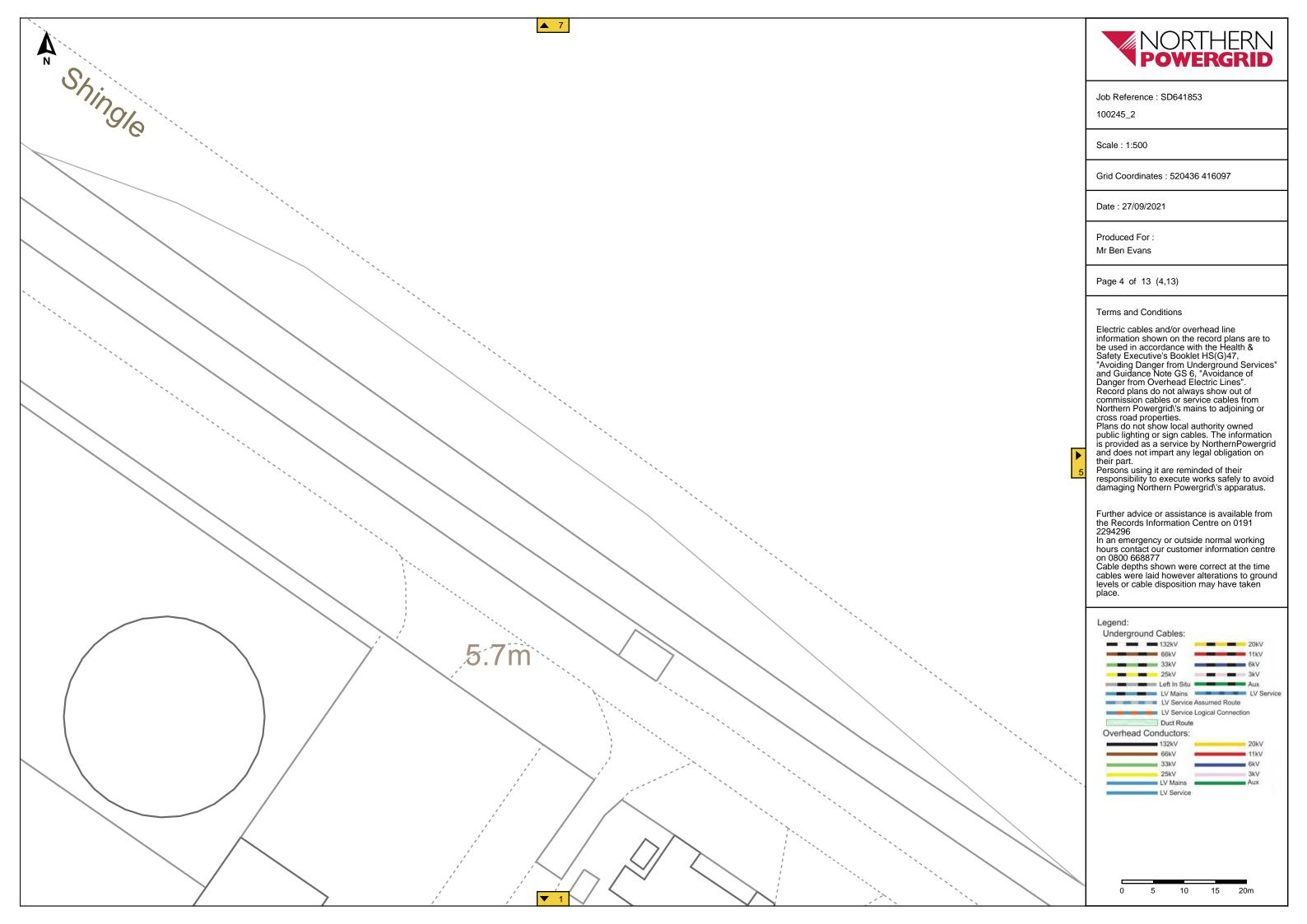


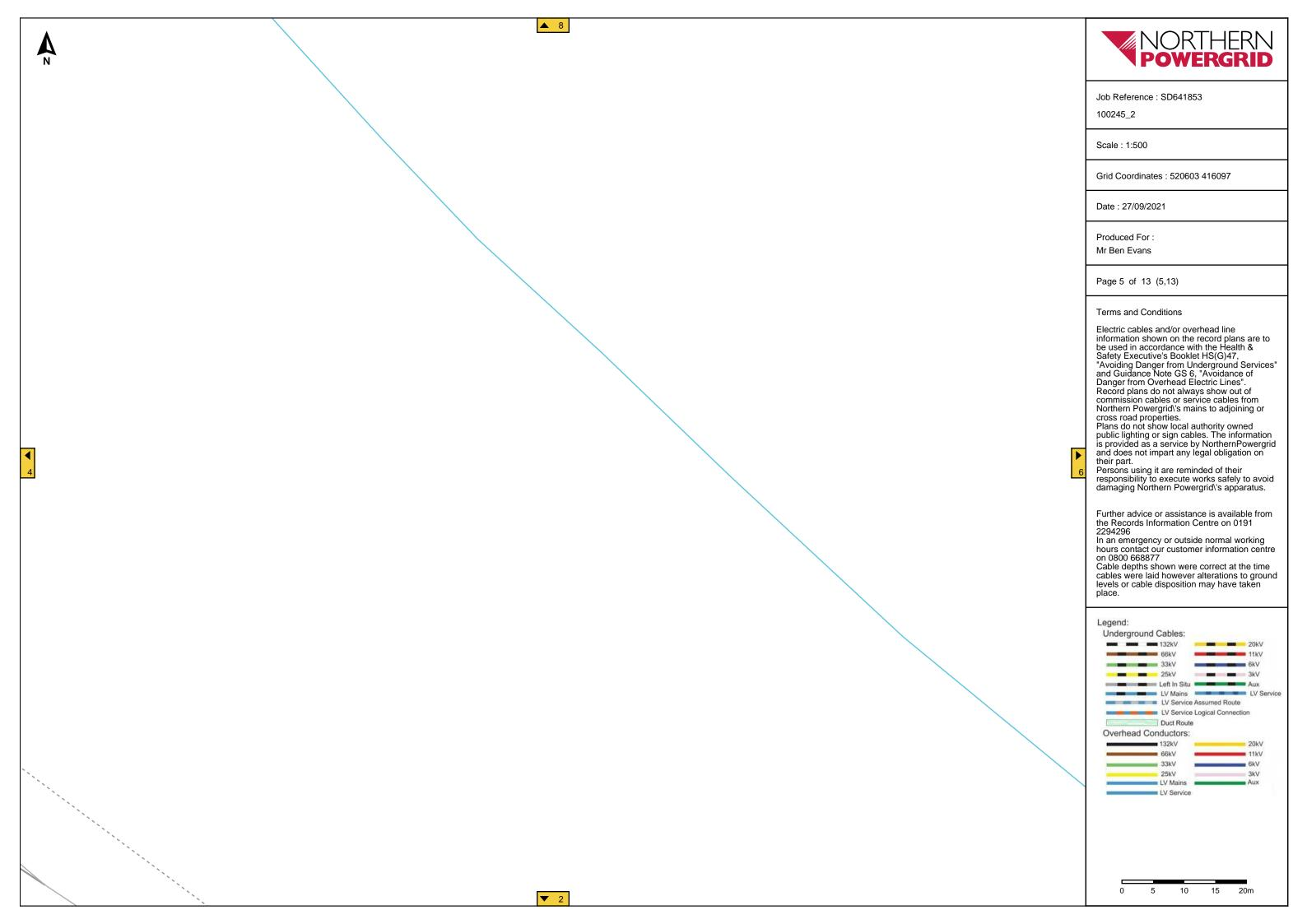


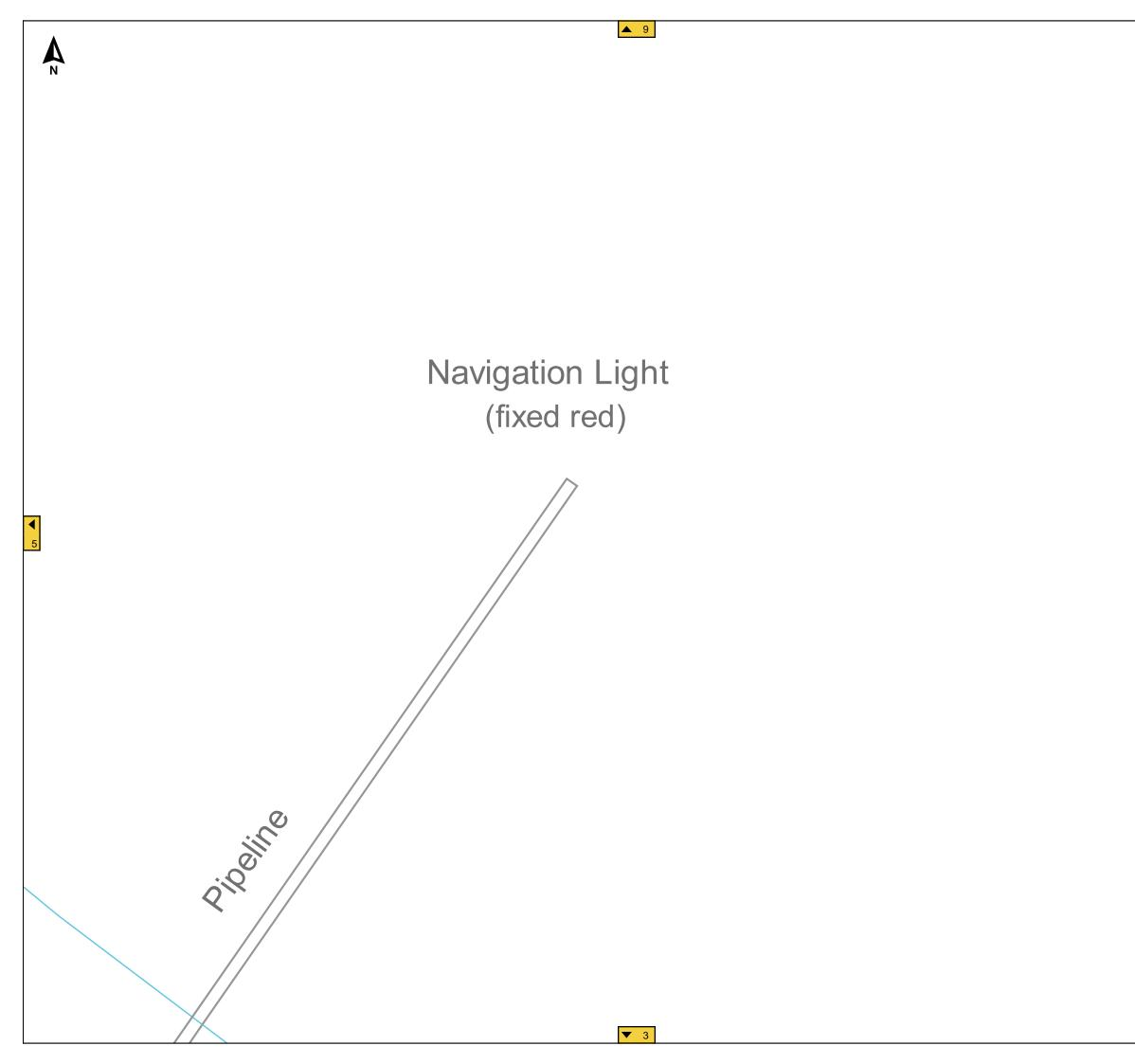














100245_2

Scale: 1:500

Grid Coordinates: 520771 416097

Date: 27/09/2021

Produced For : Mr Ben Evans

Page 6 of 13 (6,13)

Terms and Conditions

Electric cables and/or overhead line information shown on the record plans are to be used in accordance with the Health & Safety Executive's Booklet HS(G)47, "Avoiding Danger from Underground Services" and Guidance Note GS 6, "Avoidance of Danger from Overhead Electric Lines". Record plans do not always show out of commission cables or service cables from Northern Powergrid's mains to adjoining or grees and proportios.


cross road properties.
Plans do not show local authority owned public lighting or sign cables. The information is provided as a service by NorthernPowergrid and does not impart any legal obligation on their part.

Persons using it are reminded of their responsibility to execute works safely to avoid damaging Northern Powergrid\'s apparatus.

Further advice or assistance is available from the Records Information Centre on 0191 2294296

In an emergency or outside normal working hours contact our customer information centre on 0800 668877

Cable depths shown were correct at the time cables were laid however alterations to ground levels or cable disposition may have taken place.





Mean Low Male

Mud



Job Reference: SD641853

100245_2

Scale: 1:500

Grid Coordinates : 520436 416235

Date: 27/09/2021

Produced For : Mr Ben Evans

Page 7 of 13 (7,13)

Terms and Conditions

Electric cables and/or overhead line information shown on the record plans are to be used in accordance with the Health & Safety Executive's Booklet HS(G)47, "Avoiding Danger from Underground Services" and Guidance Note GS 6, "Avoidance of Danger from Overhead Electric Lines". Record plans do not always show out of commission cables or service cables from Northern Powergrid\'s mains to adjoining or cross road properties.

Plans do not show local authority owned


public lighting or sign cables. The information is provided as a service by NorthernPowergrid and does not impart any legal obligation on their part.

Persons using it are reminded of their responsibility to execute works safely to avoid damaging Northern Powergrid\'s apparatus.

Further advice or assistance is available from the Records Information Centre on 0191 2294296

In an emergency or outside normal working hours contact our customer information centre on 0800 668877


Cable depths shown were correct at the time cables were laid however alterations to ground levels or cable disposition may have taken place.



10

15

▼ 4





100245_2

Scale: 1:500

Grid Coordinates: 520771 416235

Date: 27/09/2021

Produced For : Mr Ben Evans

Page 9 of 13 (9,13)

Terms and Conditions

Electric cables and/or overhead line information shown on the record plans are to be used in accordance with the Health & Safety Executive's Booklet HS(G)47, "Avoiding Danger from Underground Services" and Guidance Note GS 6, "Avoidance of Danger from Overhead Electric Lines". Record plans do not always show out of commission cables or service cables from Northern Powergrid\'s mains to adjoining or cross road properties.

Plans do not show local authority owned

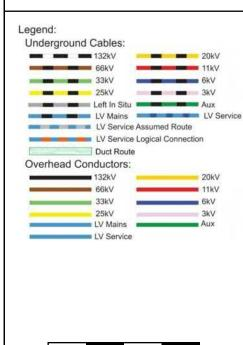
Plans do not show local authority owned public lighting or sign cables. The information is provided as a service by NorthernPowergrid and does not impart any legal obligation on their part.

Persons using it are reminded of their responsibility to execute works safely to avoid damaging Northern Powergrid\'s apparatus.

Further advice or assistance is available from the Records Information Centre on 0191 2294296

In an emergency or outside normal working hours contact our customer information centre on 0800 668877

Cable depths shown were correct at the time cables were laid however alterations to ground levels or cable disposition may have taken place.



15

10

◀ 8 **1**2



100245_2

Scale: 1:500

Grid Coordinates : 520938 416235

Date: 27/09/2021

Produced For : Mr Ben Evans

Page 10 of 13 (10,13)

Terms and Conditions

Electric cables and/or overhead line information shown on the record plans are to be used in accordance with the Health & Safety Executive's Booklet HS(G)47, "Avoiding Danger from Underground Services" and Guidance Note GS 6, "Avoidance of Danger from Overhead Electric Lines". Record plans do not always show out of commission cables or service cables from Northern Powergrid\'s mains to adjoining or cross road properties.


cross road properties.
Plans do not show local authority owned public lighting or sign cables. The information is provided as a service by NorthernPowergrid and does not impart any legal obligation on their part.

Persons using it are reminded of their responsibility to execute works safely to avoid damaging Northern Powergrid\'s apparatus.

Further advice or assistance is available from the Records Information Centre on 0191 2294296

In an emergency or outside normal working hours contact our customer information centre on 0800 668877

Cable depths shown were correct at the time cables were laid however alterations to ground levels or cable disposition may have taken place.







100245_2

Scale: 1:500

Grid Coordinates: 520603 416374

Date: 27/09/2021

Produced For : Mr Ben Evans

Page 11 of 13 (11,13)

Terms and Conditions

Electric cables and/or overhead line information shown on the record plans are to be used in accordance with the Health & Safety Executive's Booklet HS(G)47, "Avoiding Danger from Underground Services" and Guidance Note GS 6, "Avoidance of Danger from Overhead Electric Lines". Record plans do not always show out of commission cables or service cables from Northern Powergrid\'s mains to adjoining or cross road properties.

Plans do not show local authority owned

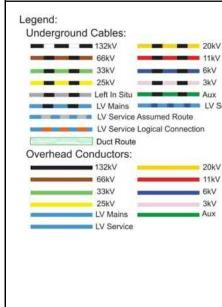
Plans do not show local authority owned public lighting or sign cables. The information is provided as a service by NorthernPowergrid and does not impart any legal obligation on their part.

Persons using it are reminded of their responsibility to execute works safely to avoid damaging Northern Powergrid\'s apparatus.

Further advice or assistance is available from the Records Information Centre on 0191 2294296

In an emergency or outside normal working hours contact our customer information centre on 0800 668877

Cable depths shown were correct at the time cables were laid however alterations to ground levels or cable disposition may have taken



10

Navigation Light (fixed red)







100245_2

Scale: 1:500

Grid Coordinates: 520771 416374

Date: 27/09/2021

Produced For : Mr Ben Evans

Page 12 of 13 (12,13)

Terms and Conditions

Electric cables and/or overhead line information shown on the record plans are to be used in accordance with the Health & Safety Executive's Booklet HS(G)47, "Avoiding Danger from Underground Services" and Guidance Note GS 6, "Avoidance of Danger from Overhead Electric Lines". Record plans do not always show out of commission cables or service cables from Northern Powergrid\'s mains to adjoining or cross road properties.

Plans do not show local authority owned


public lighting or sign cables. The information is provided as a service by NorthernPowergrid and does not impart any legal obligation on their part.

Persons using it are reminded of their responsibility to execute works safely to avoid damaging Northern Powergrid\'s apparatus.

Further advice or assistance is available from the Records Information Centre on 0191 2294296

In an emergency or outside normal working hours contact our customer information centre on 0800 668877

Cable depths shown were correct at the time cables were laid however alterations to ground levels or cable disposition may have taken place.



11







100245_2

Scale: 1:500

Grid Coordinates: 520938 416374

Date: 27/09/2021

Produced For : Mr Ben Evans

Page 13 of 13 (13,13)

Terms and Conditions

Electric cables and/or overhead line information shown on the record plans are to be used in accordance with the Health & Safety Executive's Booklet HS(G)47, "Avoiding Danger from Underground Services" and Guidance Note GS 6, "Avoidance of Danger from Overhead Electric Lines". Record plans do not always show out of commission cables or service cables from Northern Powergrid\'s mains to adjoining or cross road properties.


Plans do not show local authority owned public lighting or sign cables. The information is provided as a service by NorthernPowergrid and does not impart any legal obligation on their part.

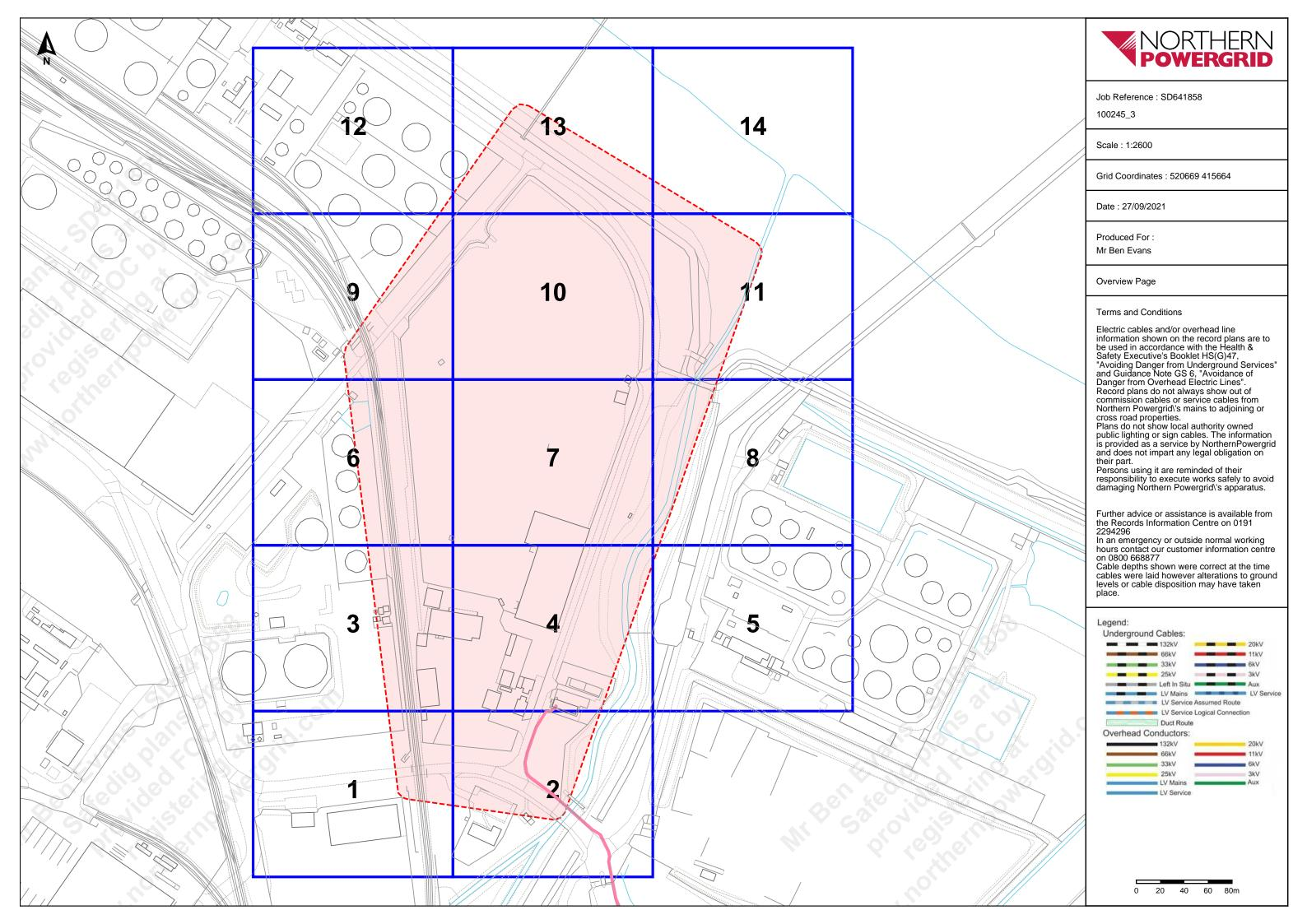
Persons using it are reminded of their responsibility to execute works safely to avoid damaging Northern Powergrid\'s apparatus.

Further advice or assistance is available from the Records Information Centre on 0191

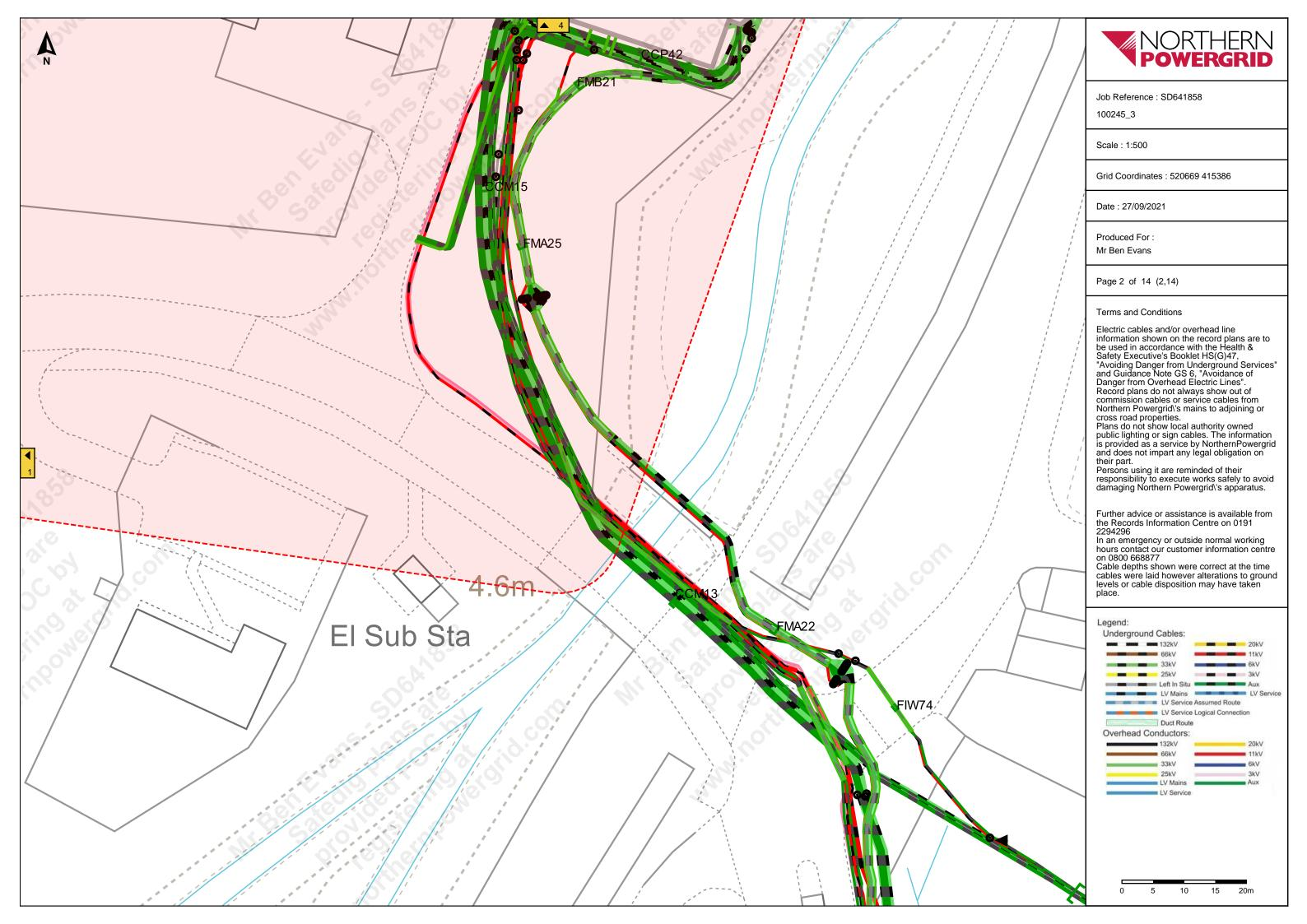
In an emergency or outside normal working hours contact our customer information centre on 0800 668877

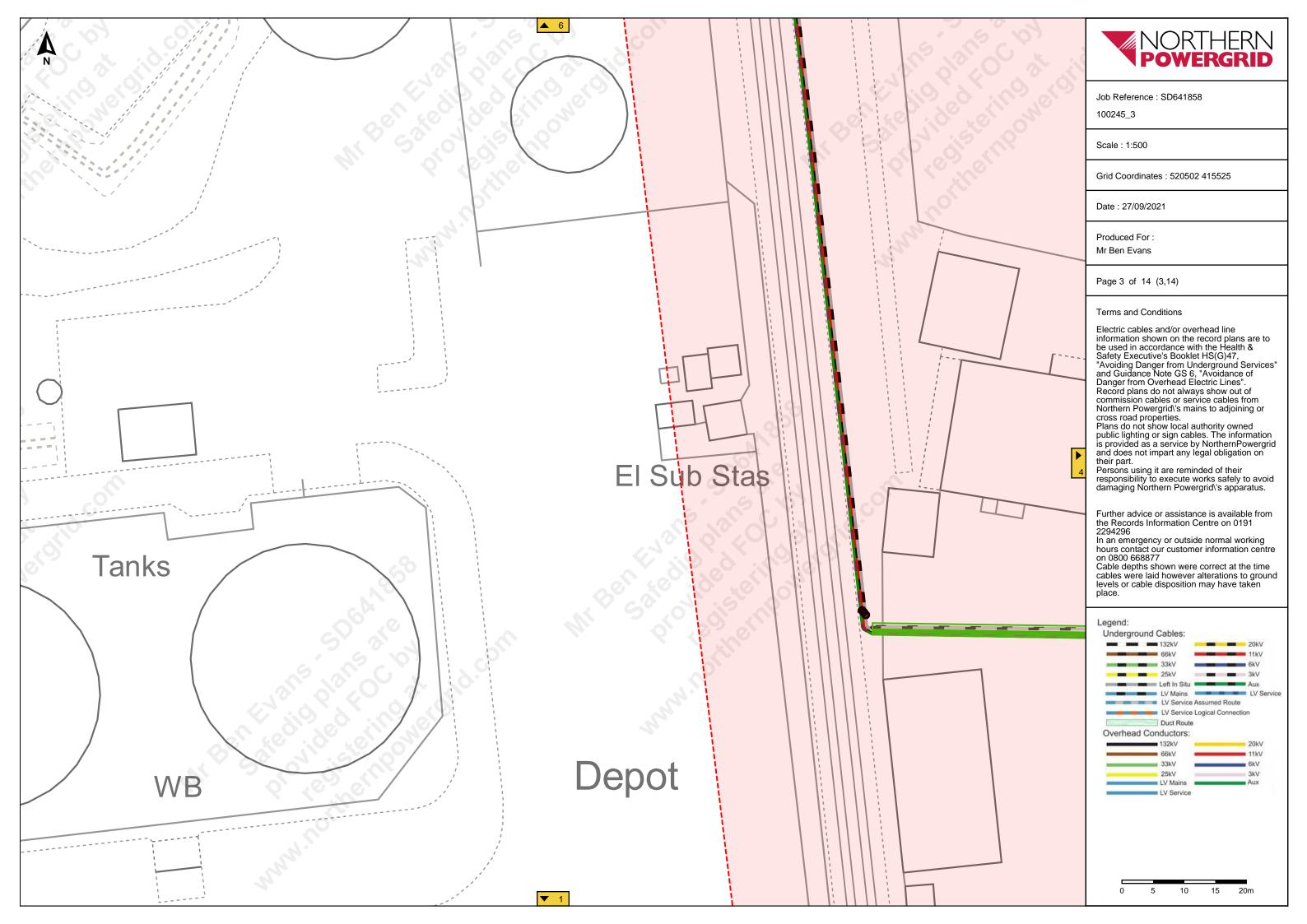
Cable depths shown were correct at the time cables were laid however alterations to ground levels or cable disposition may have taken place.

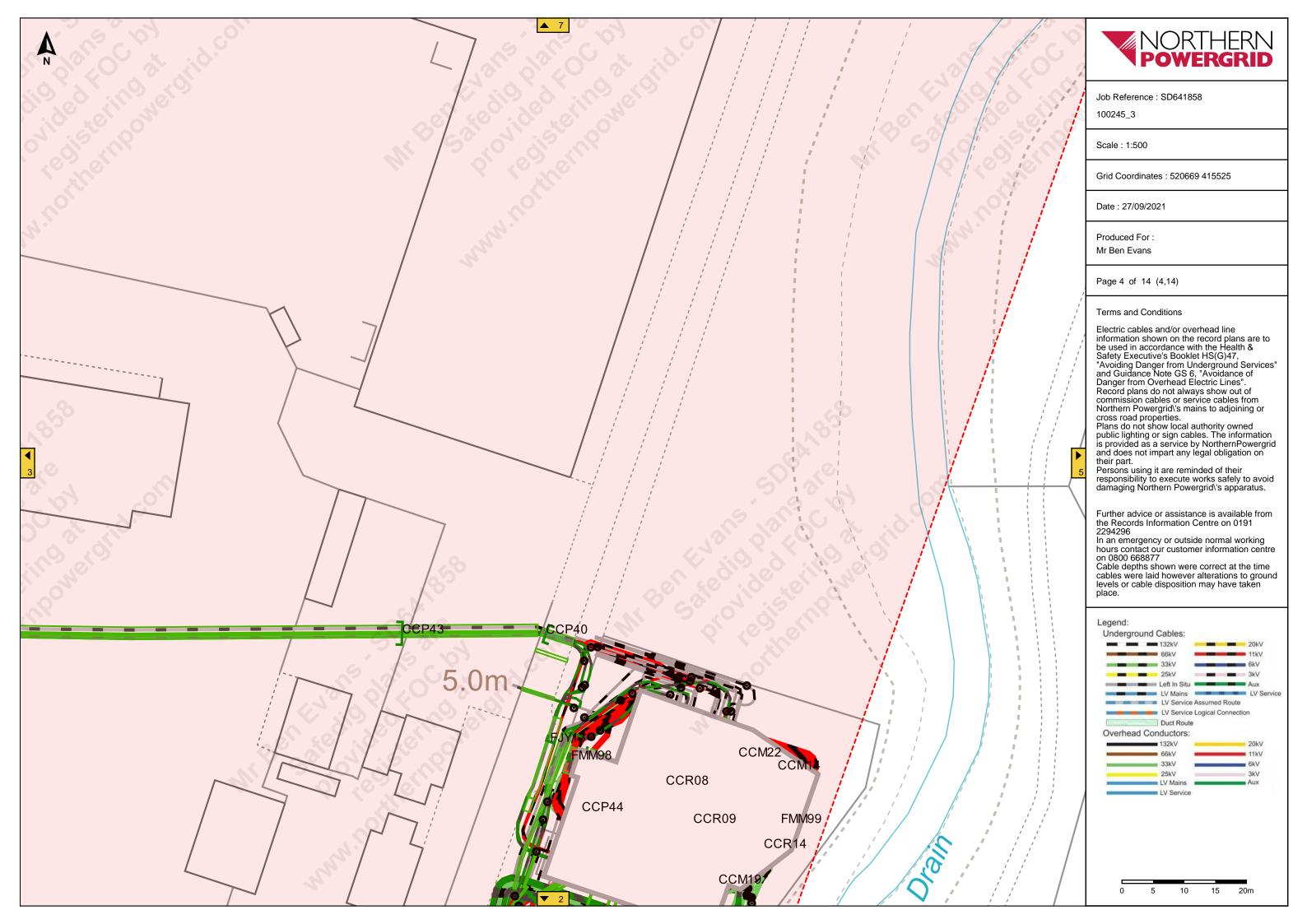


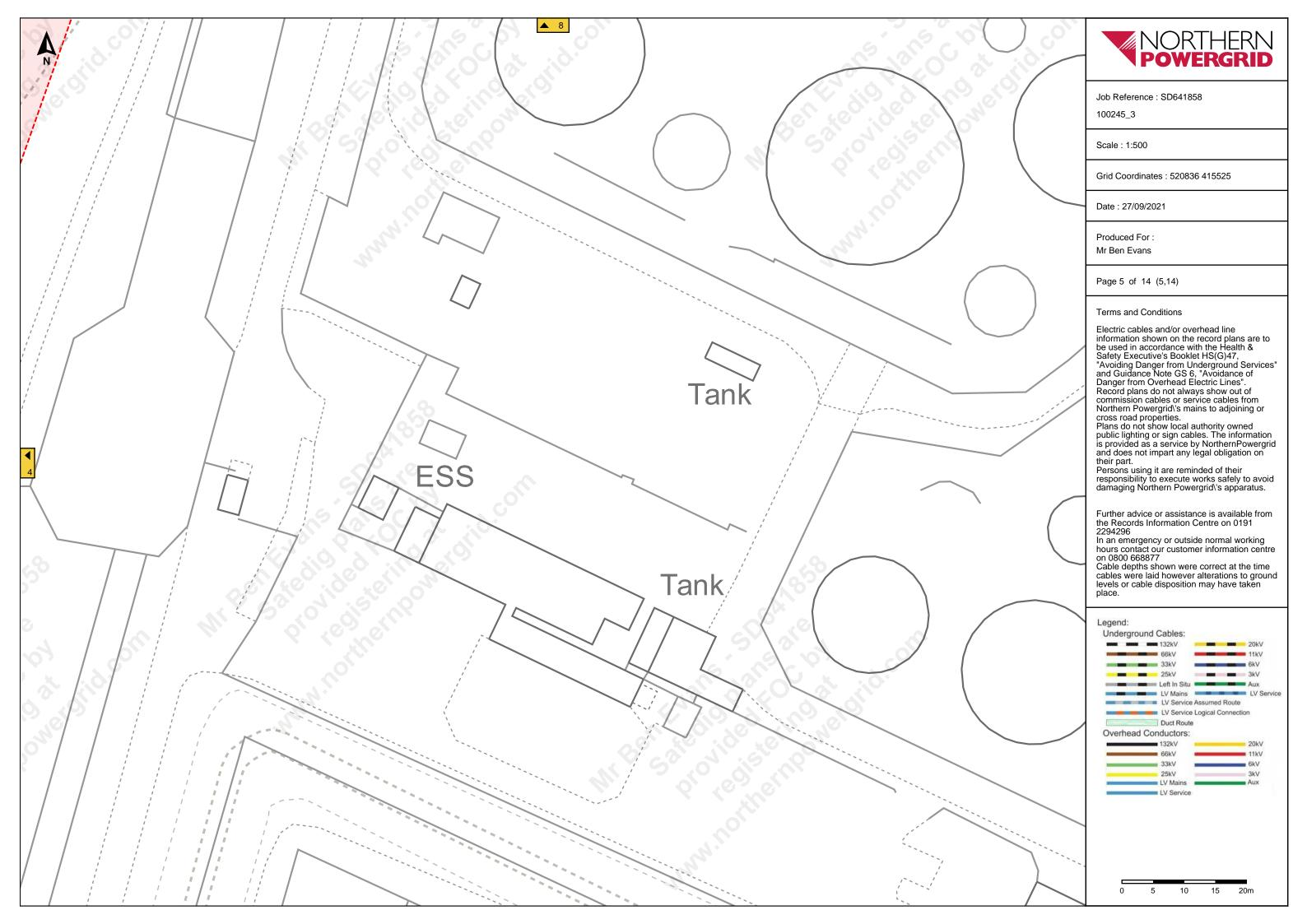


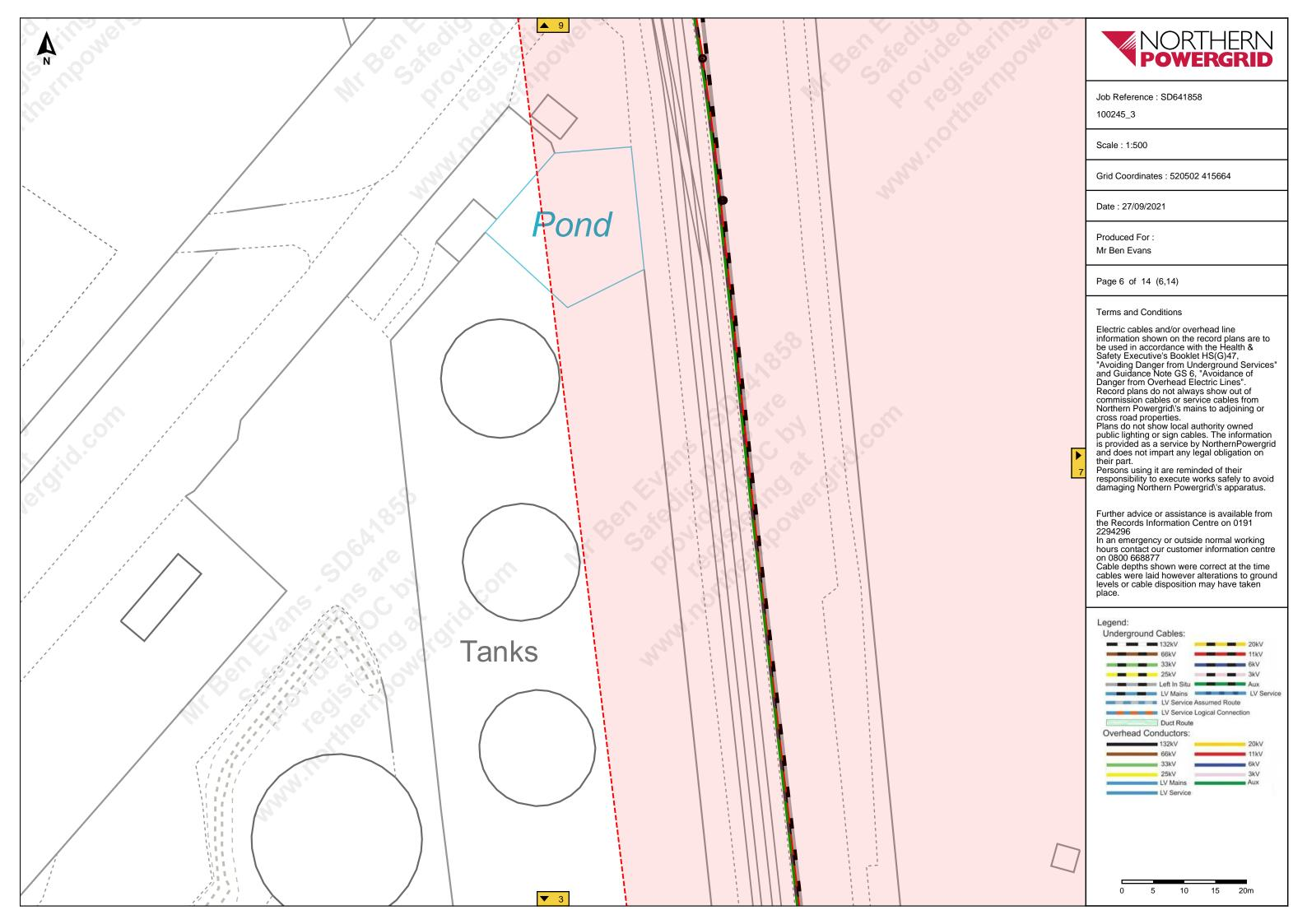


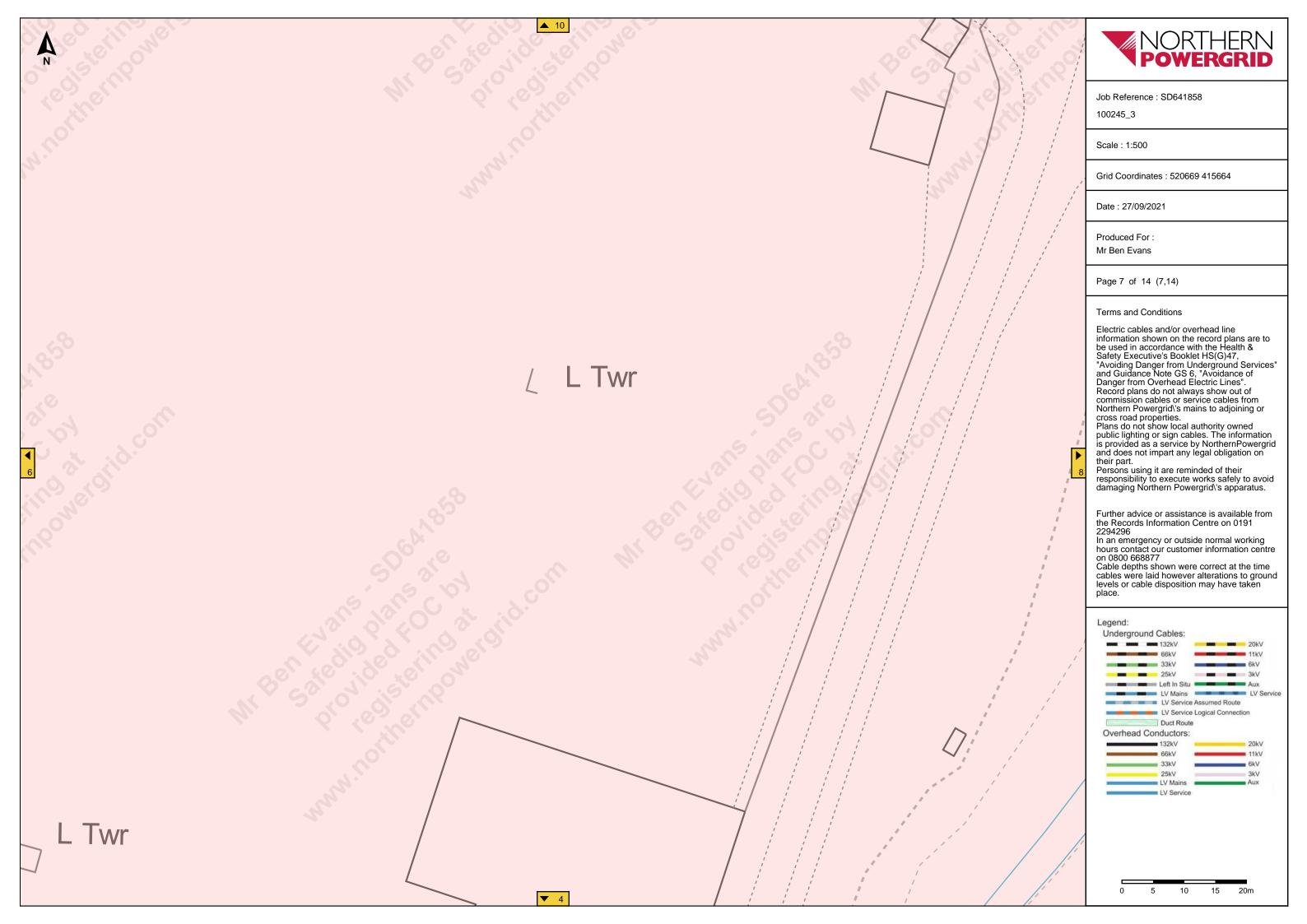


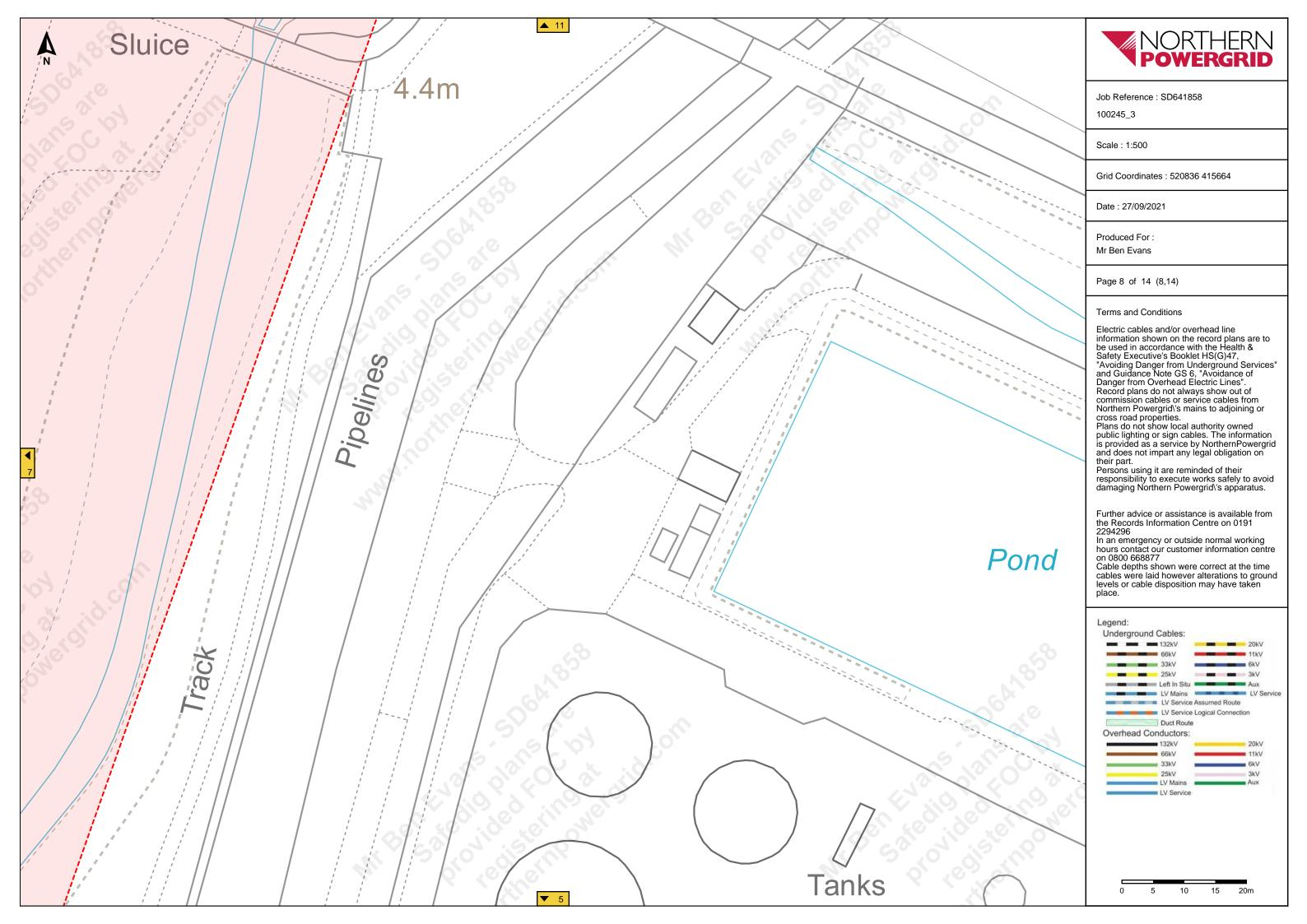


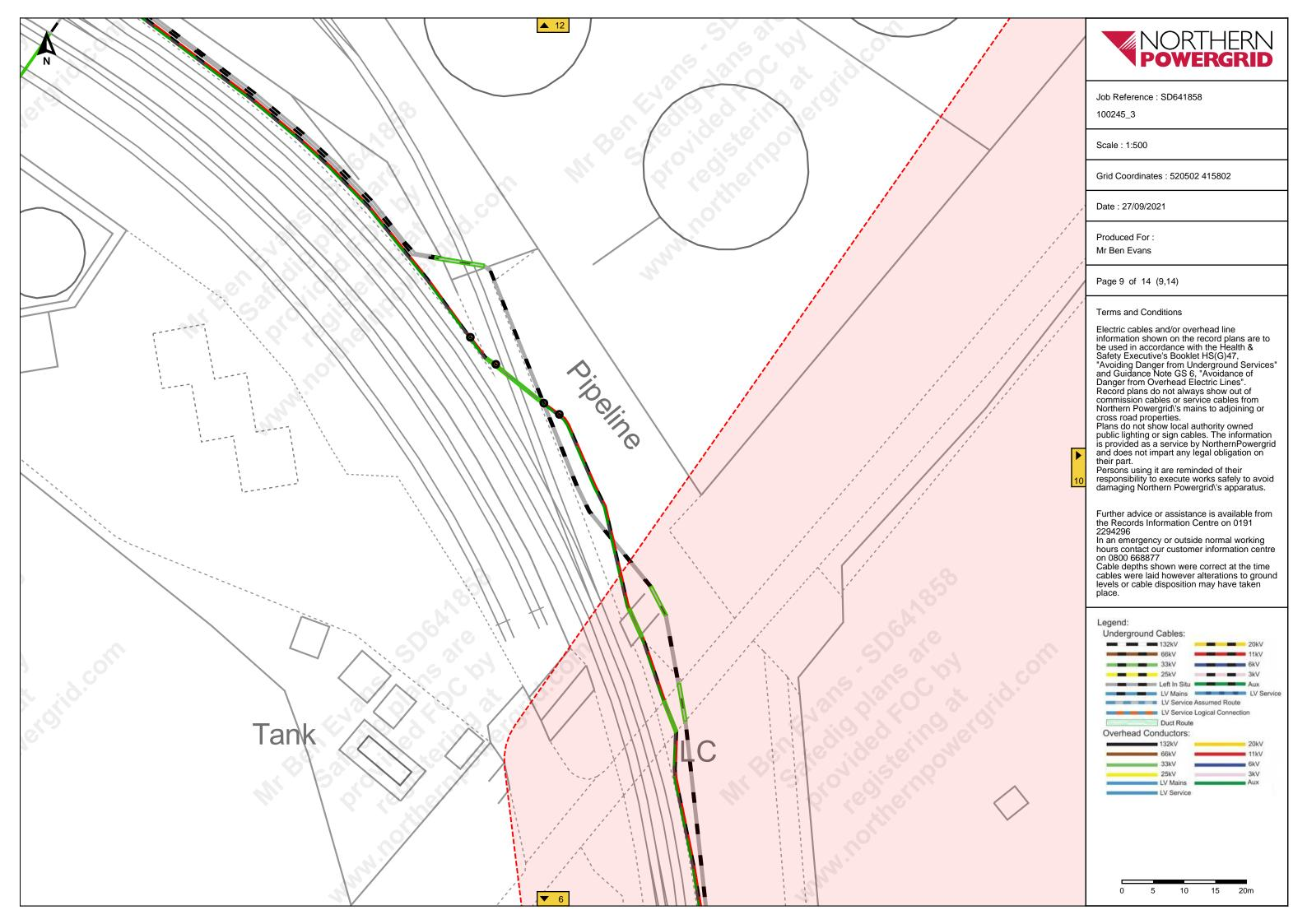


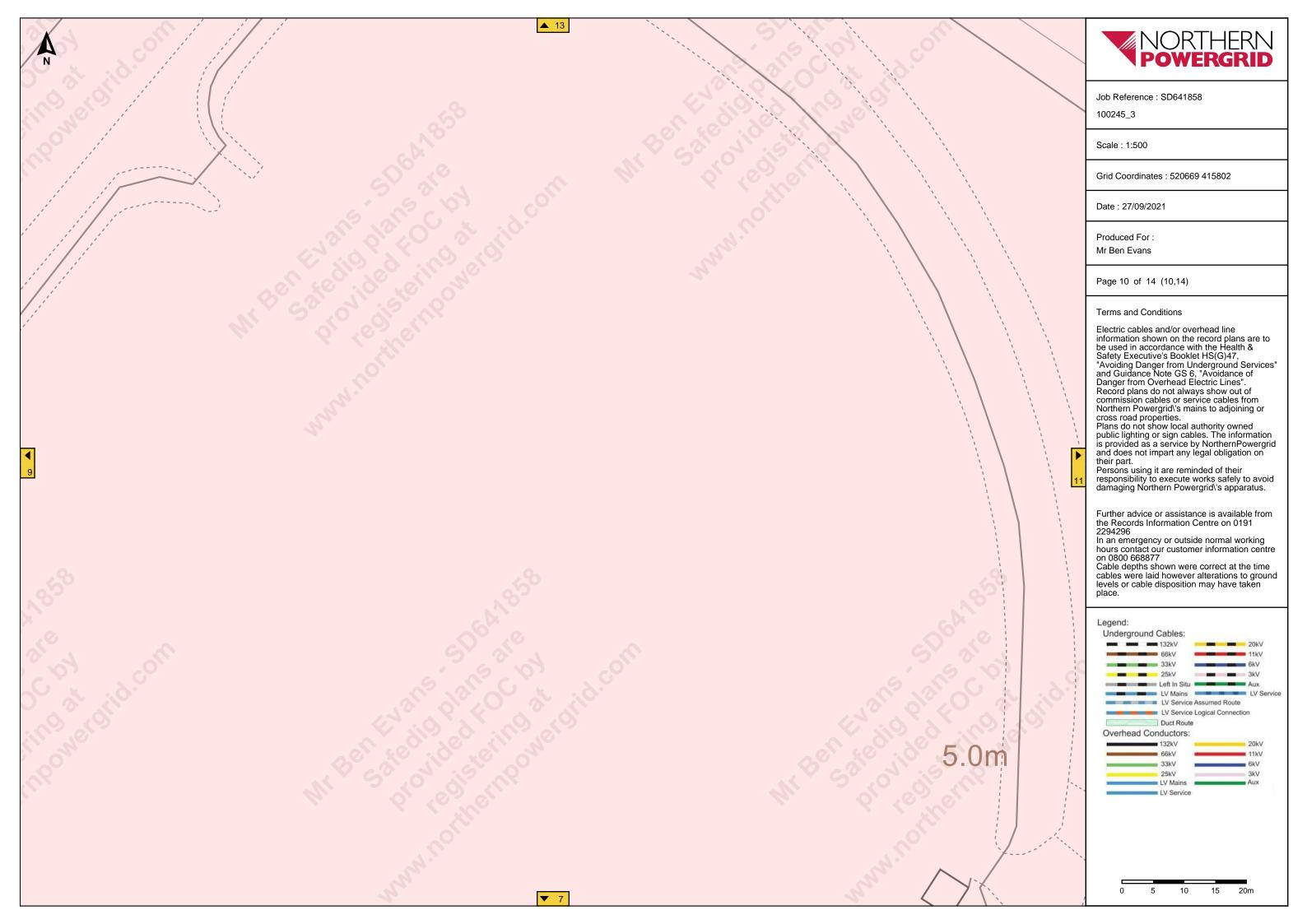


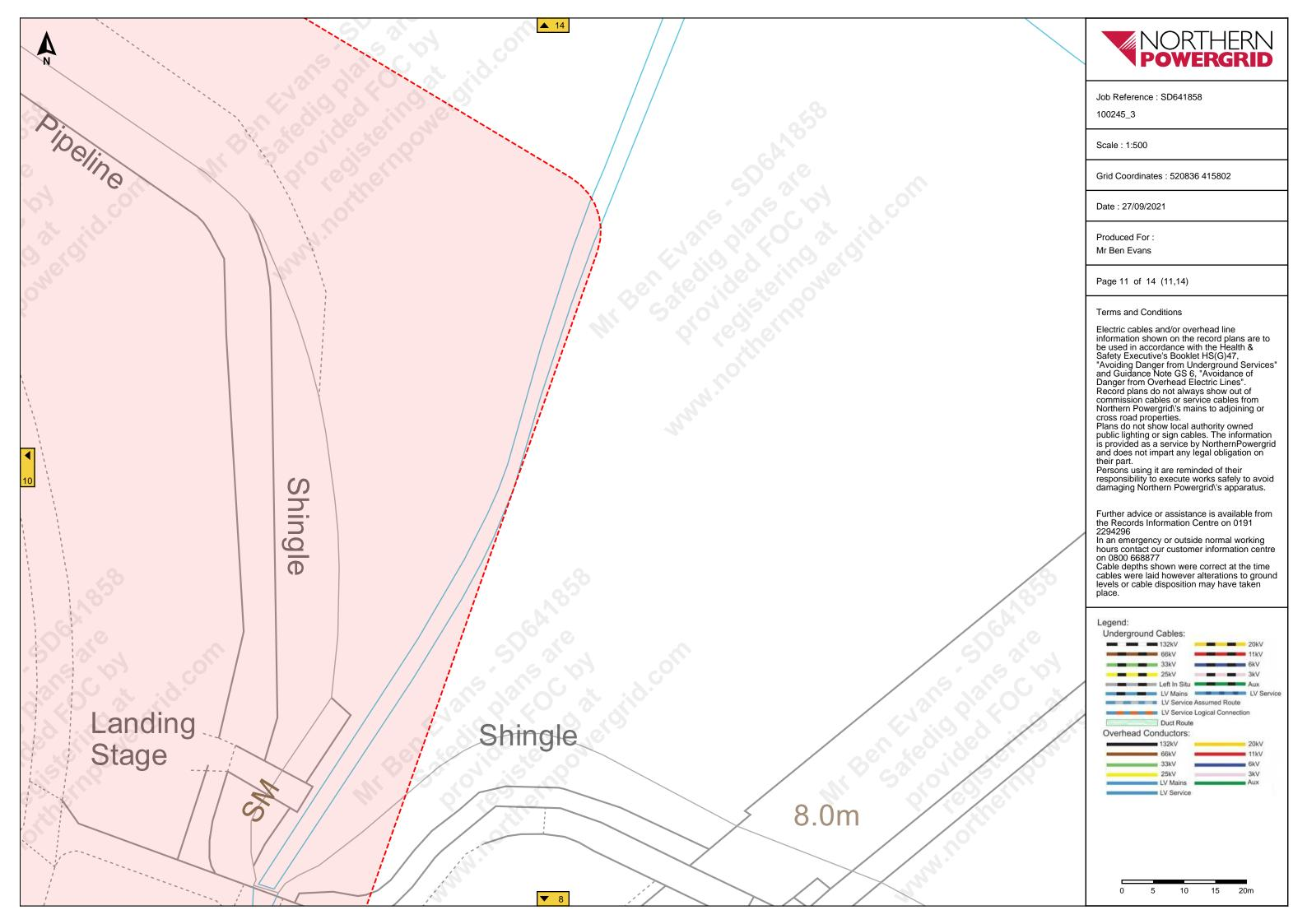


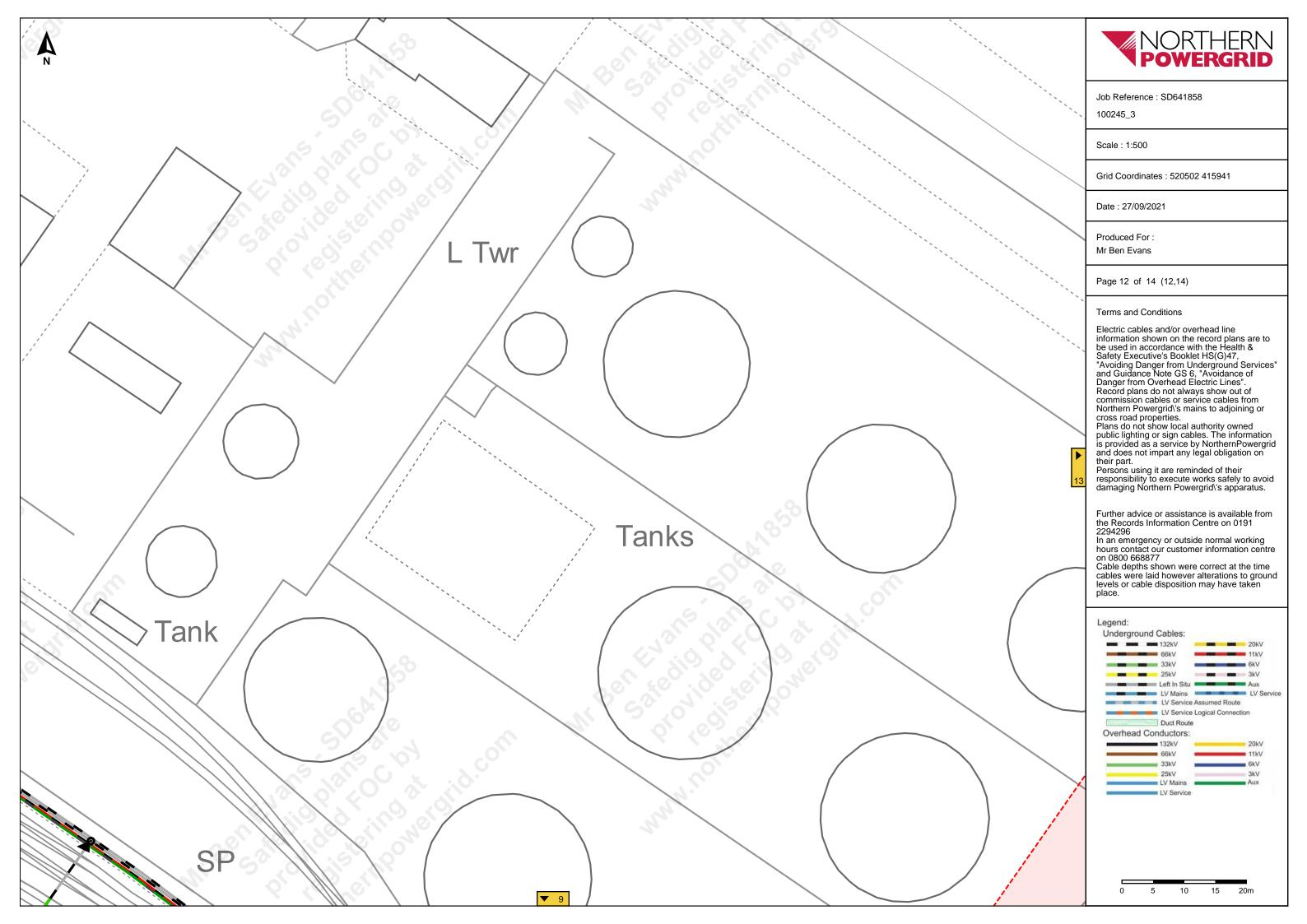


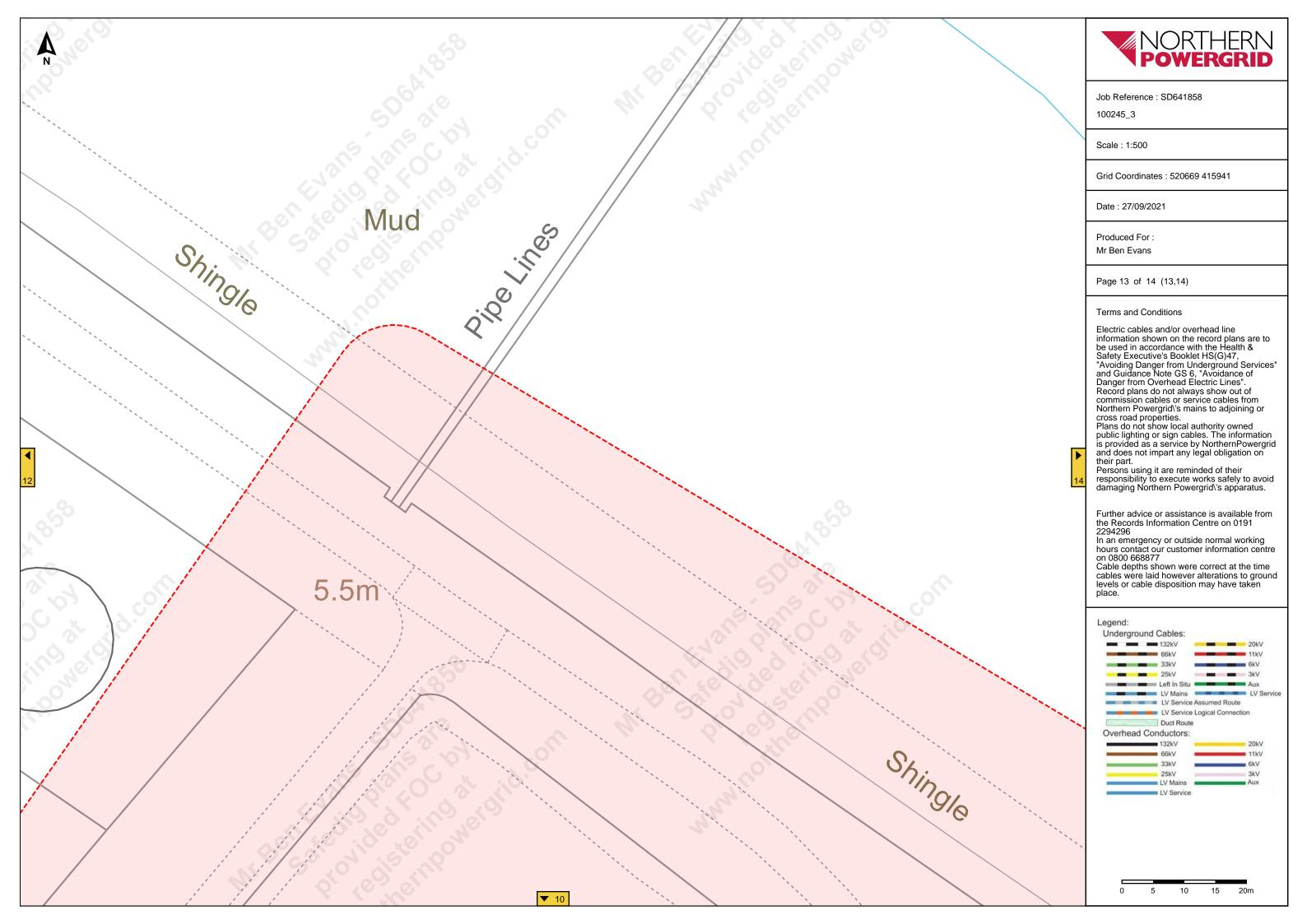


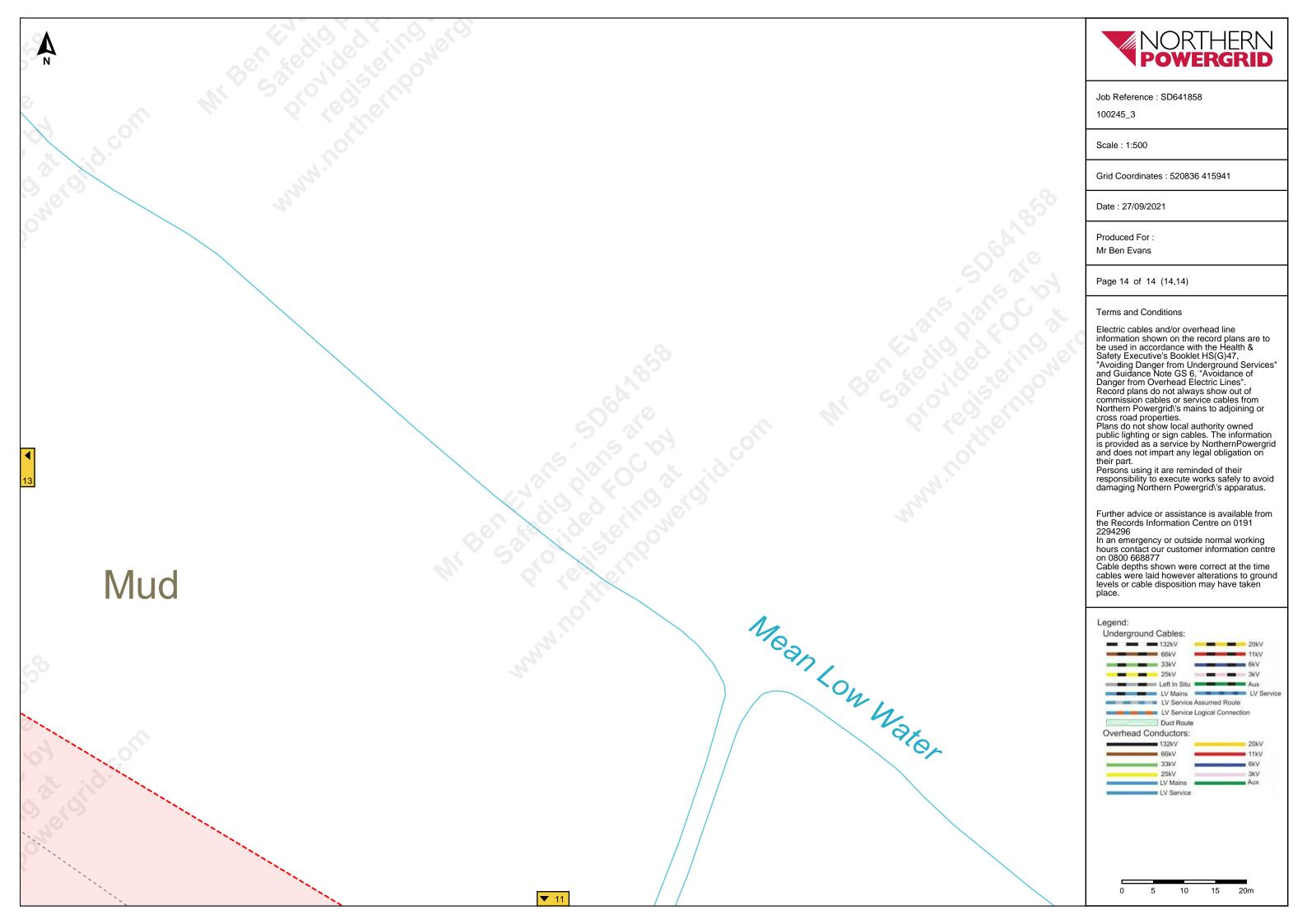


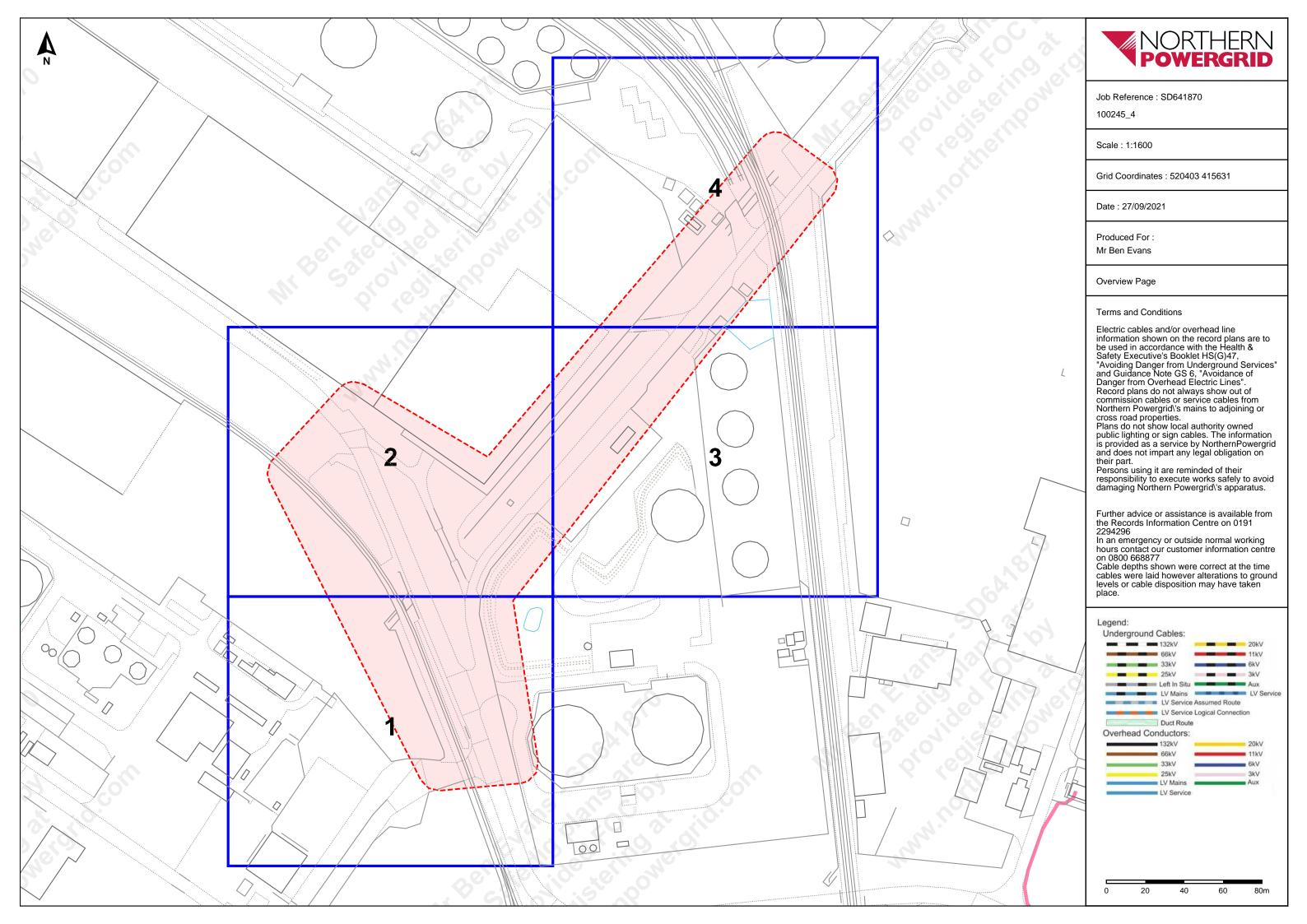


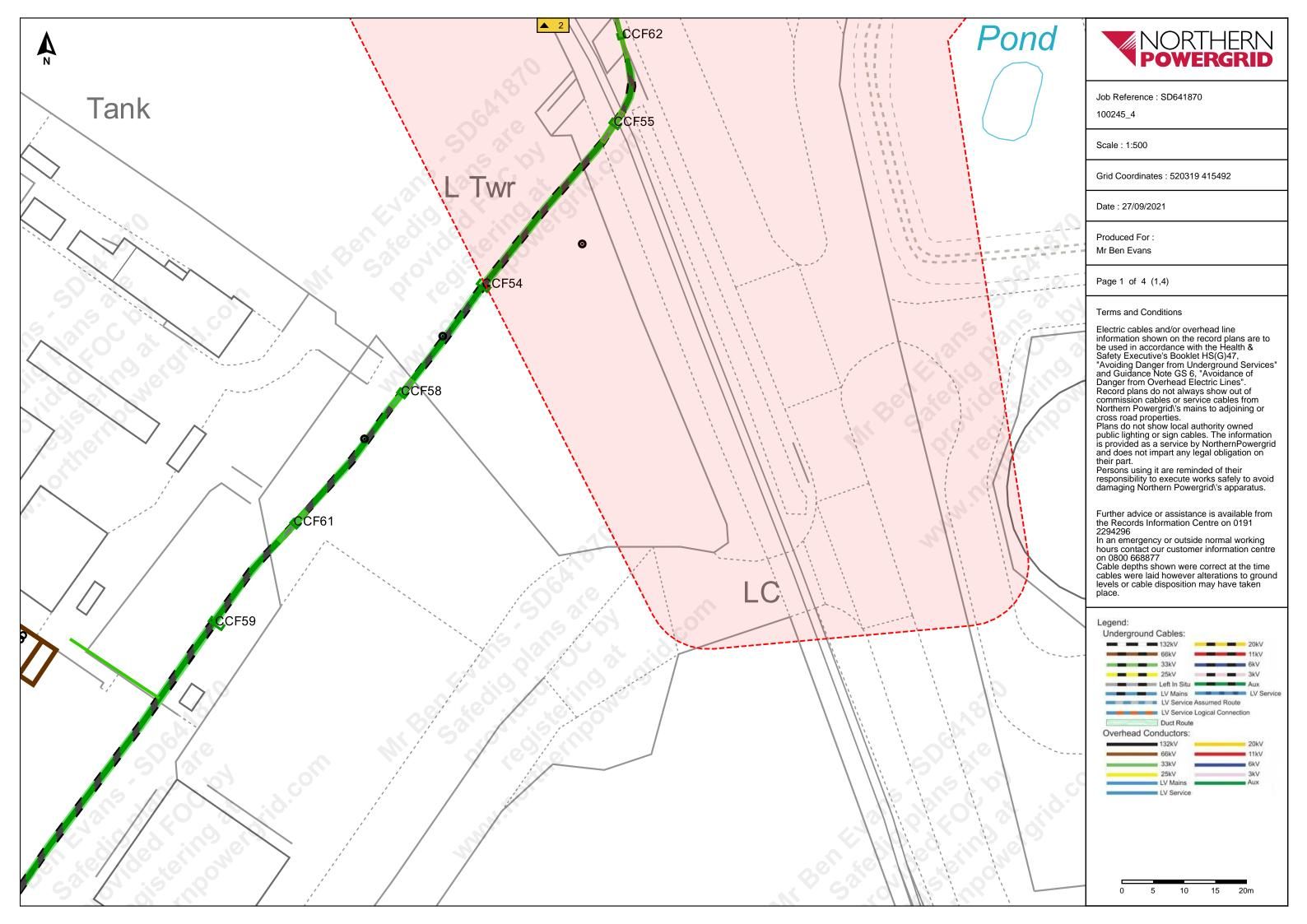


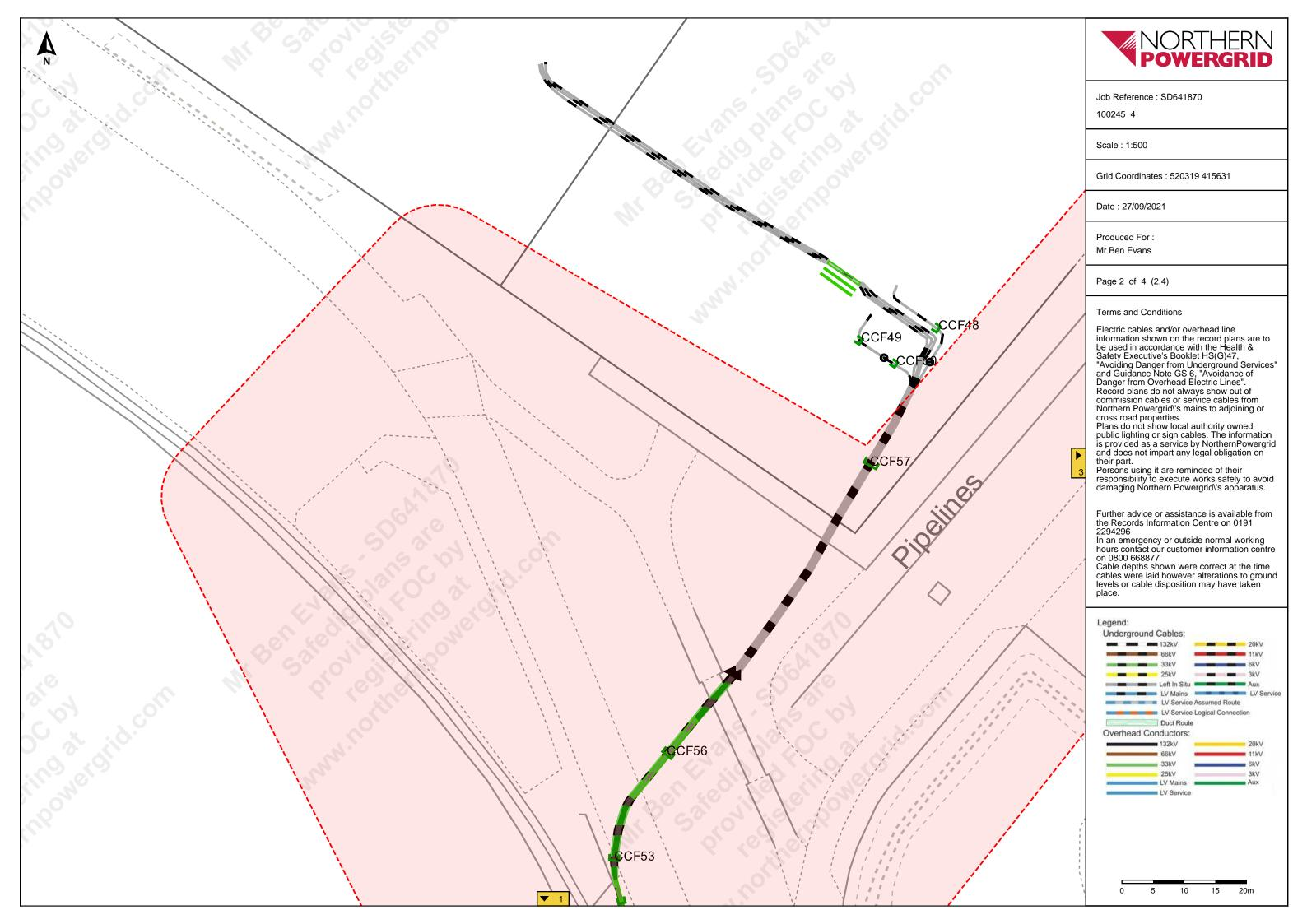


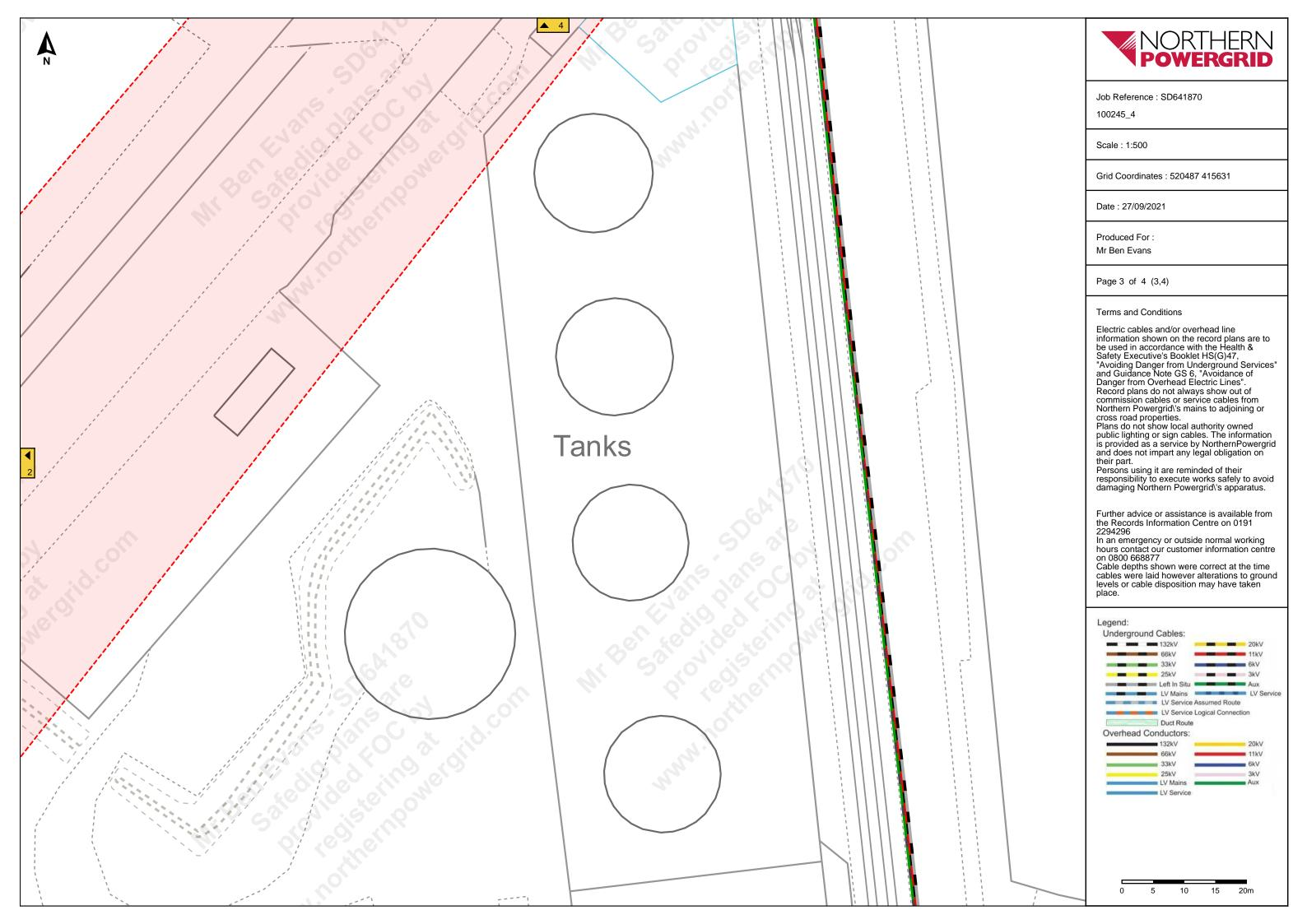


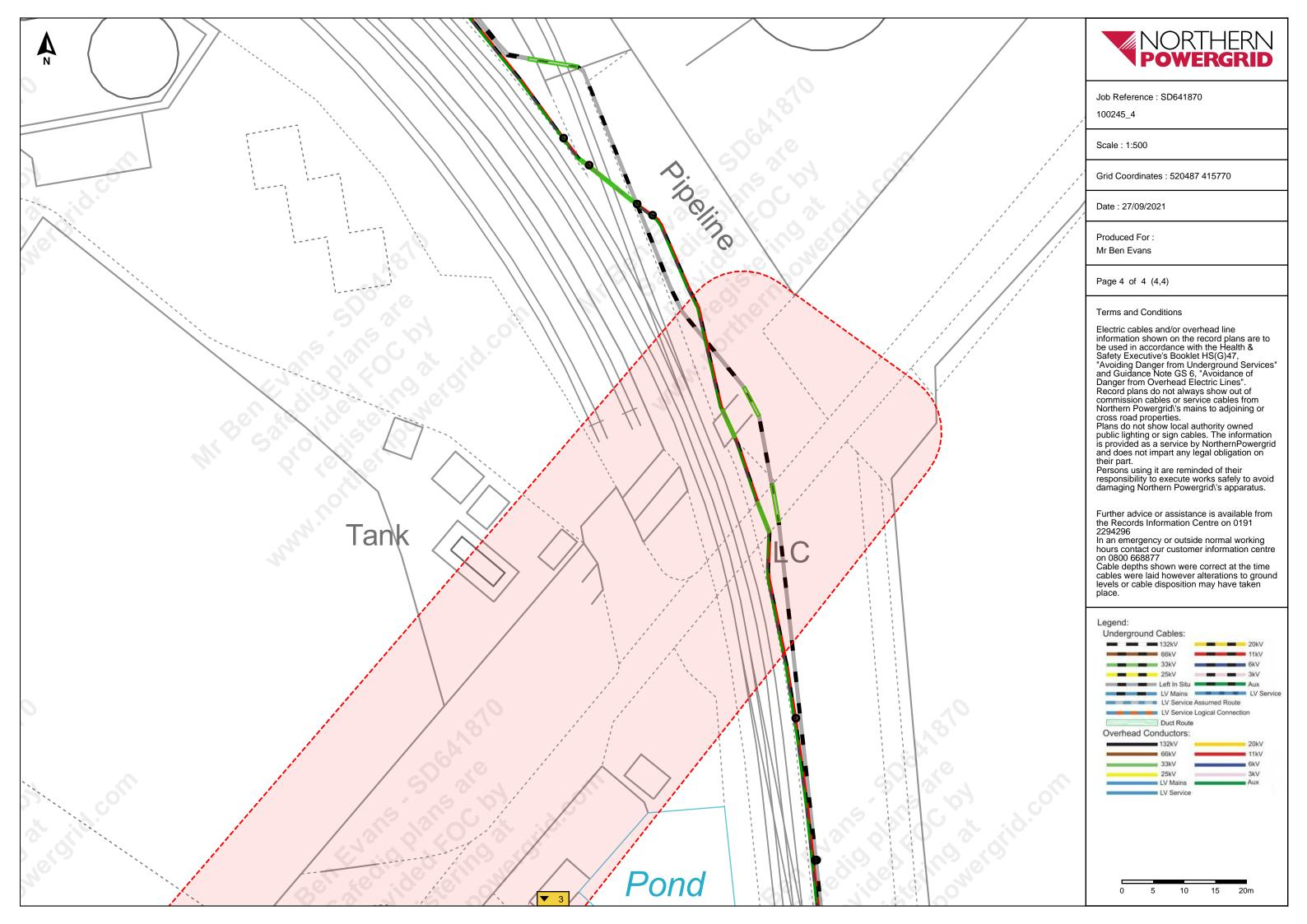


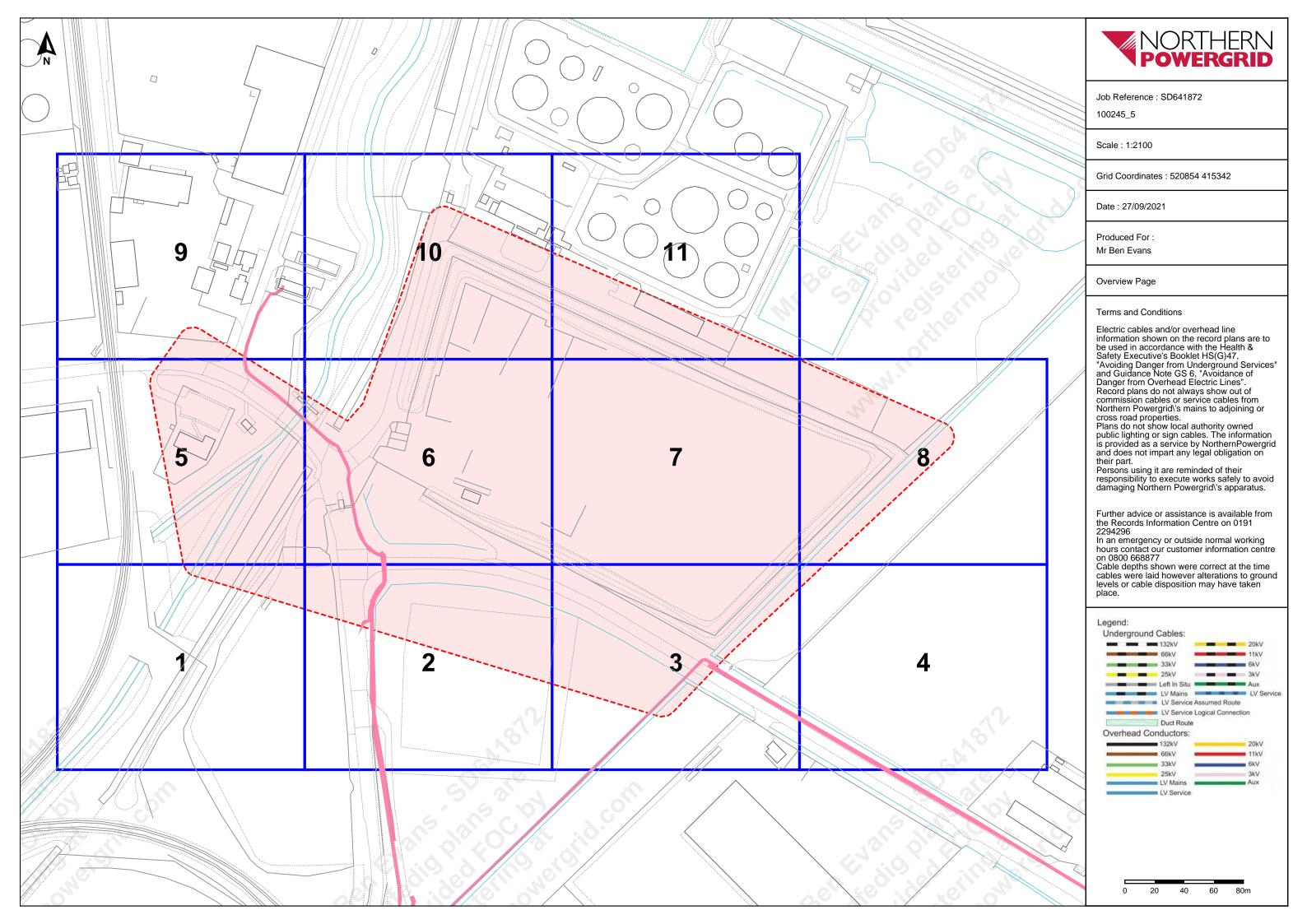


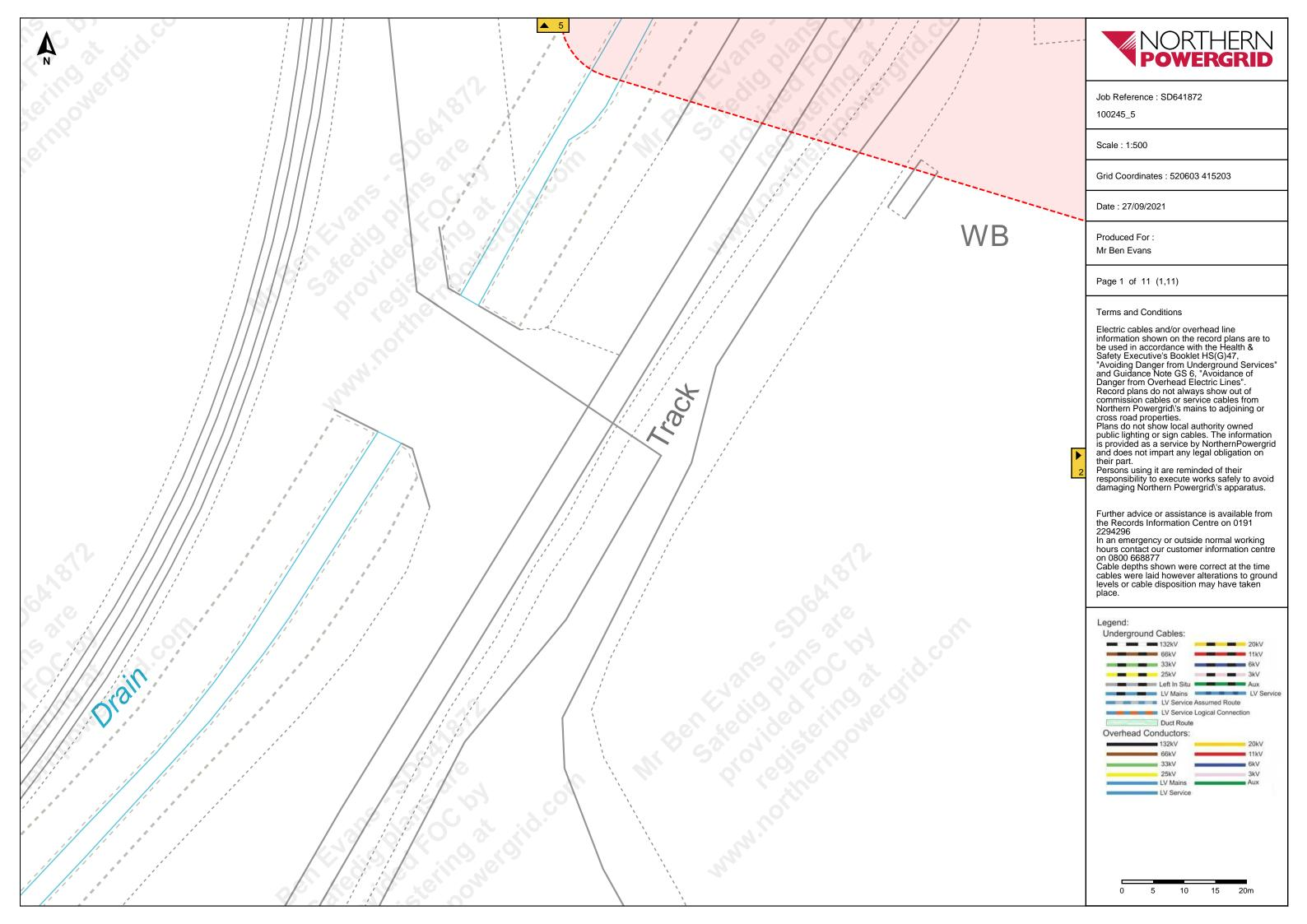


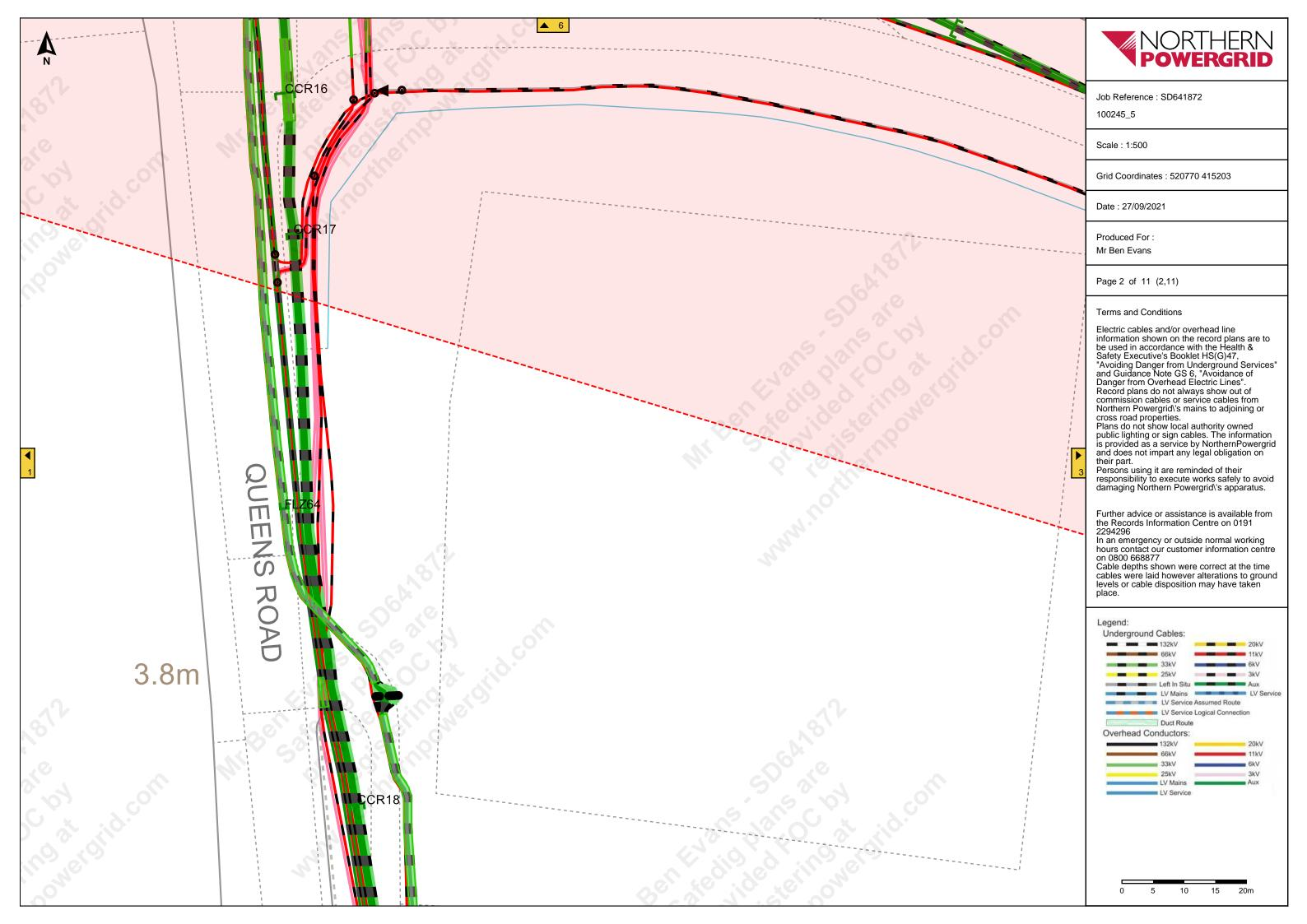


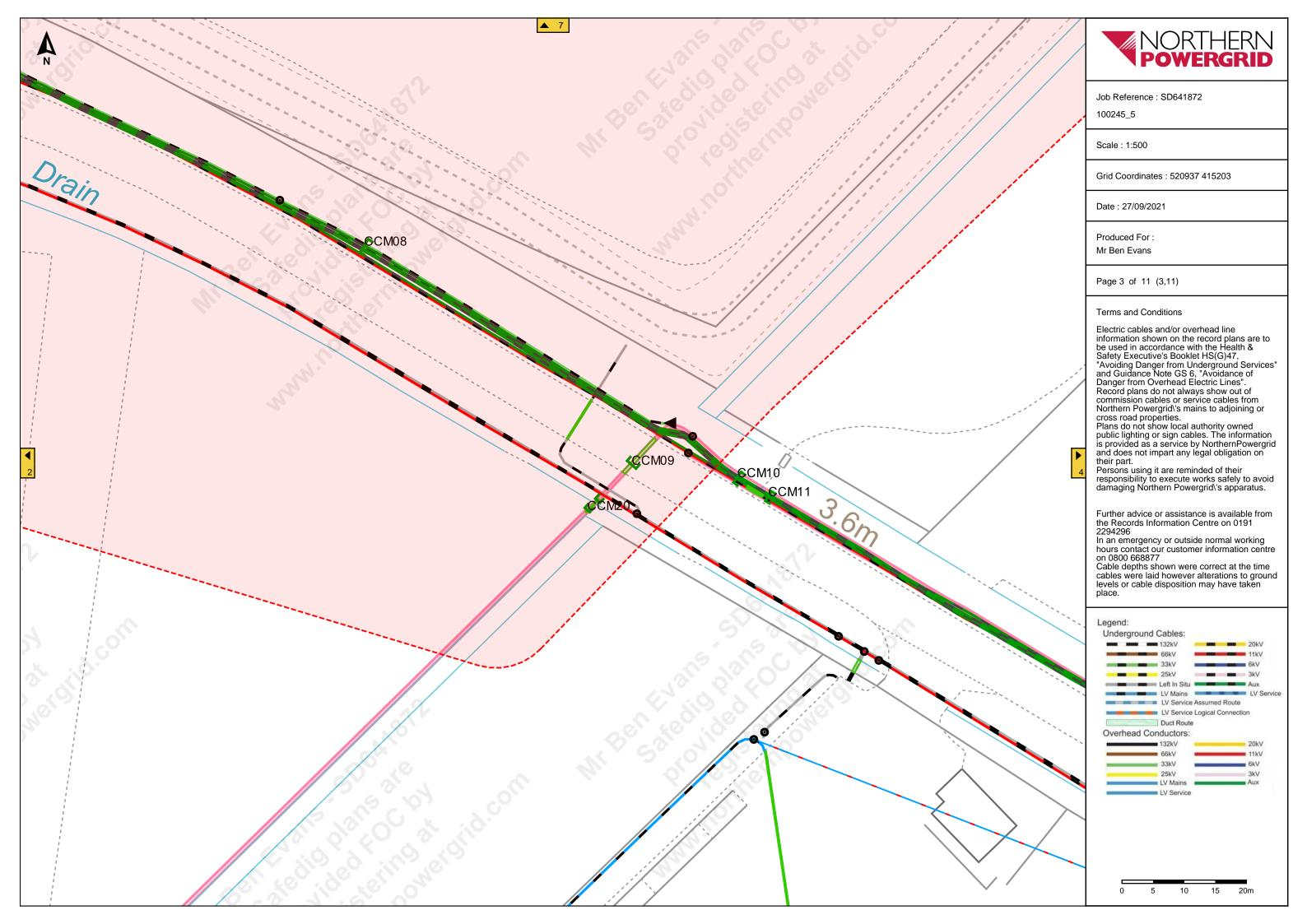


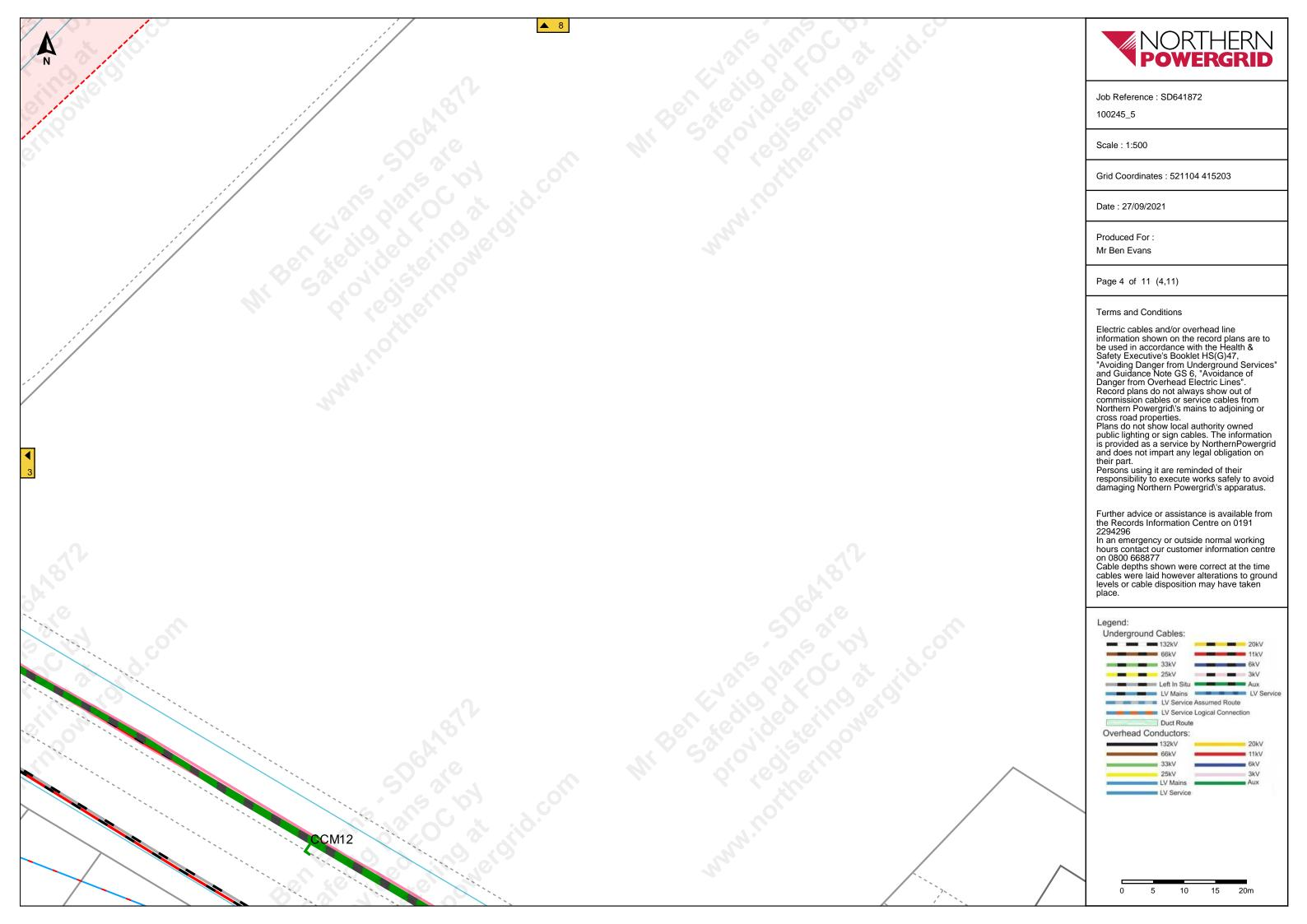




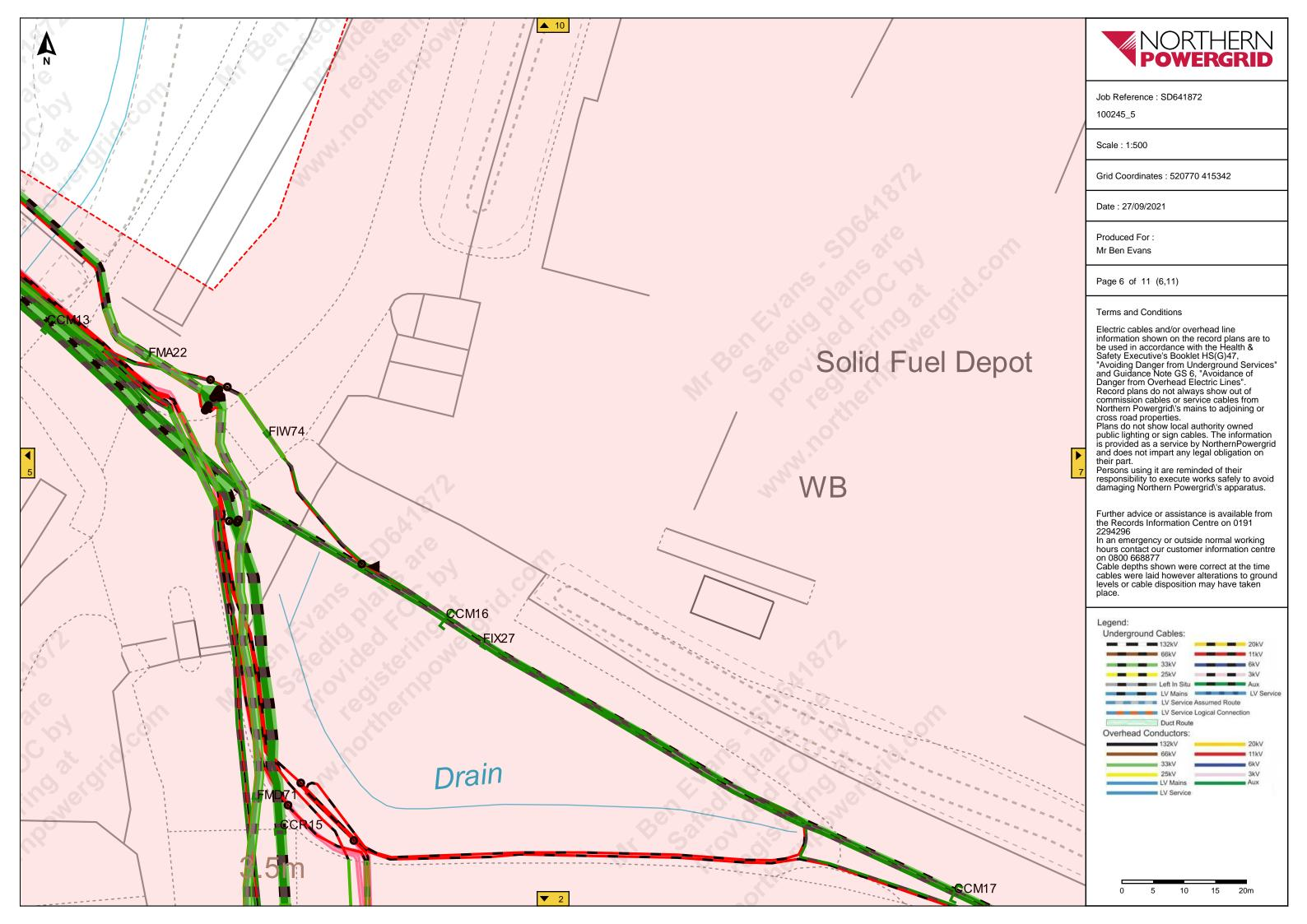


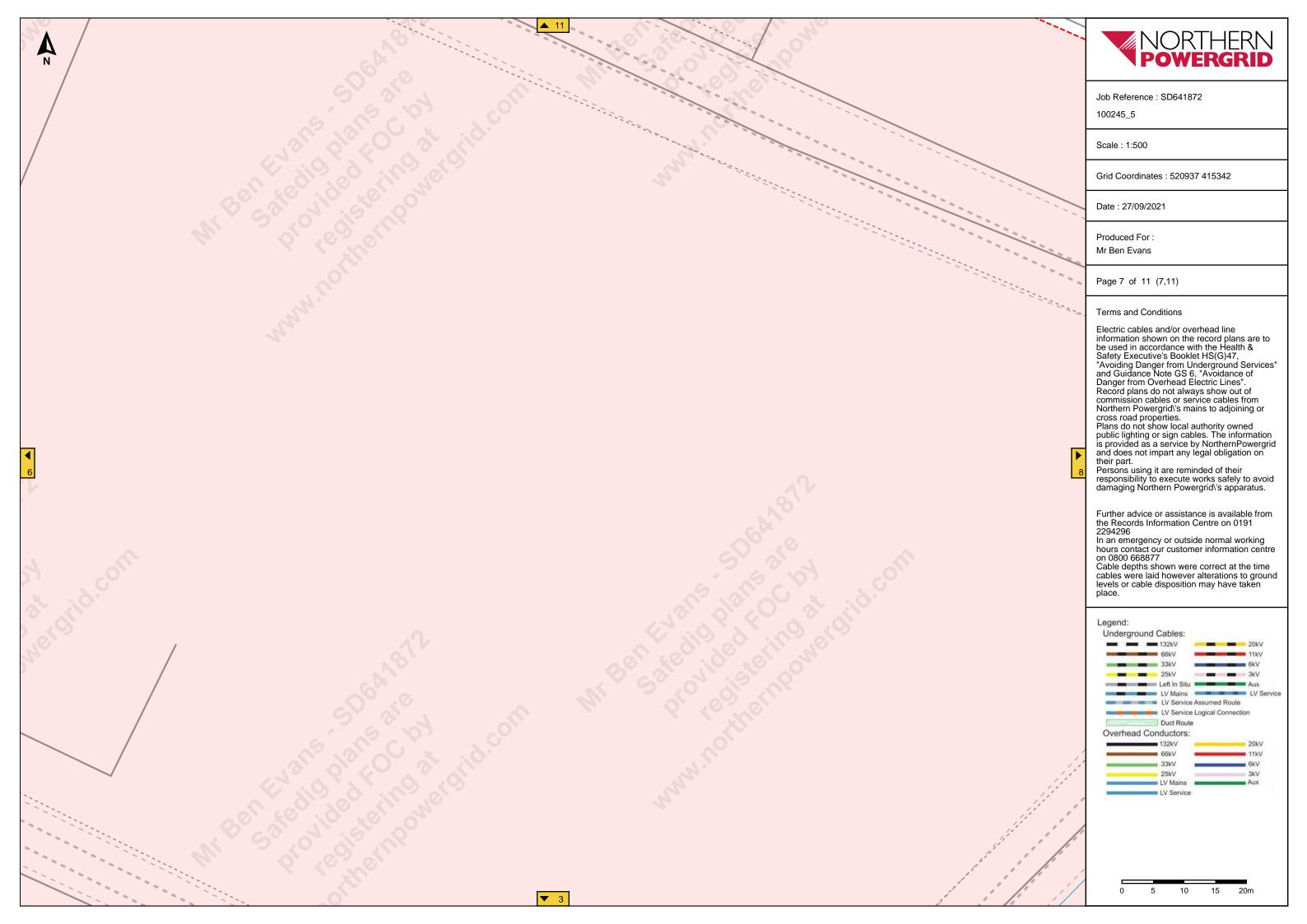


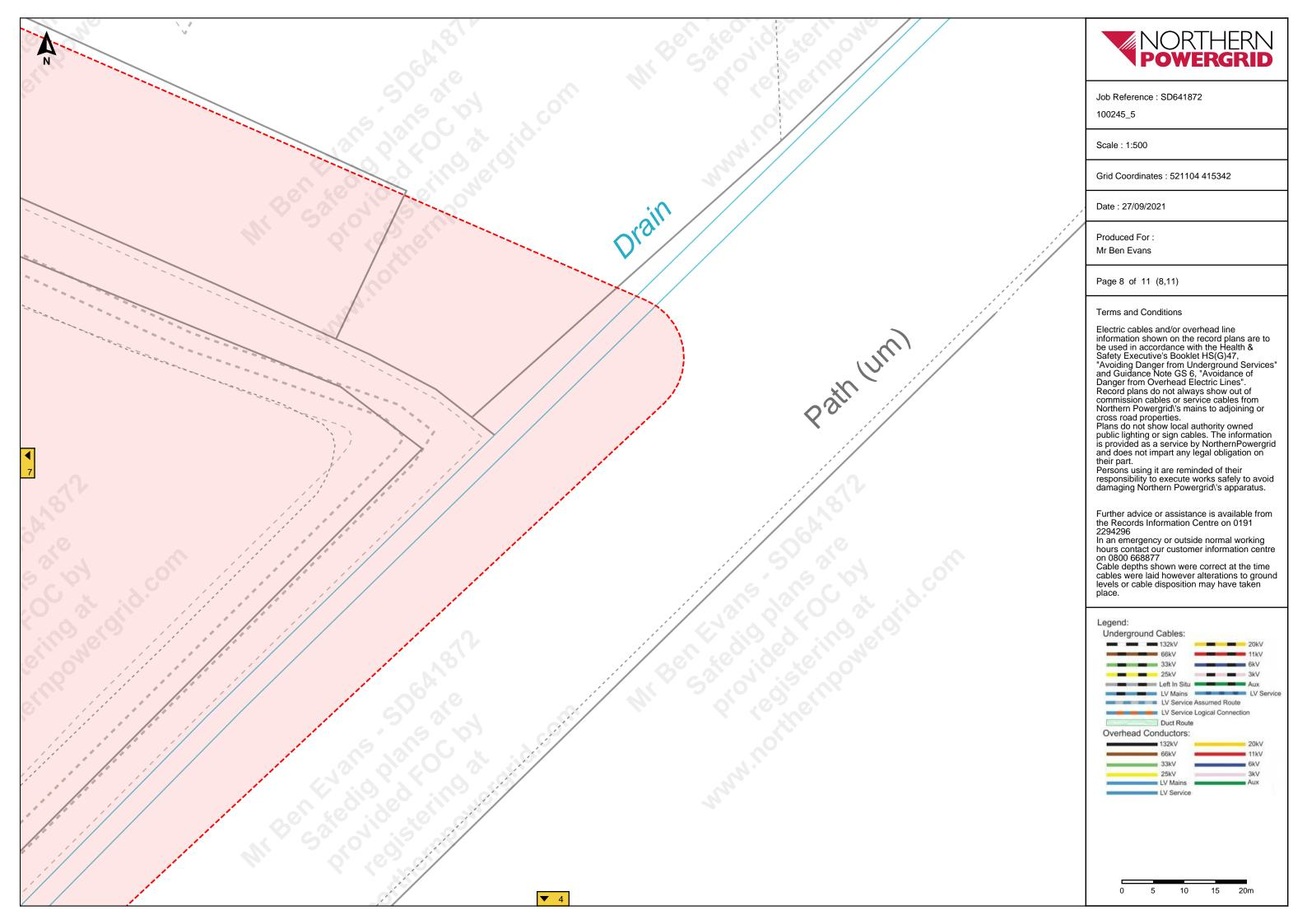


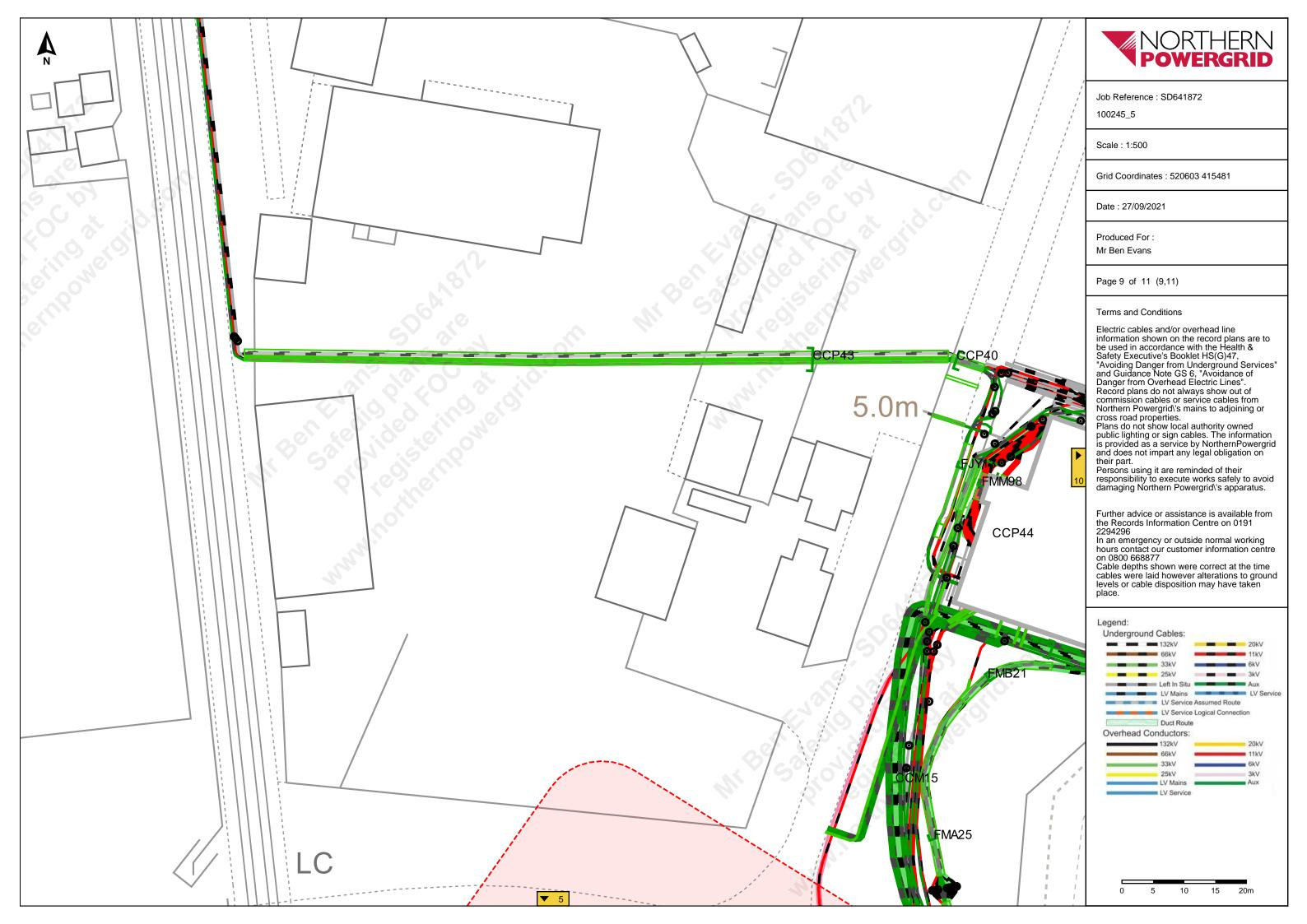


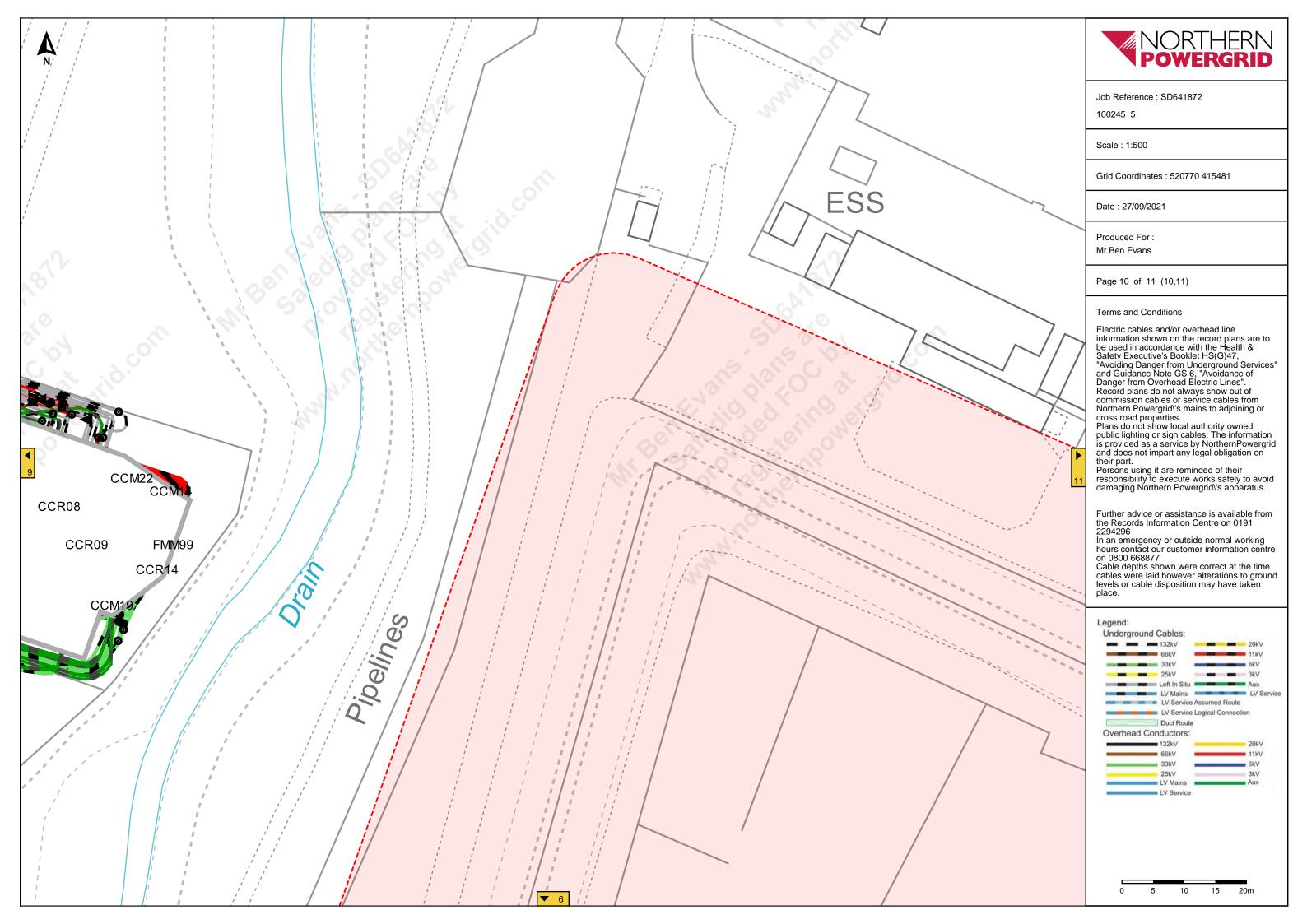


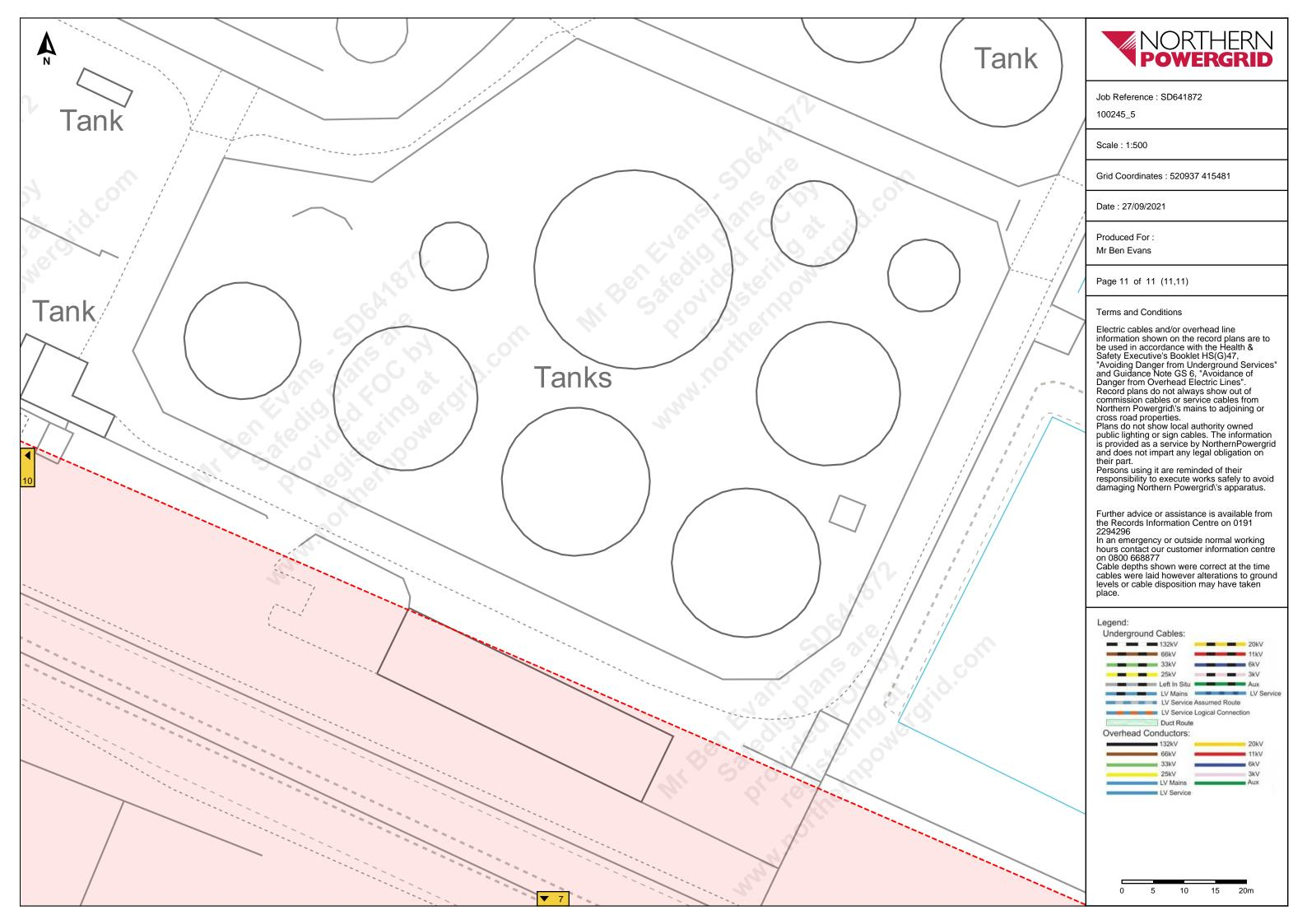


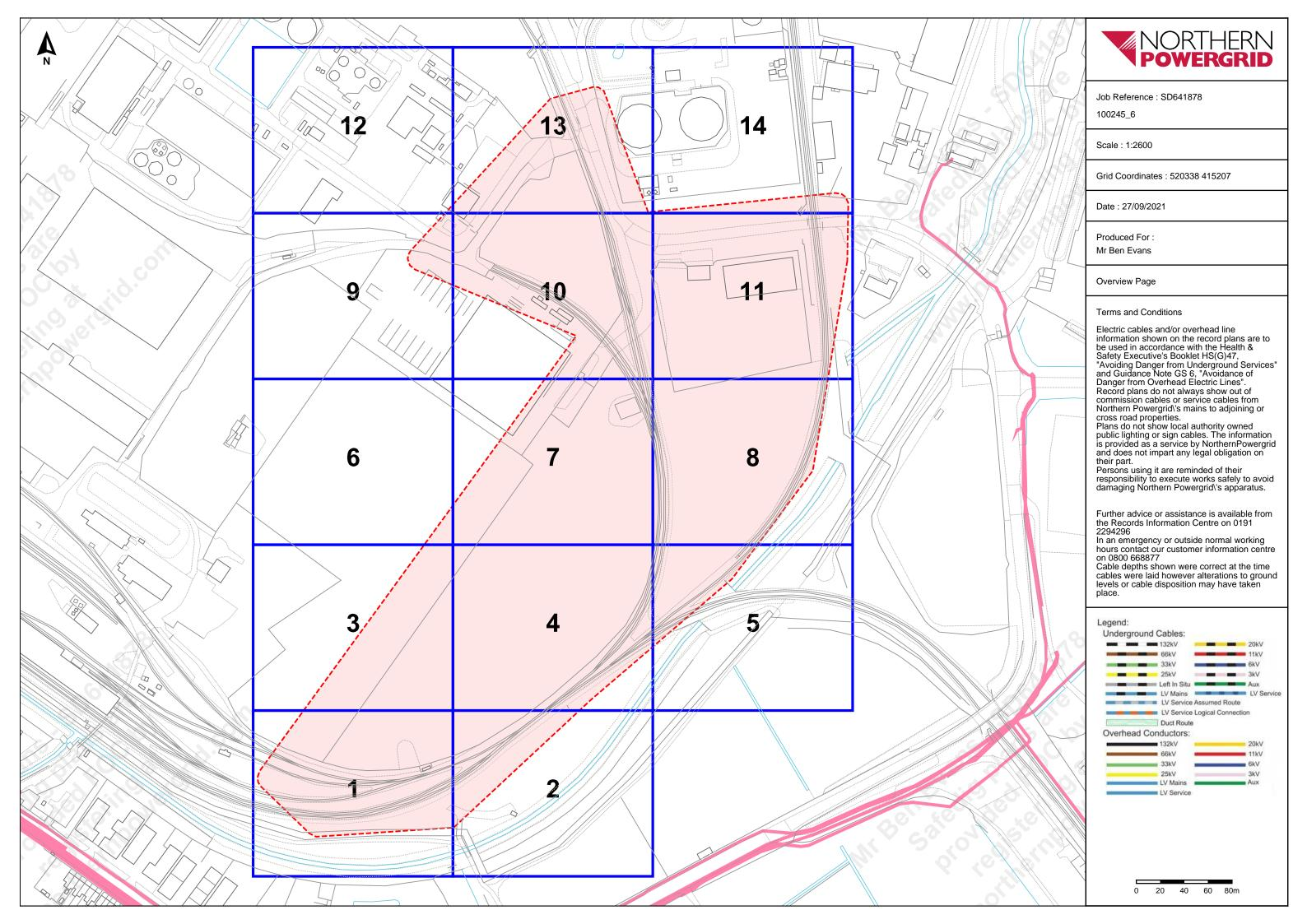


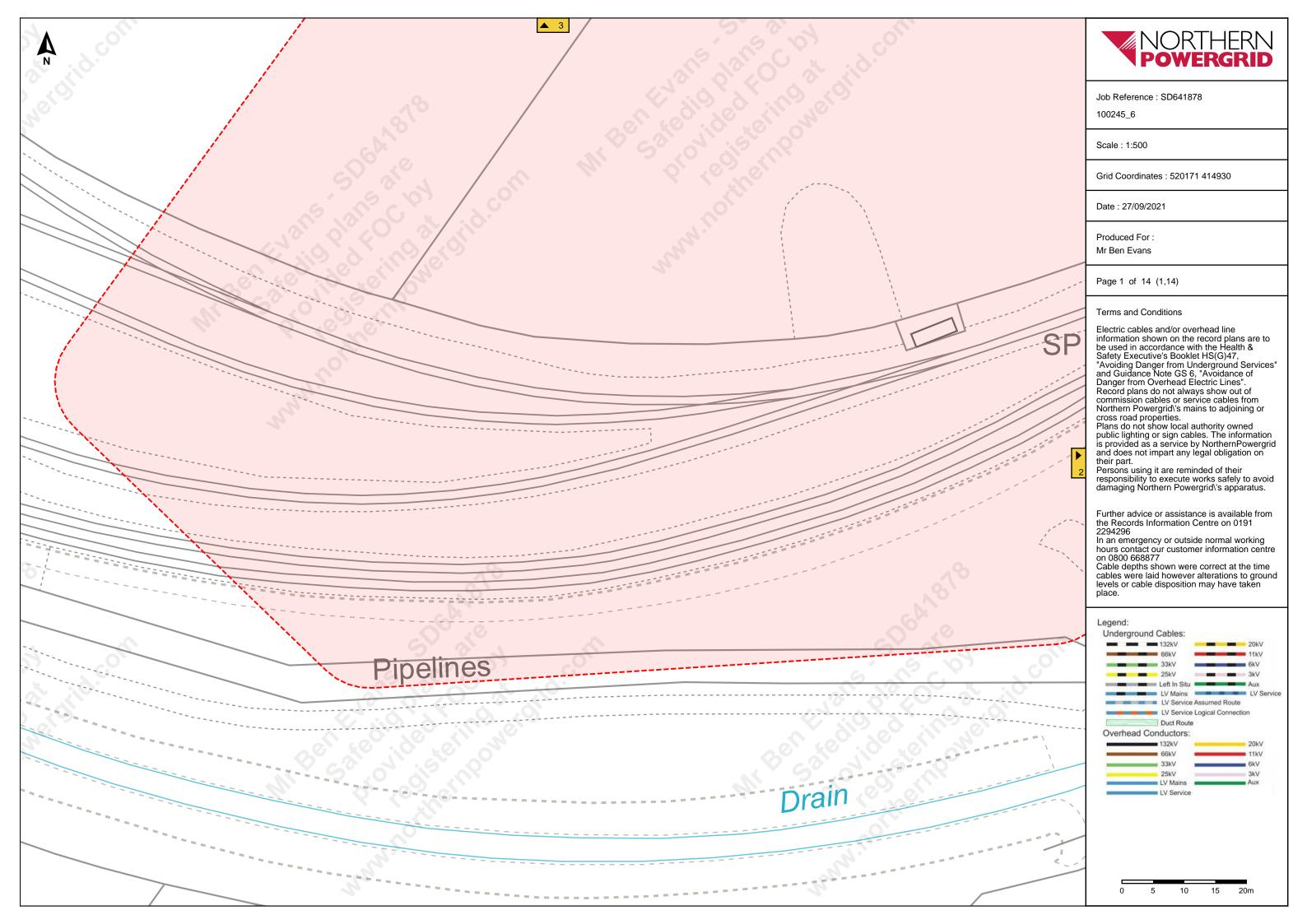


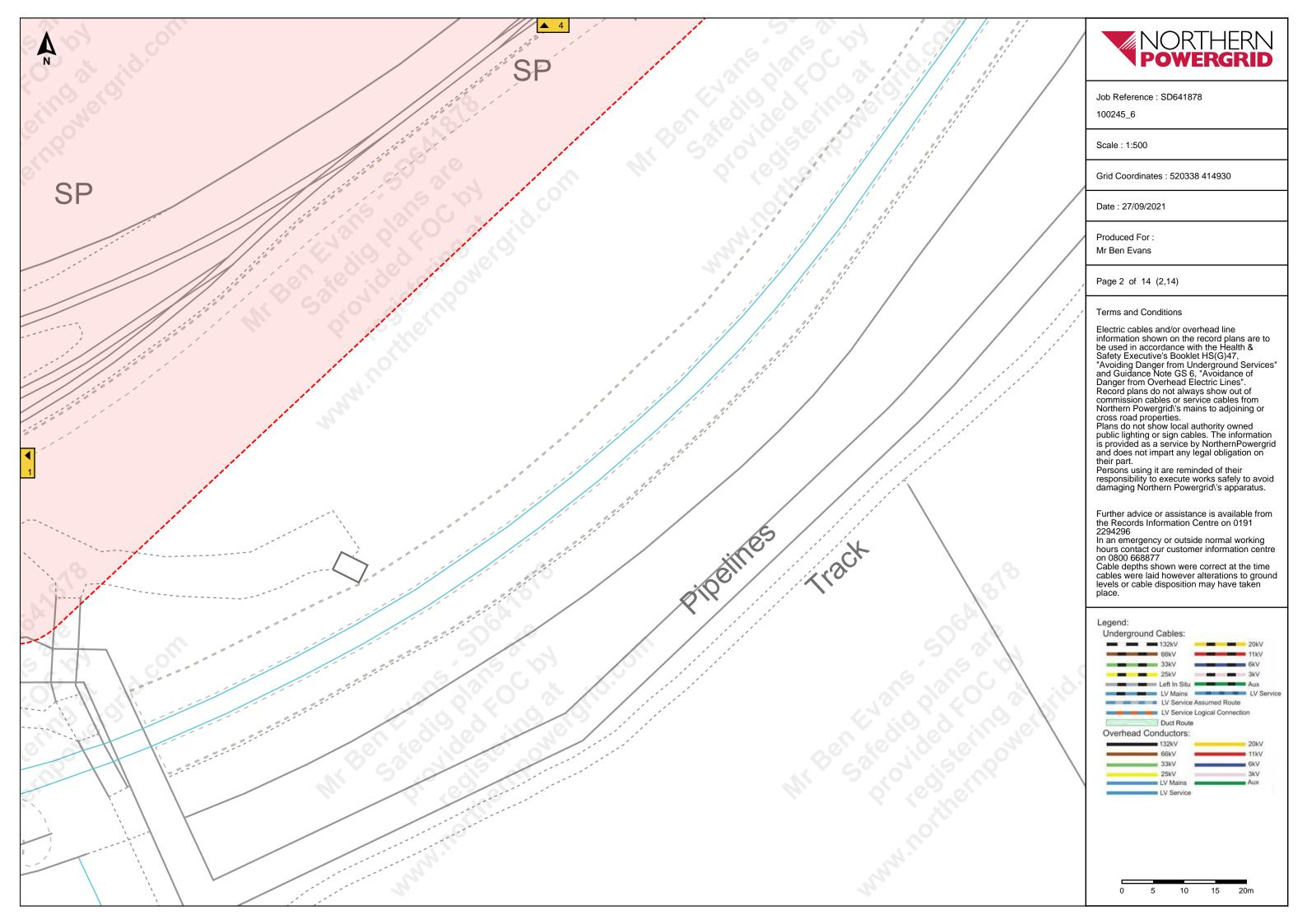


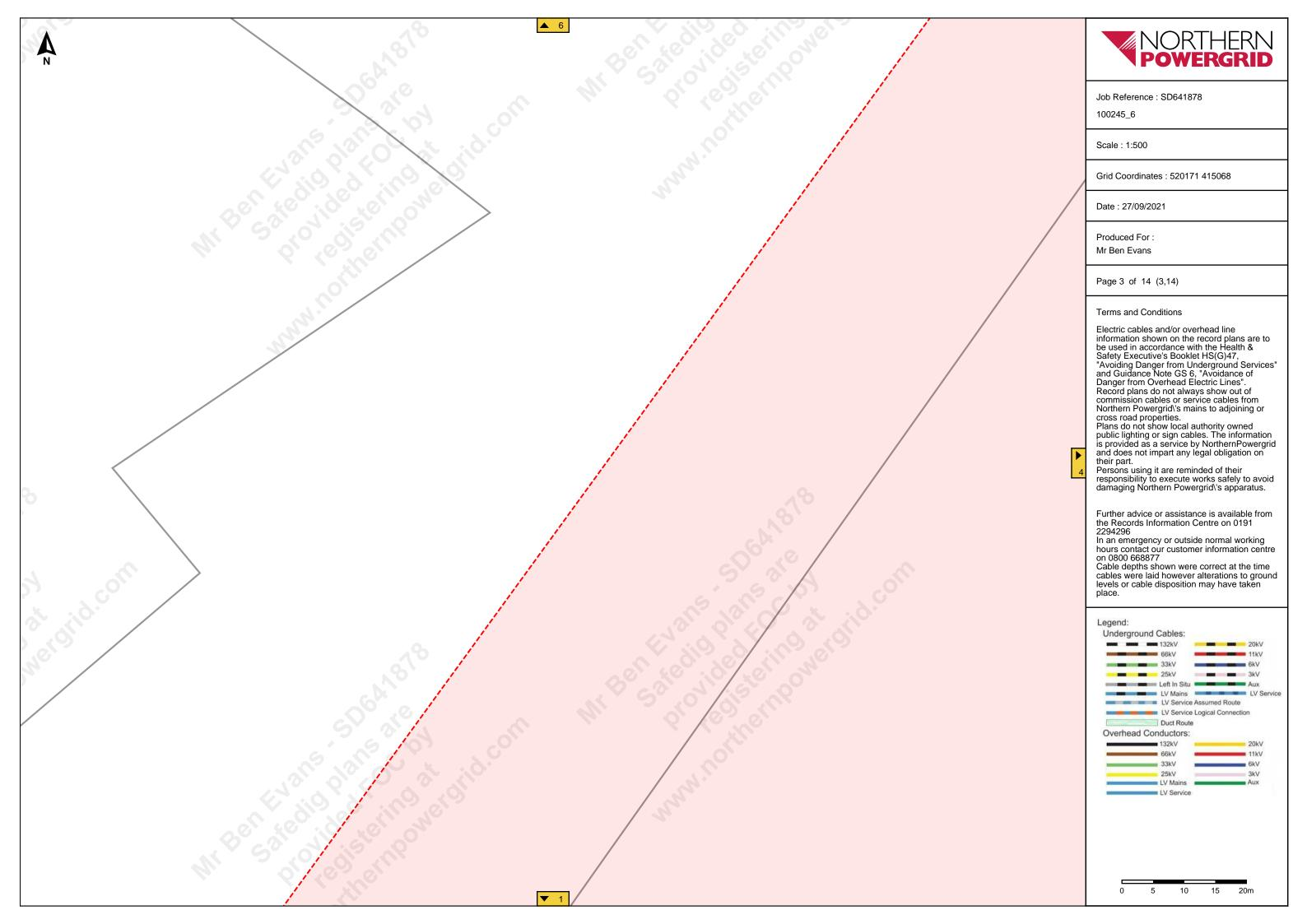


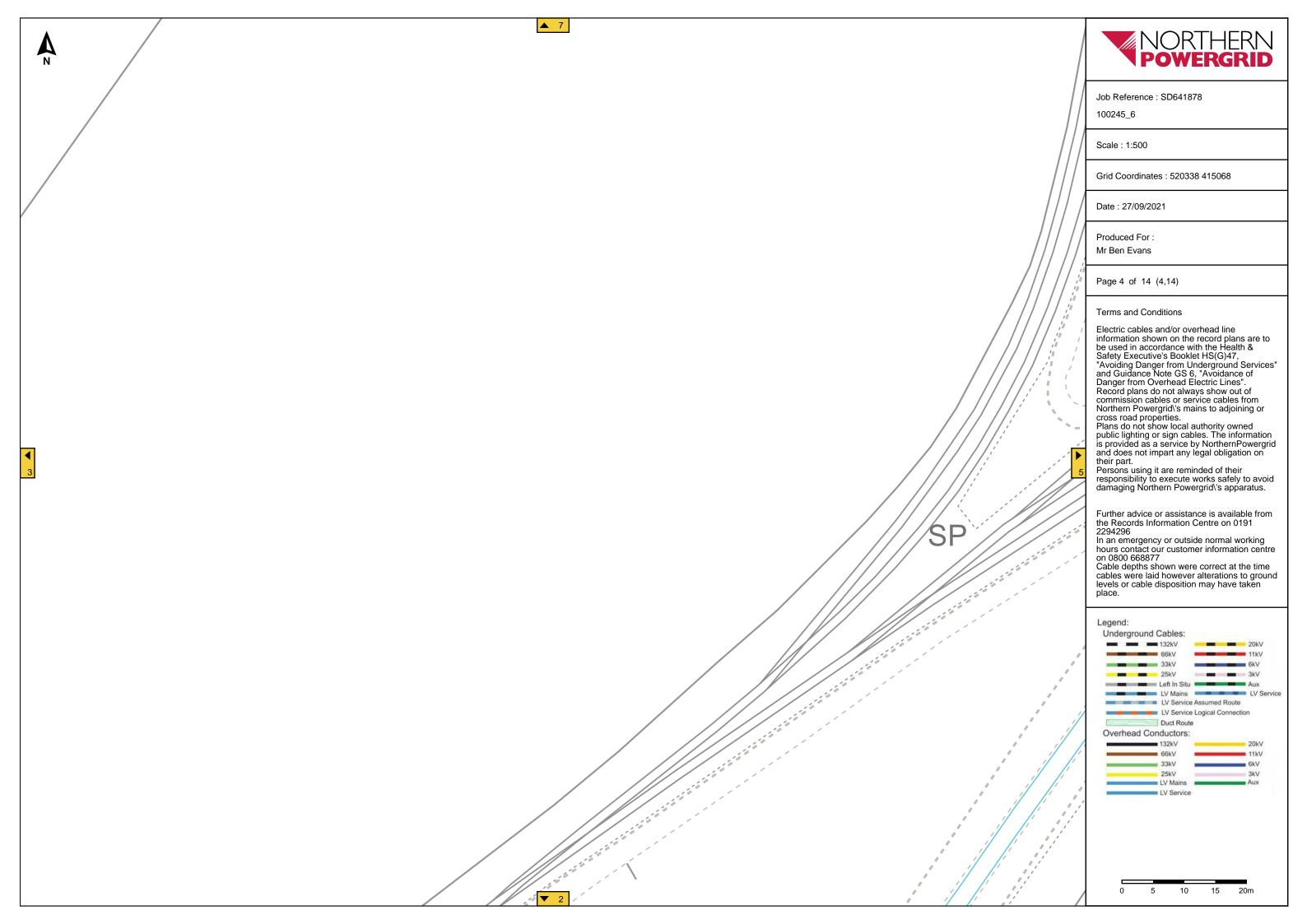


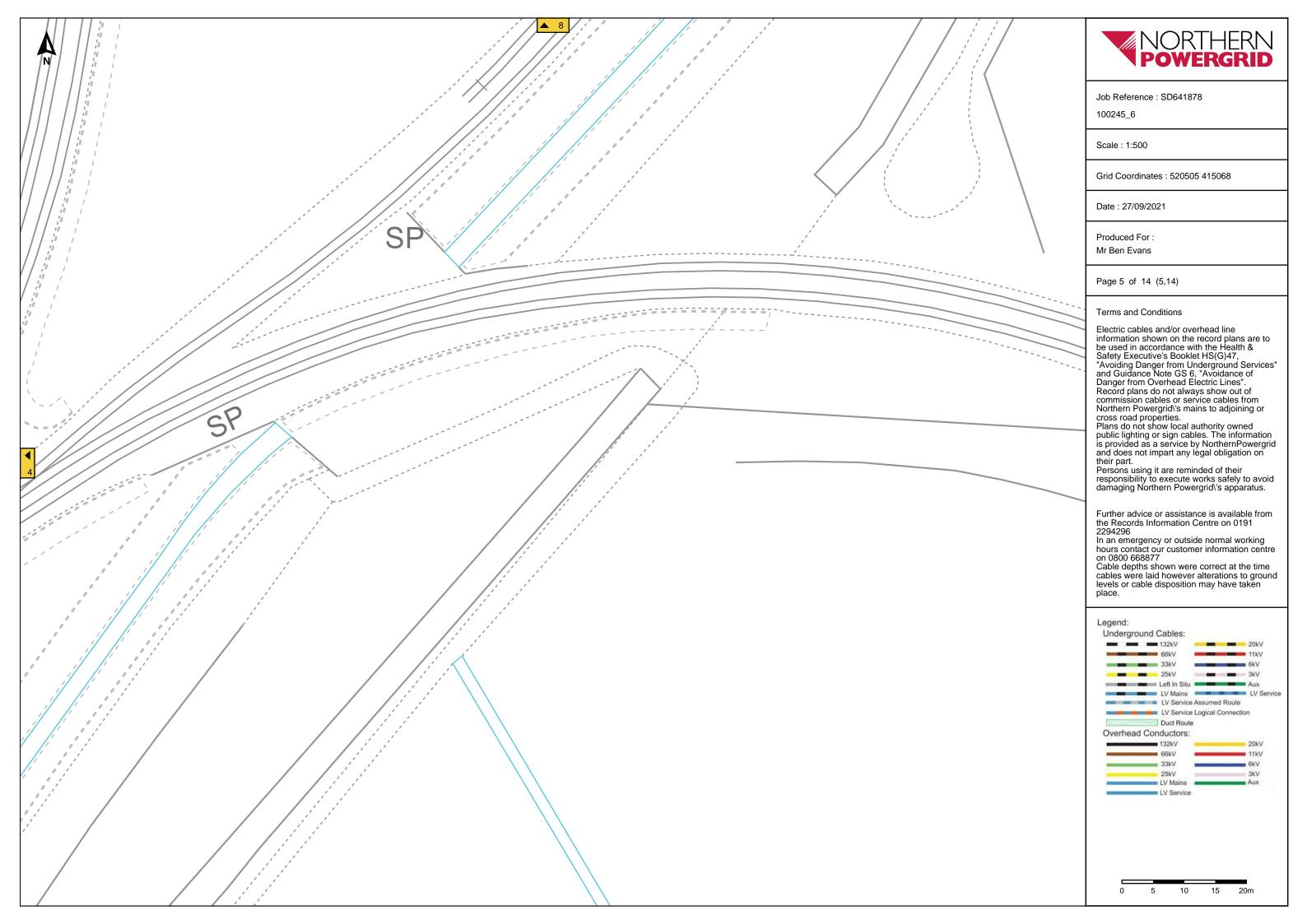


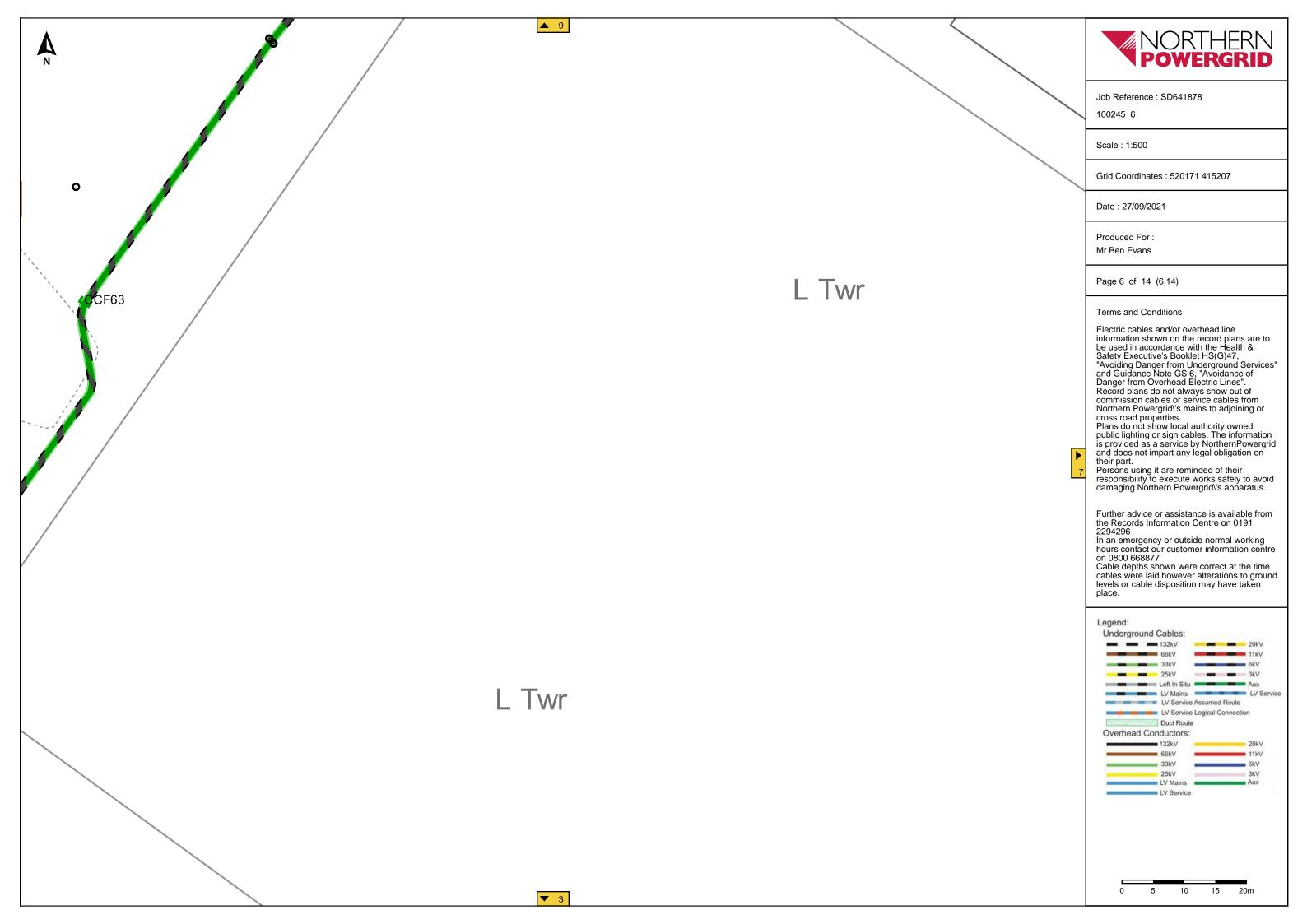


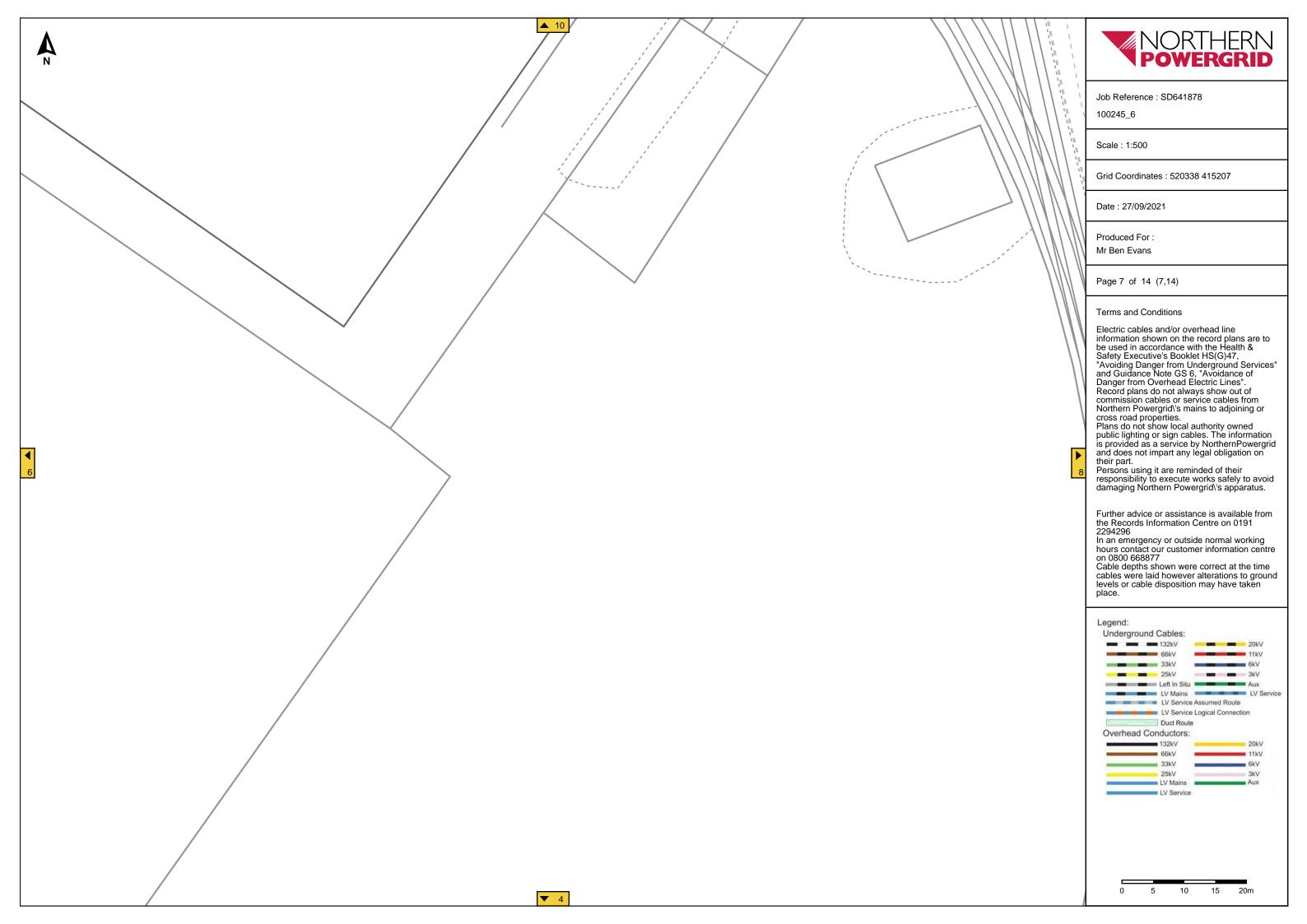


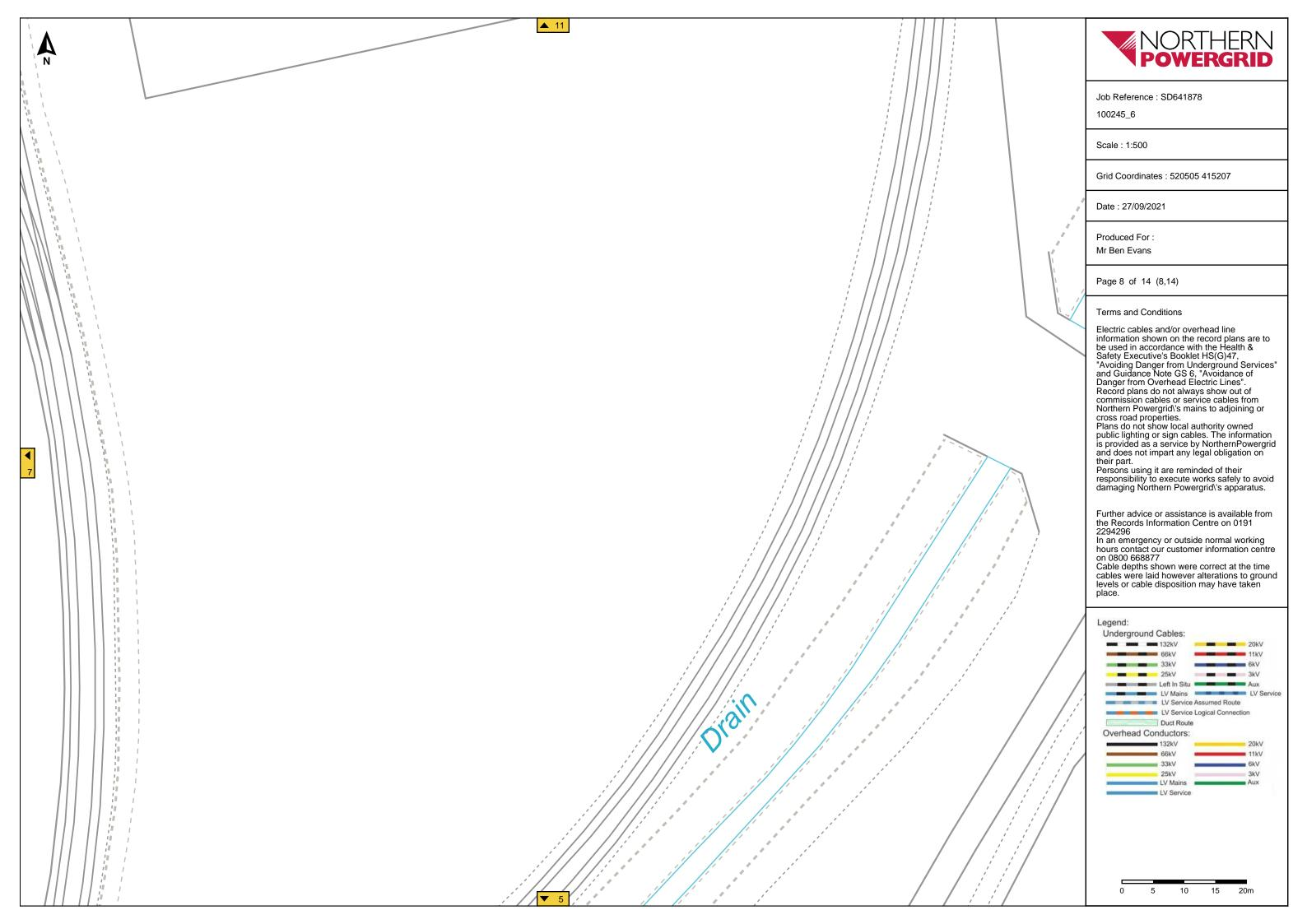


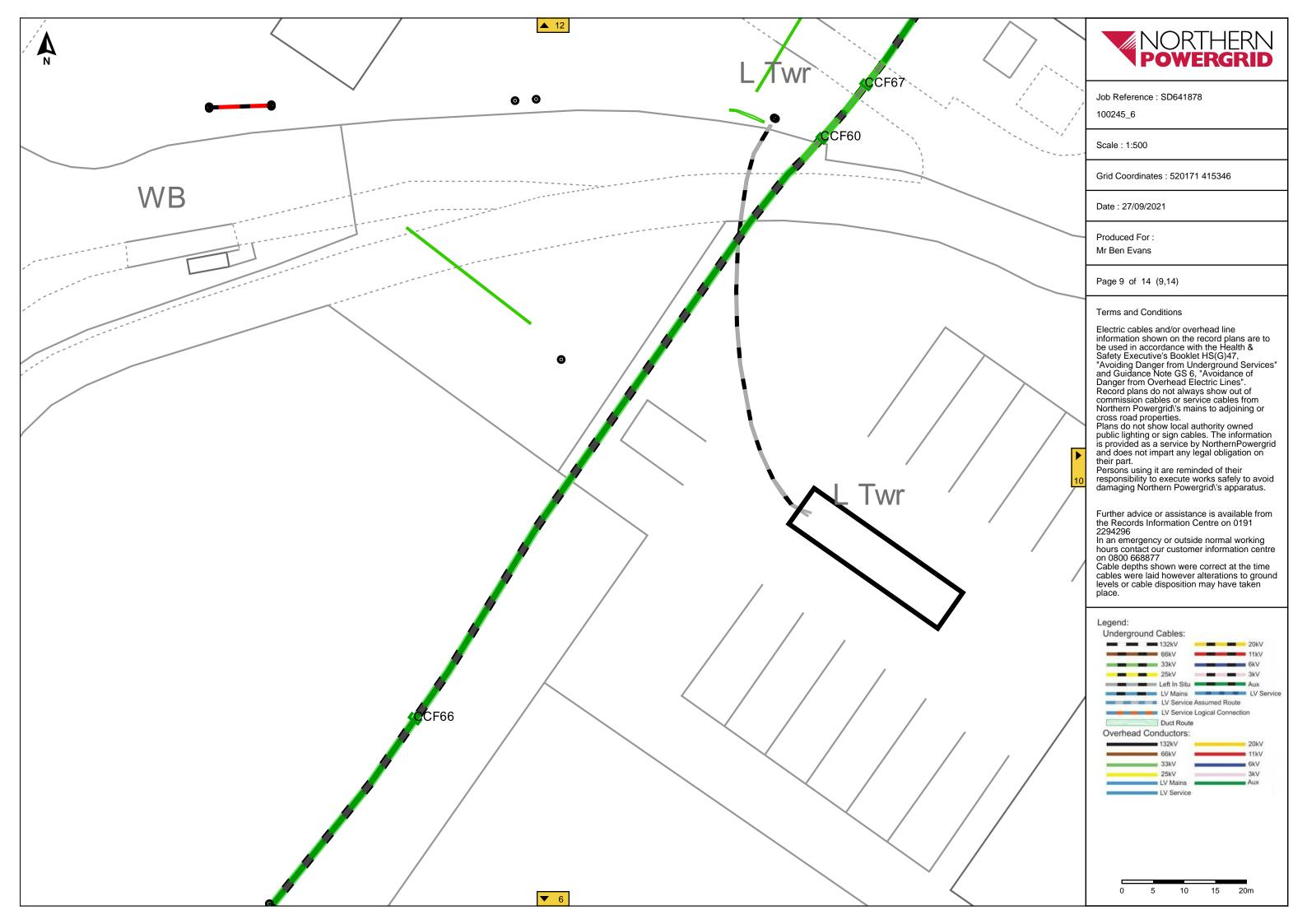


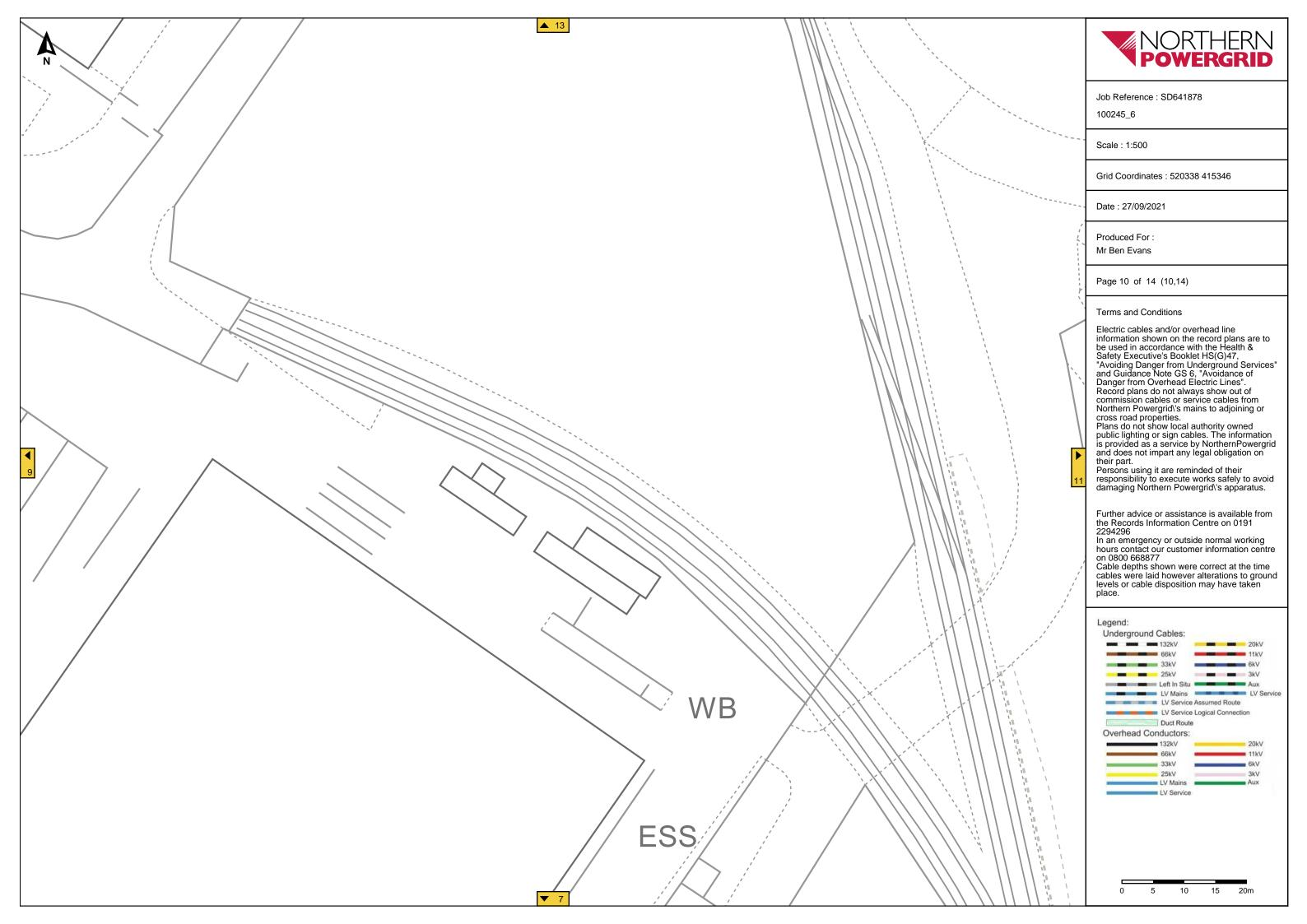


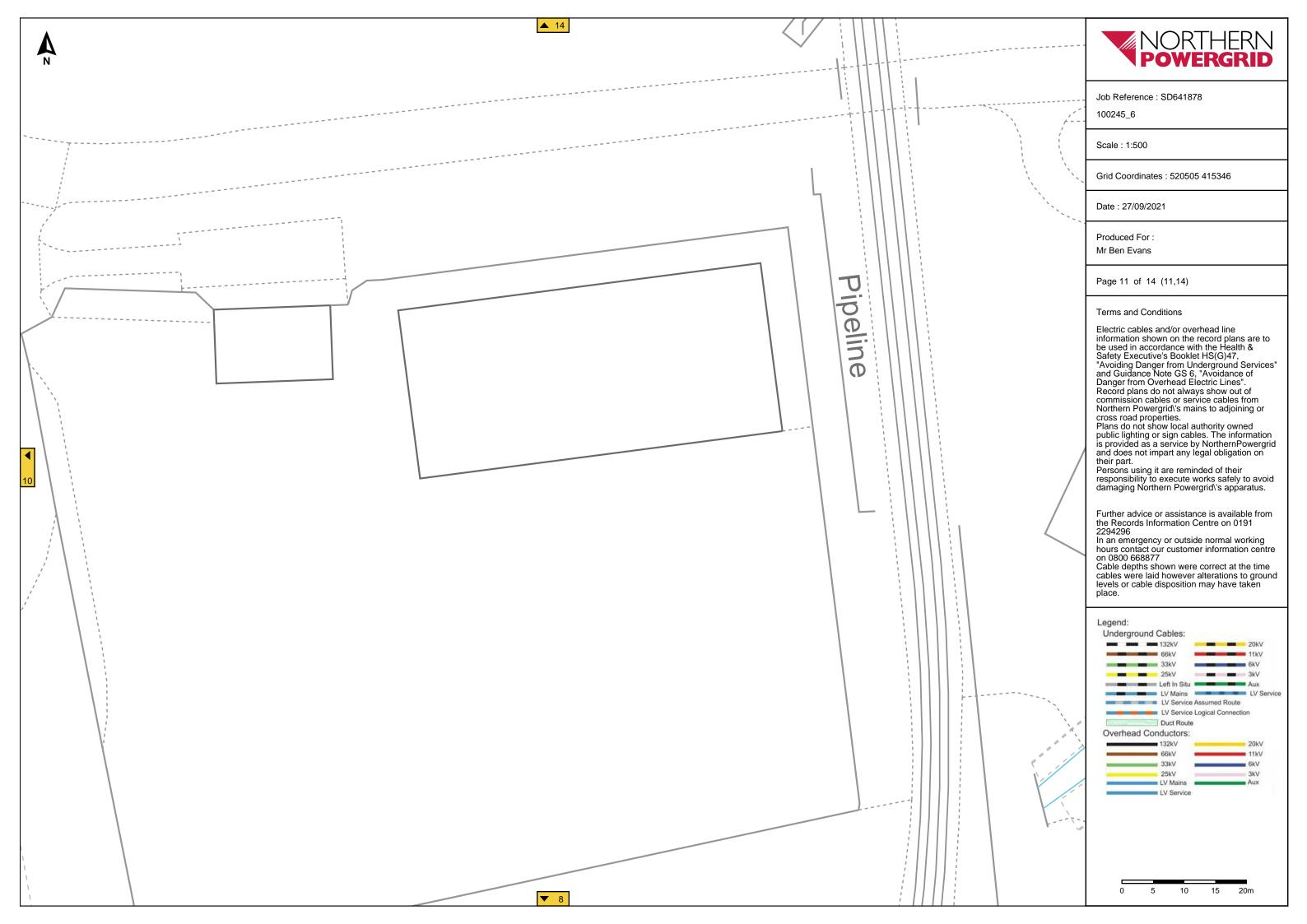


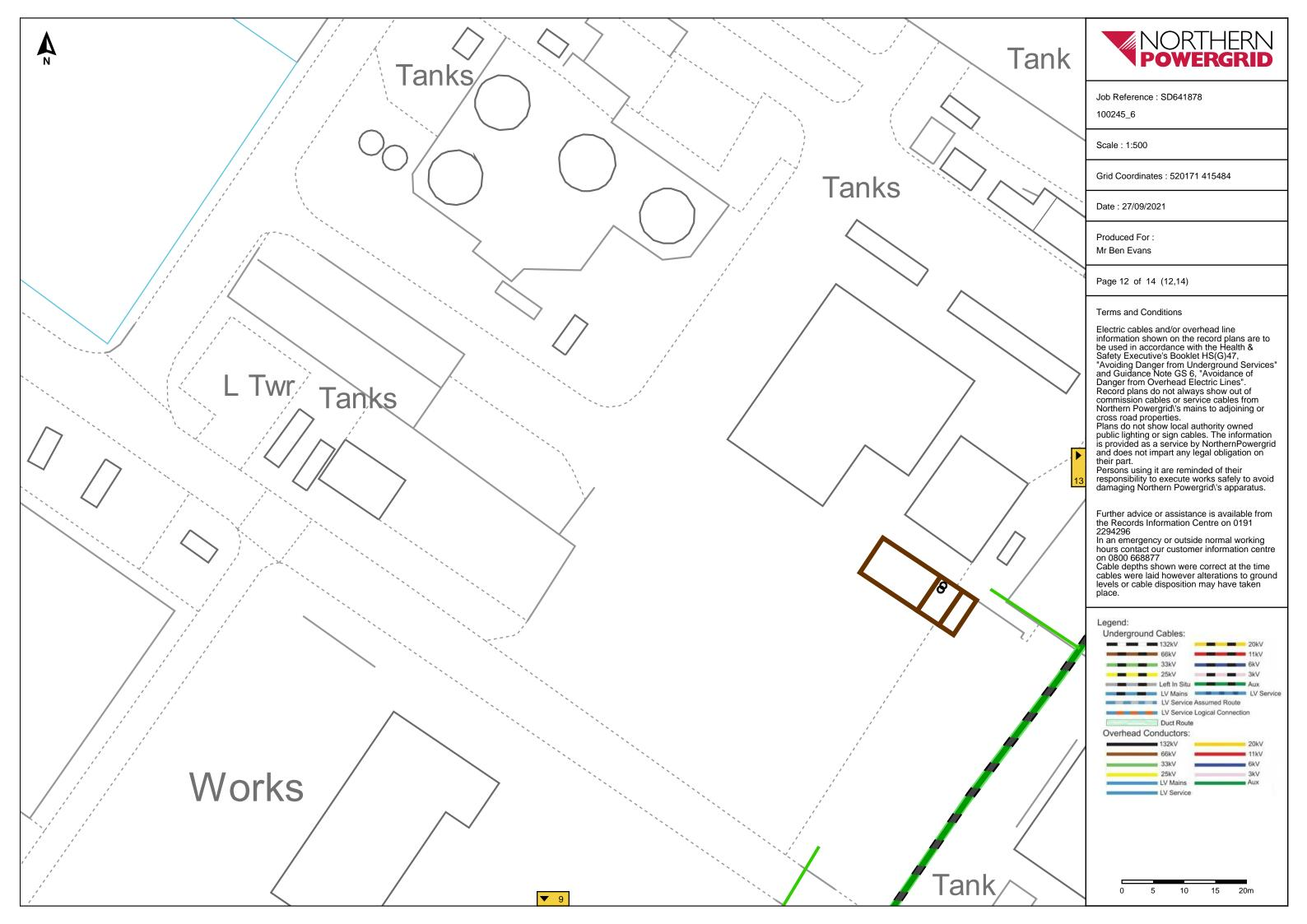


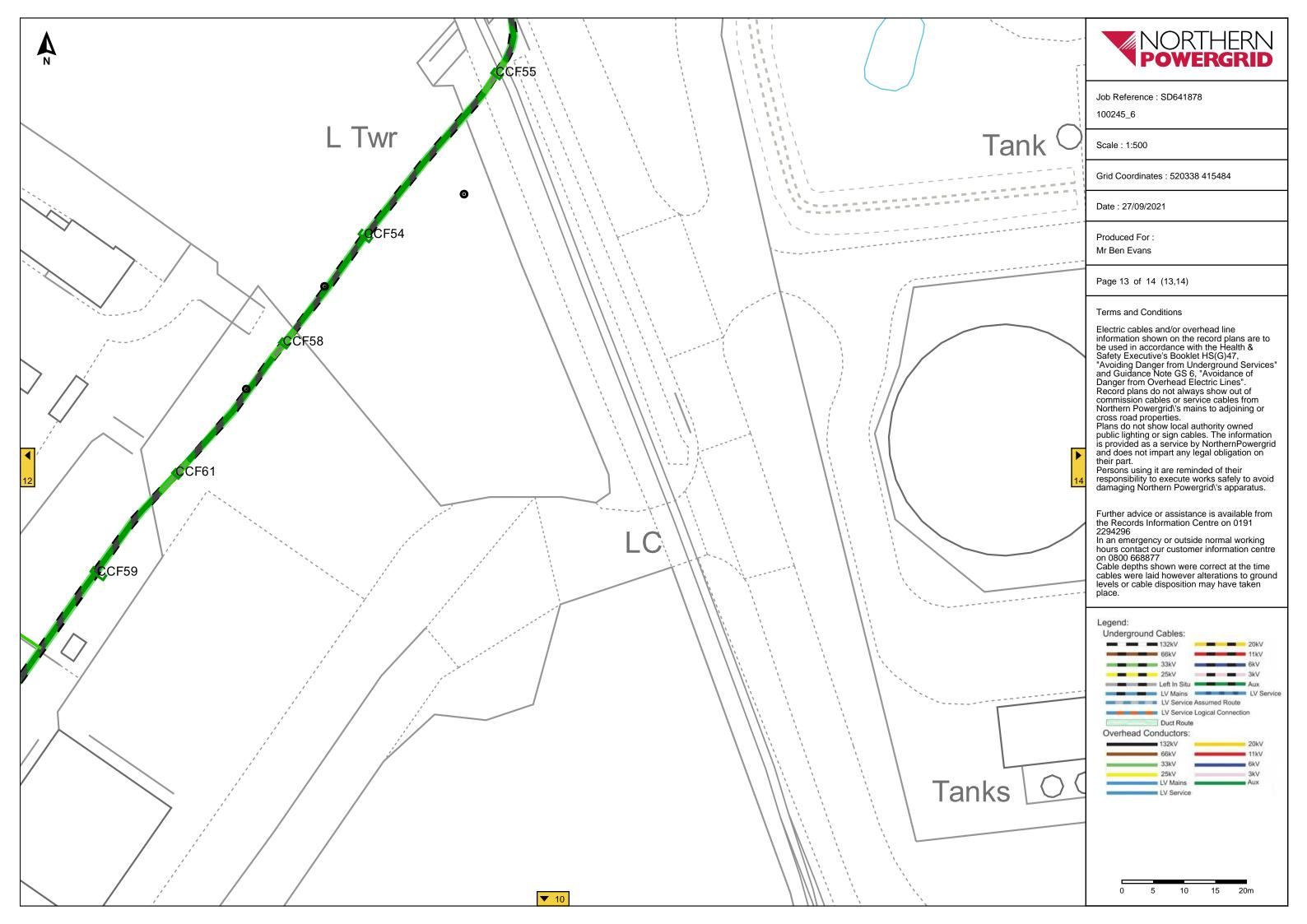


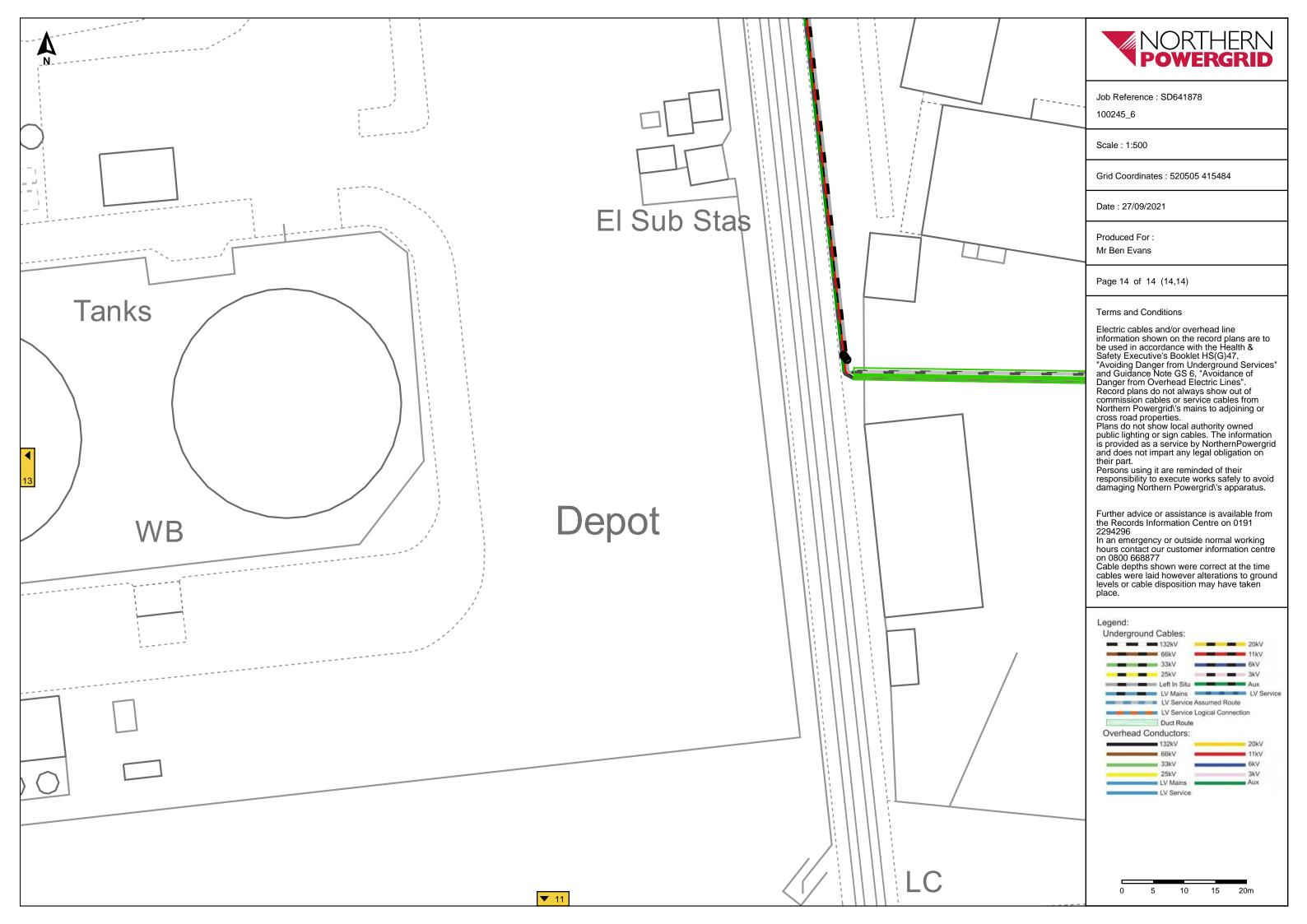


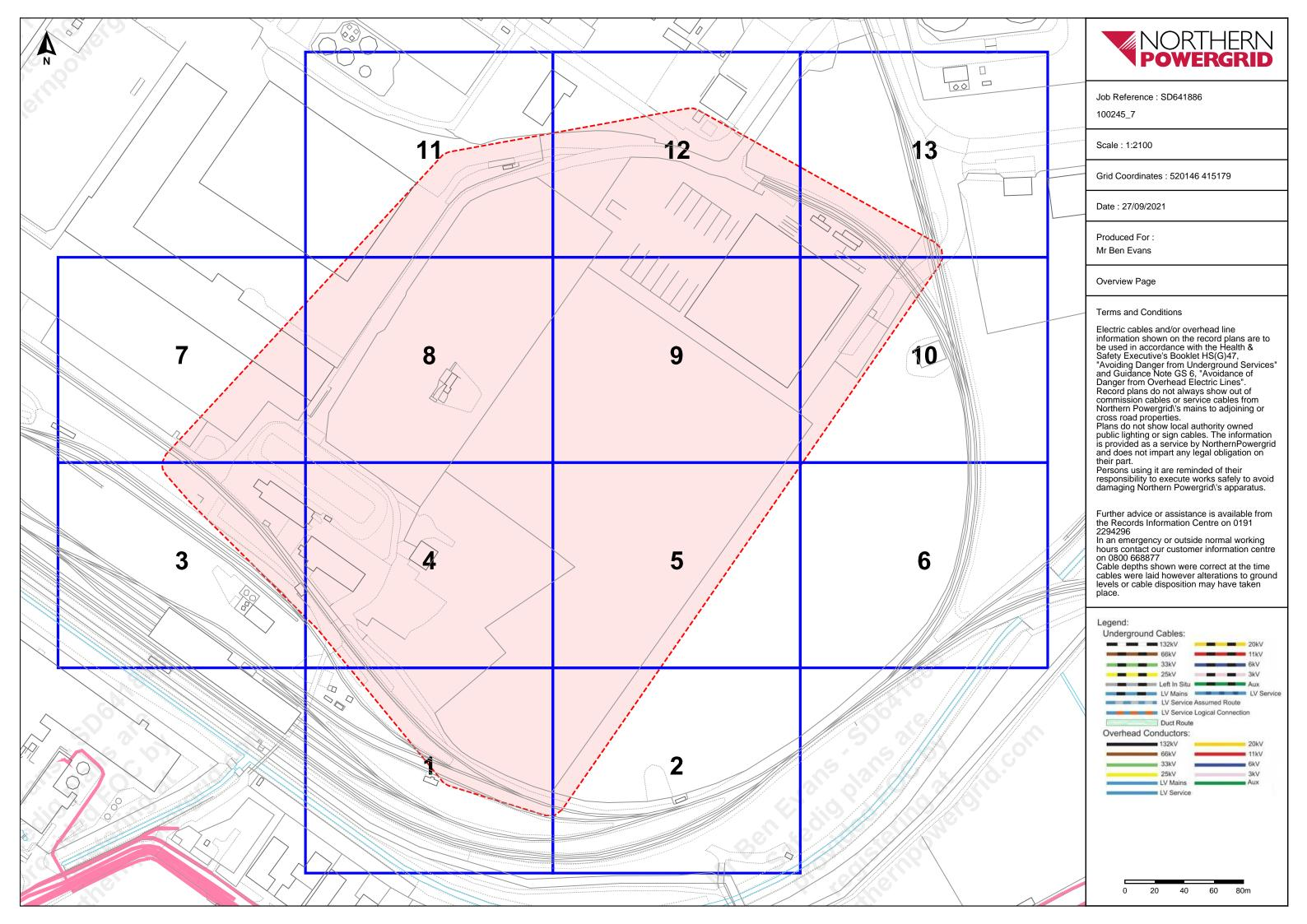


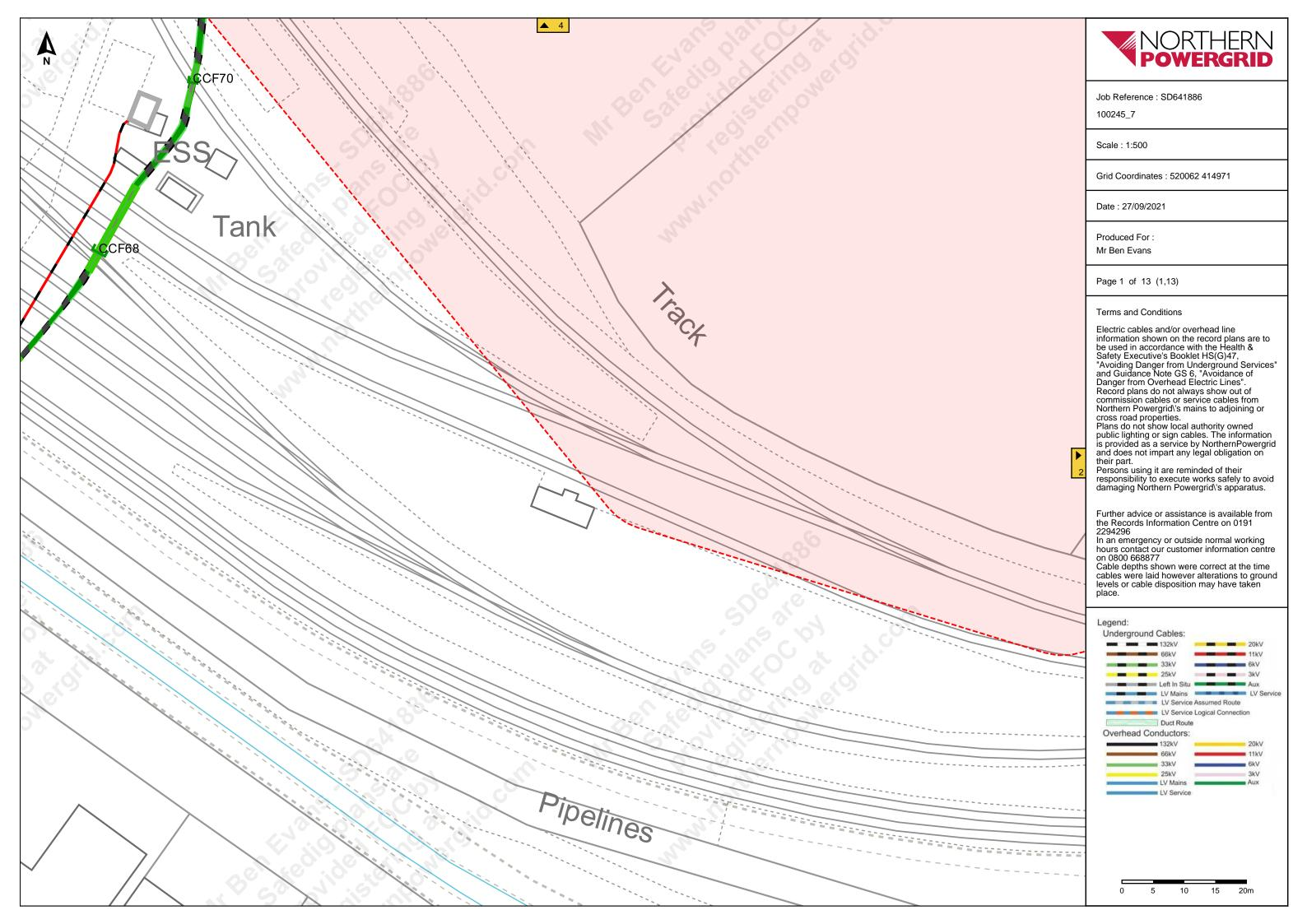


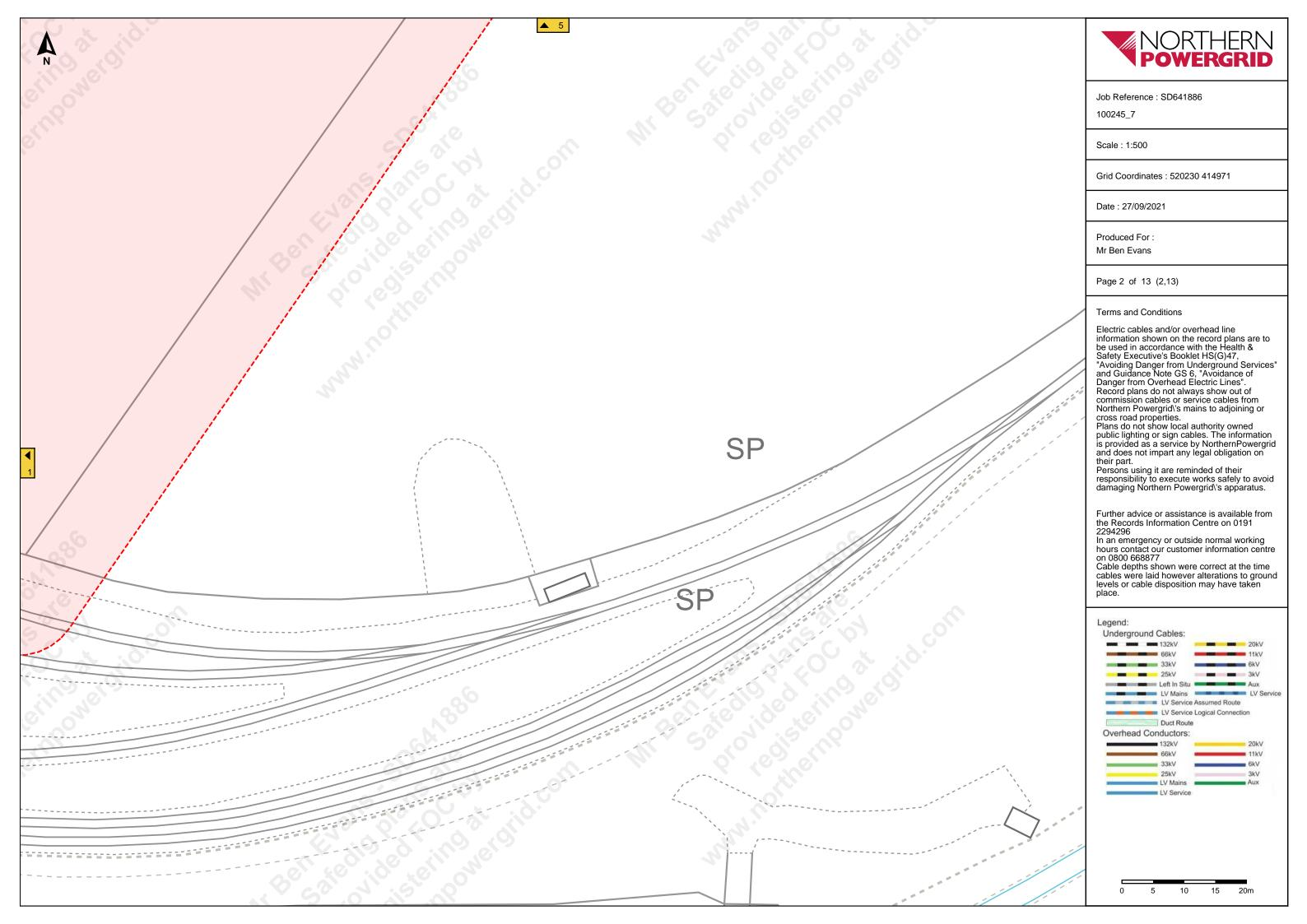


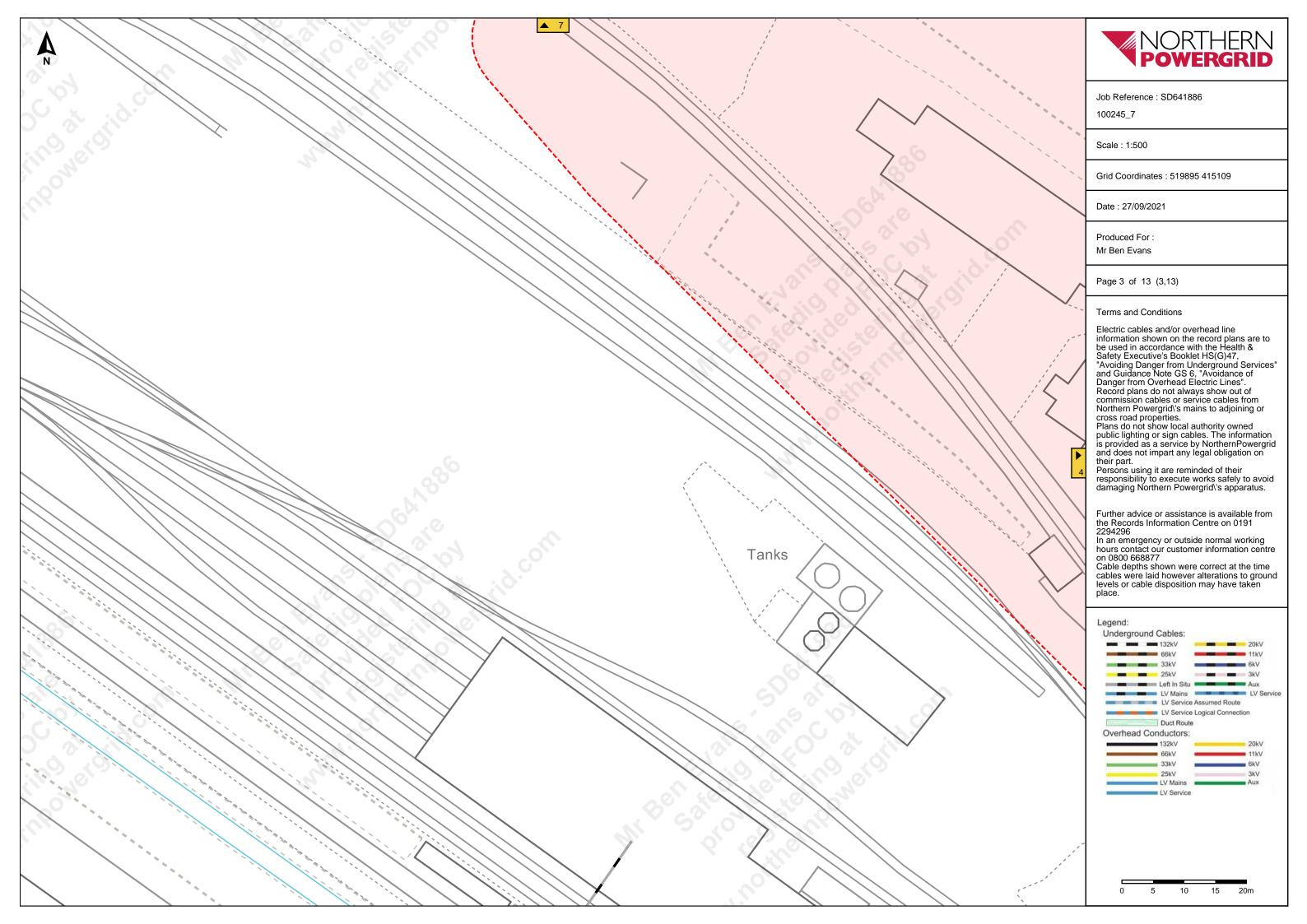


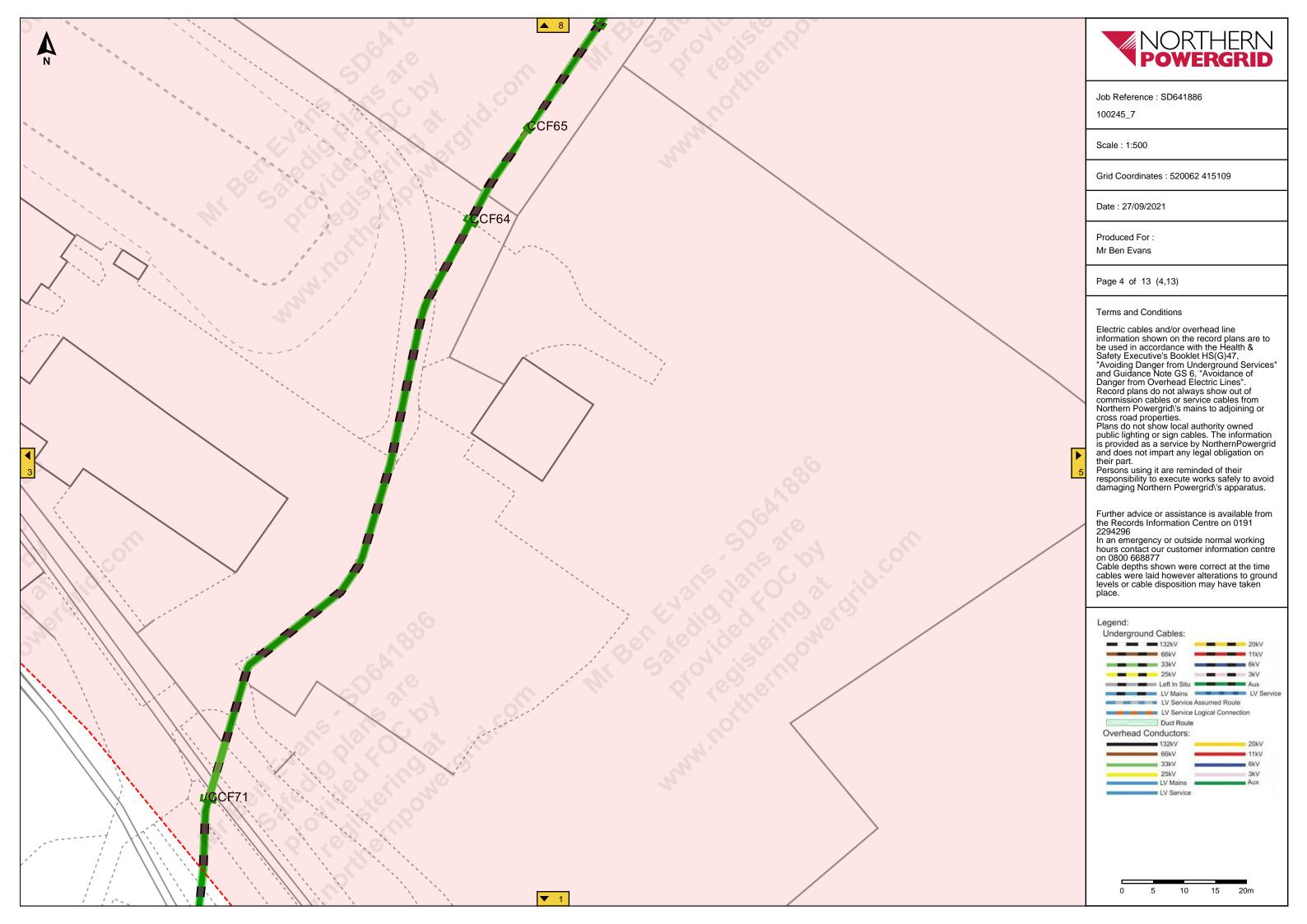


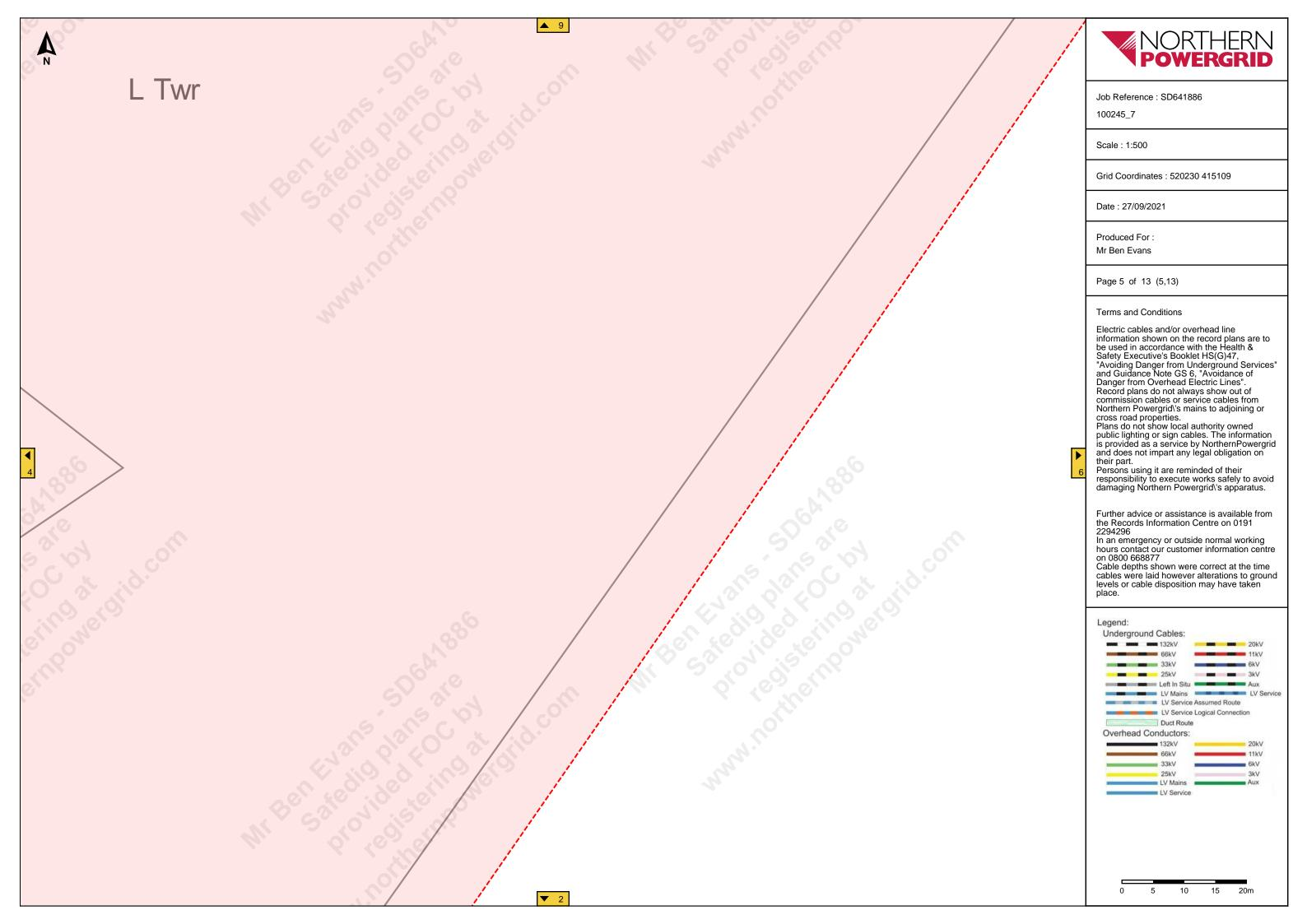


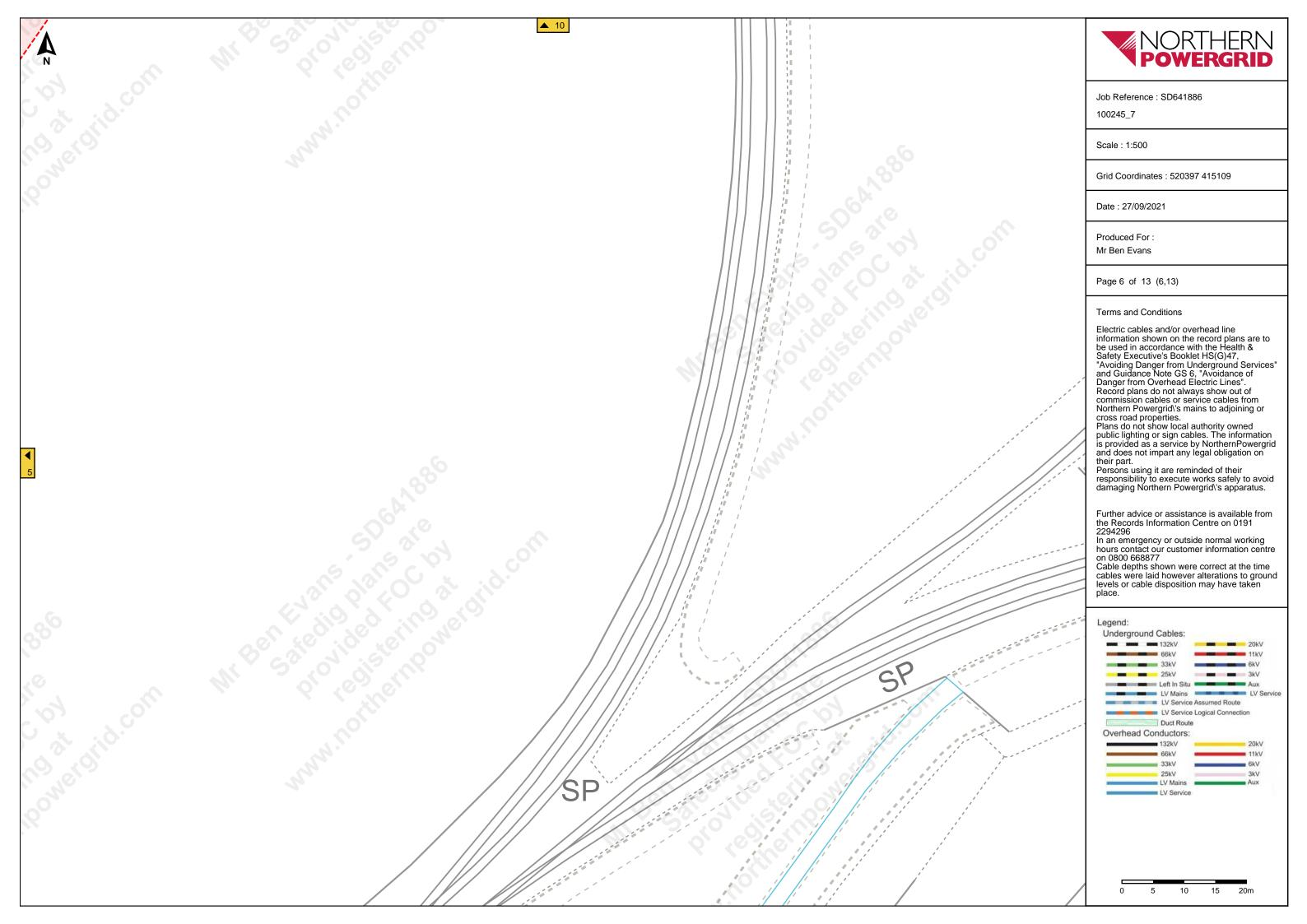


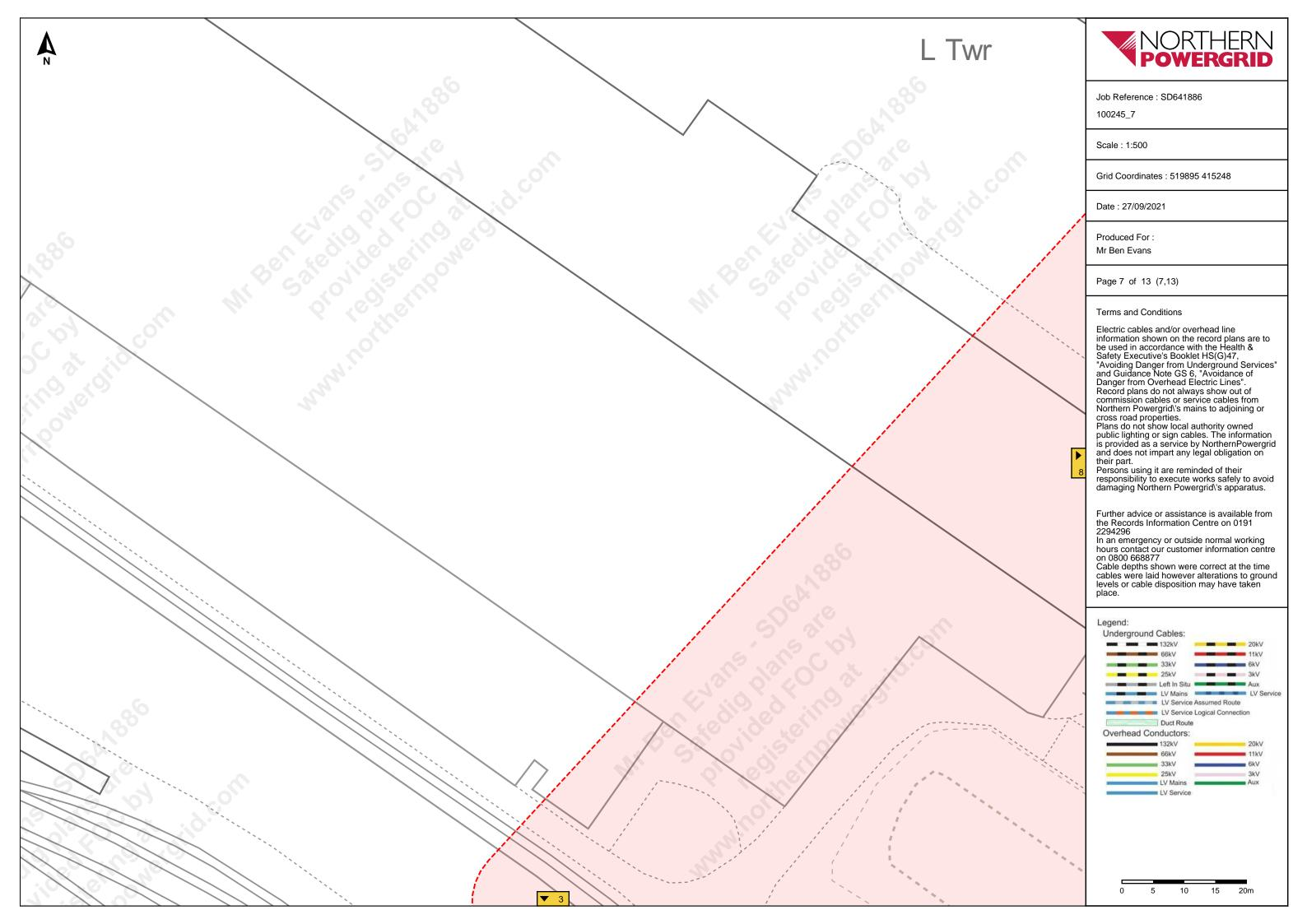


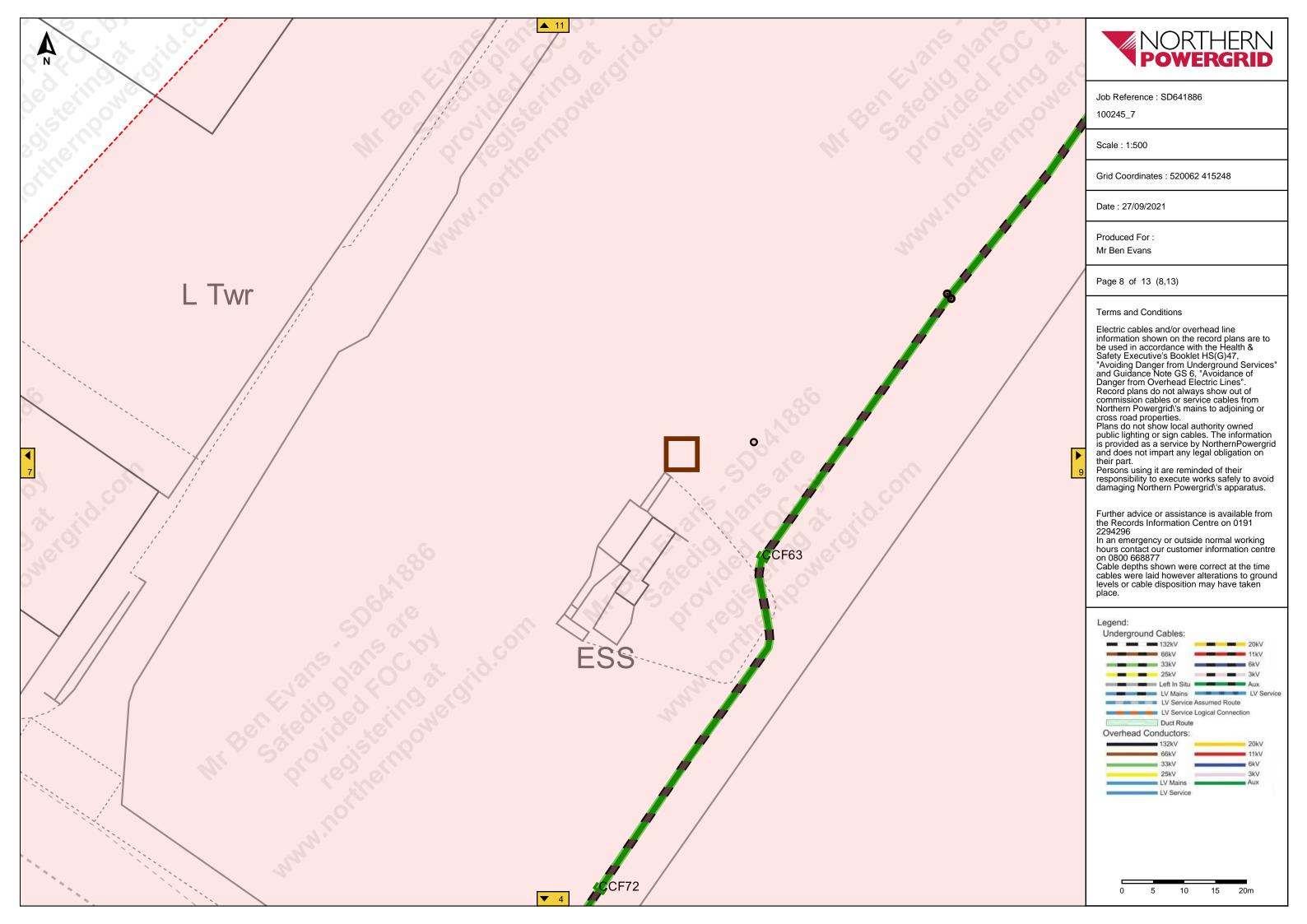


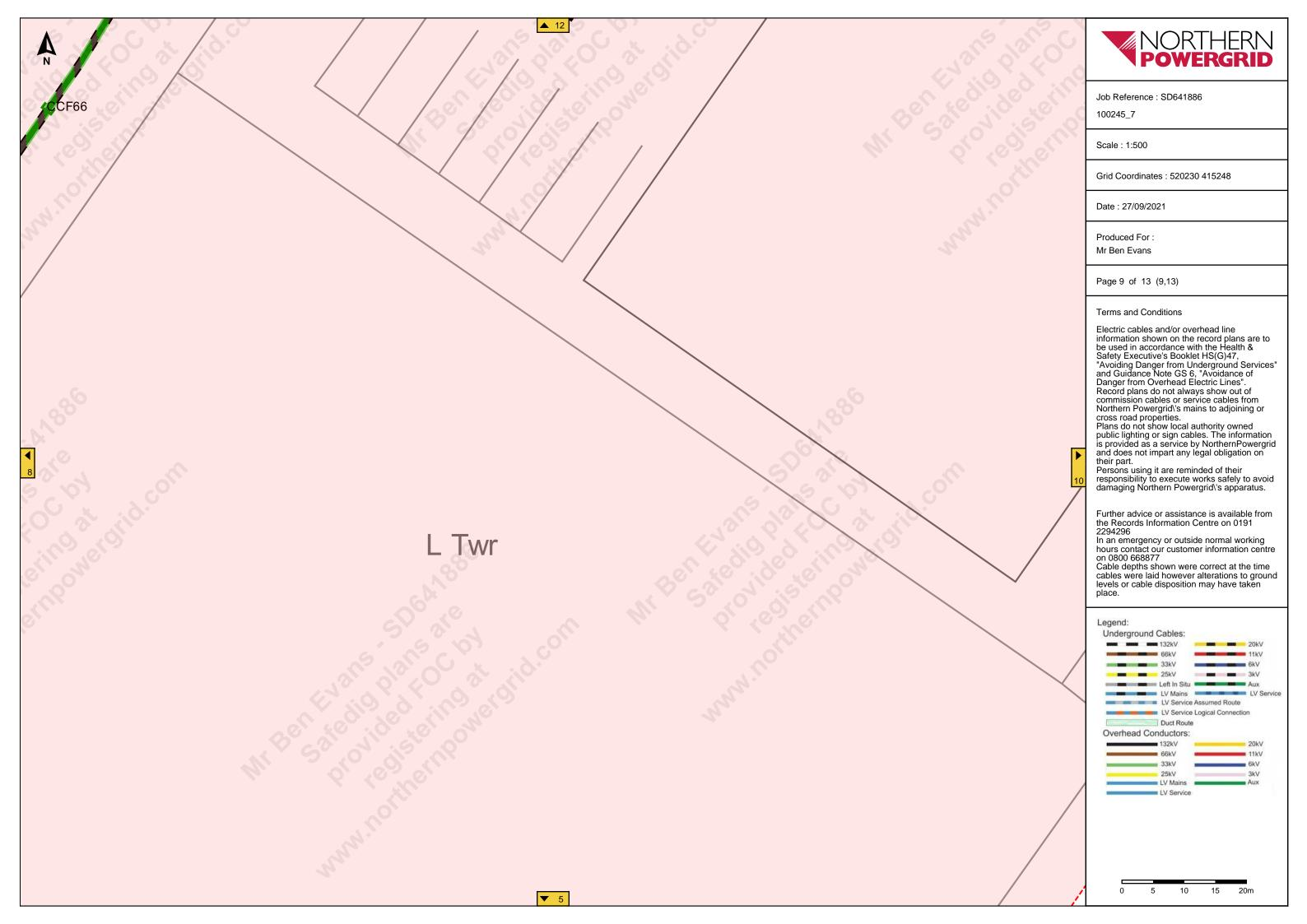


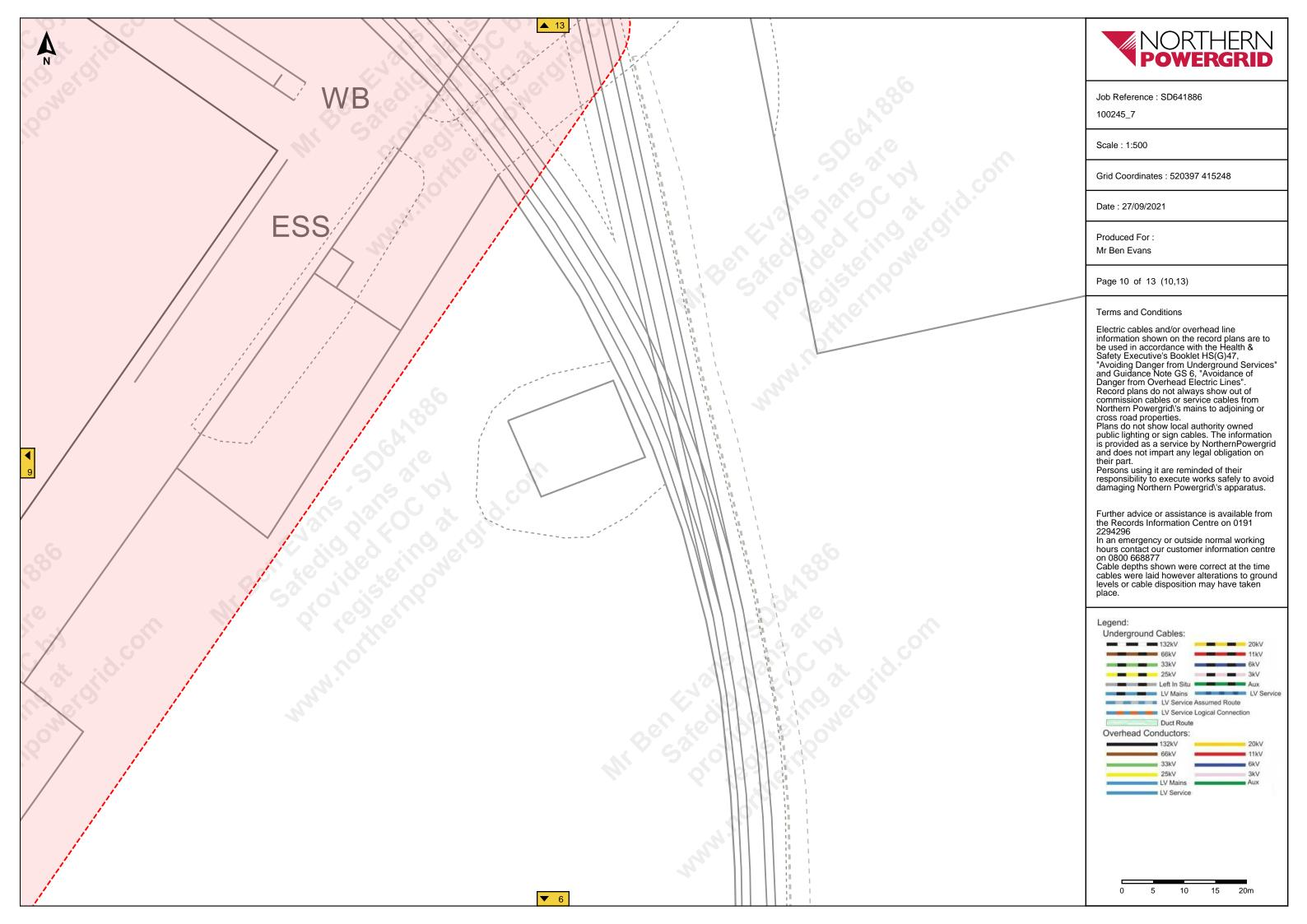


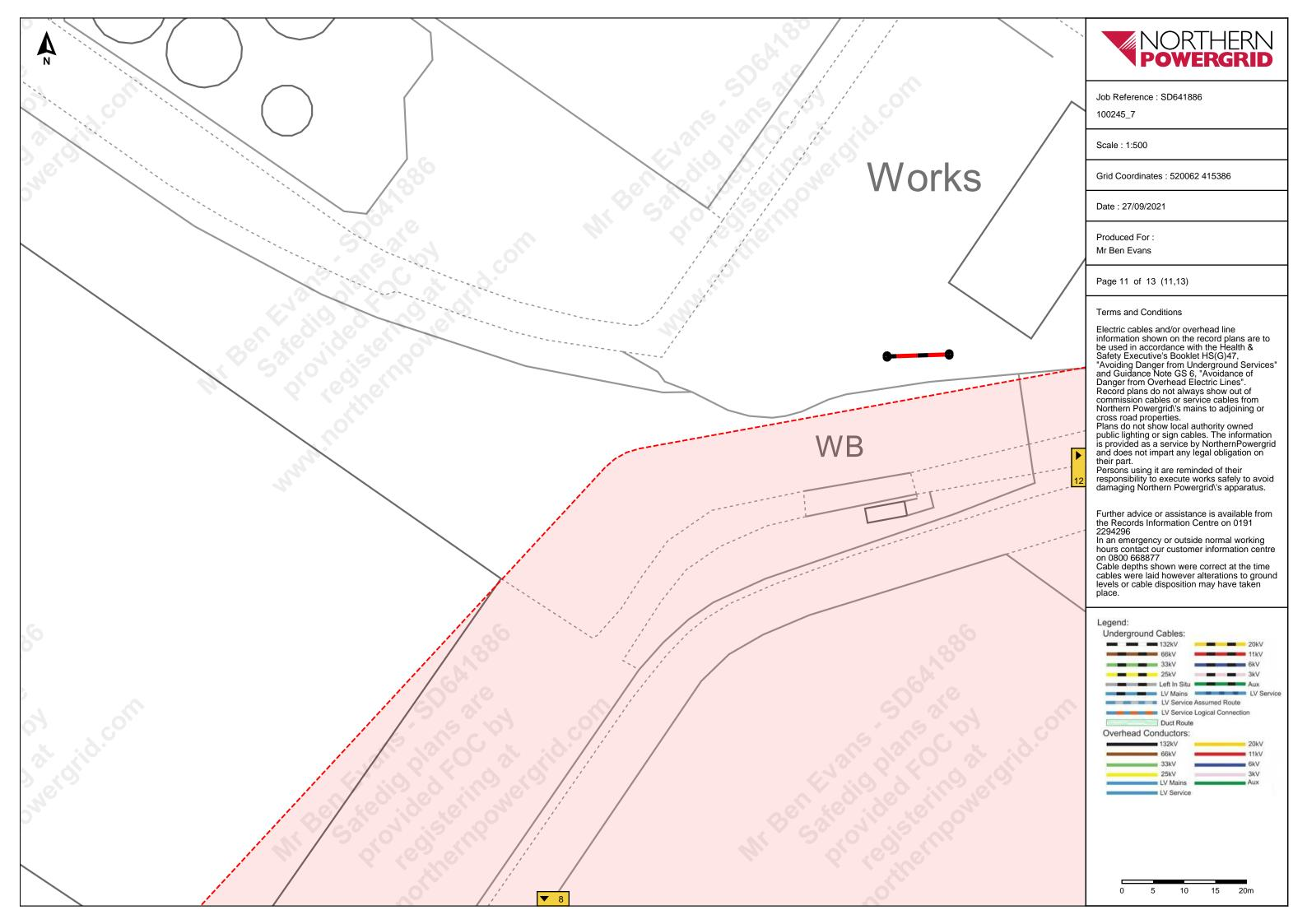


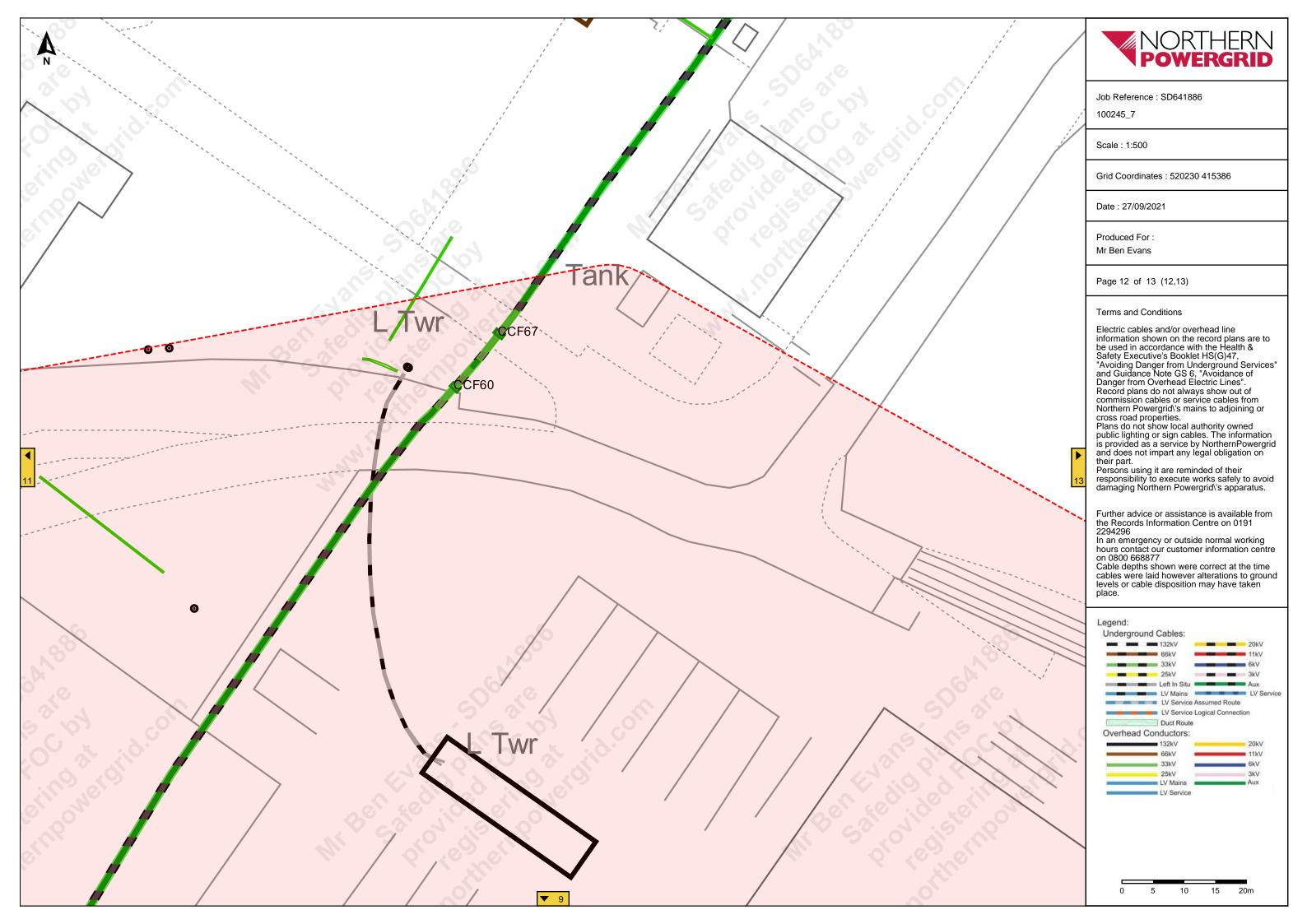


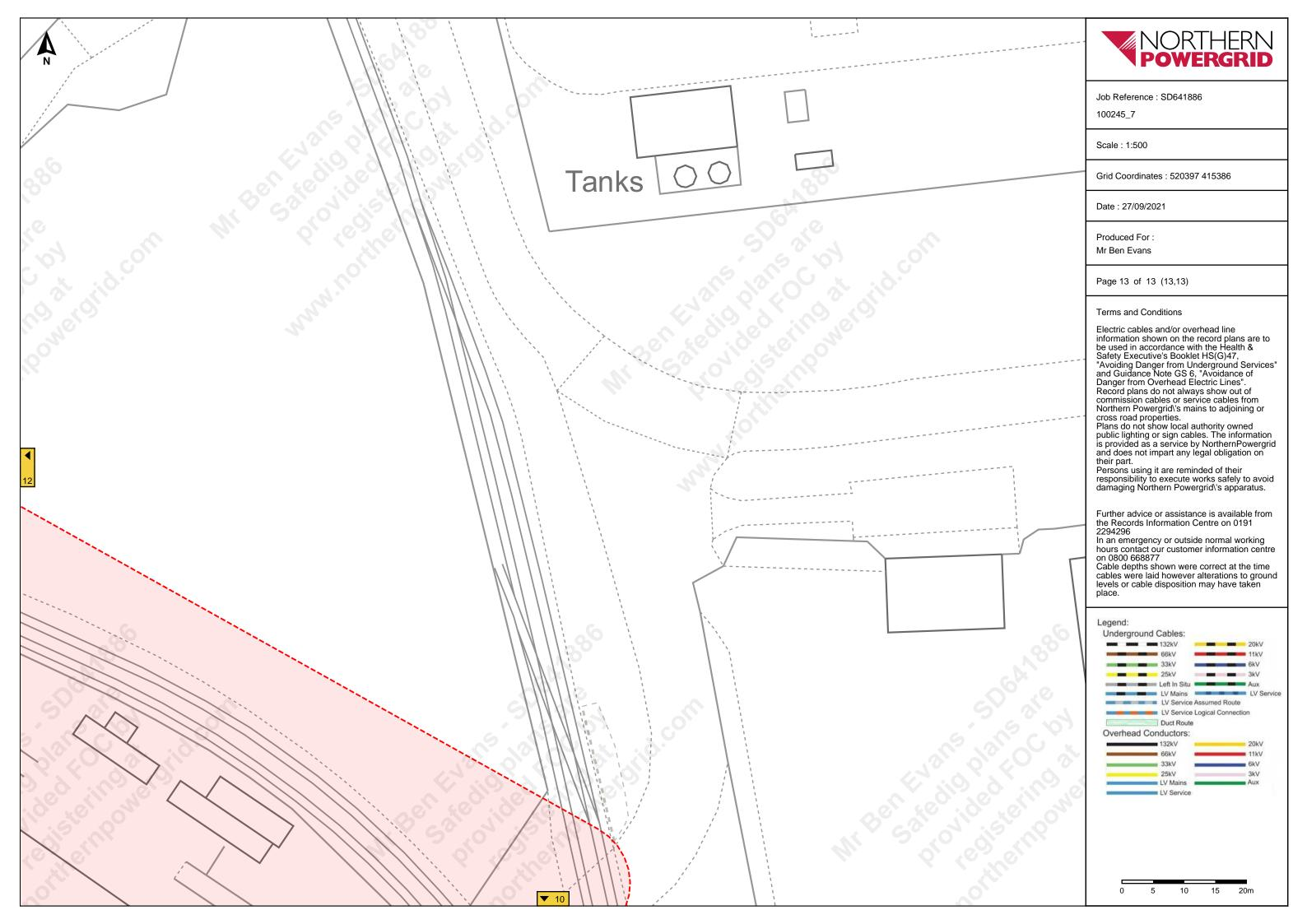


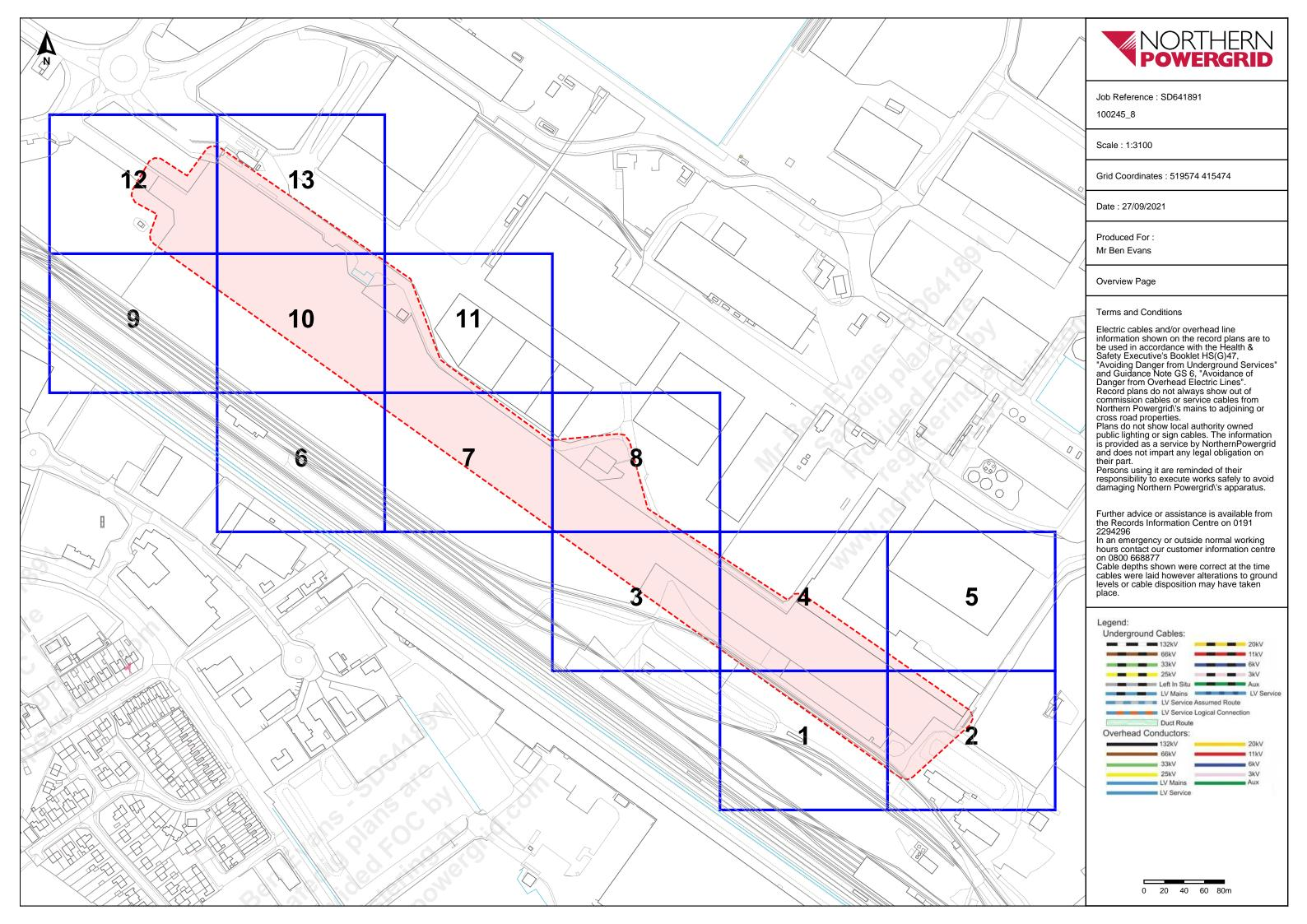


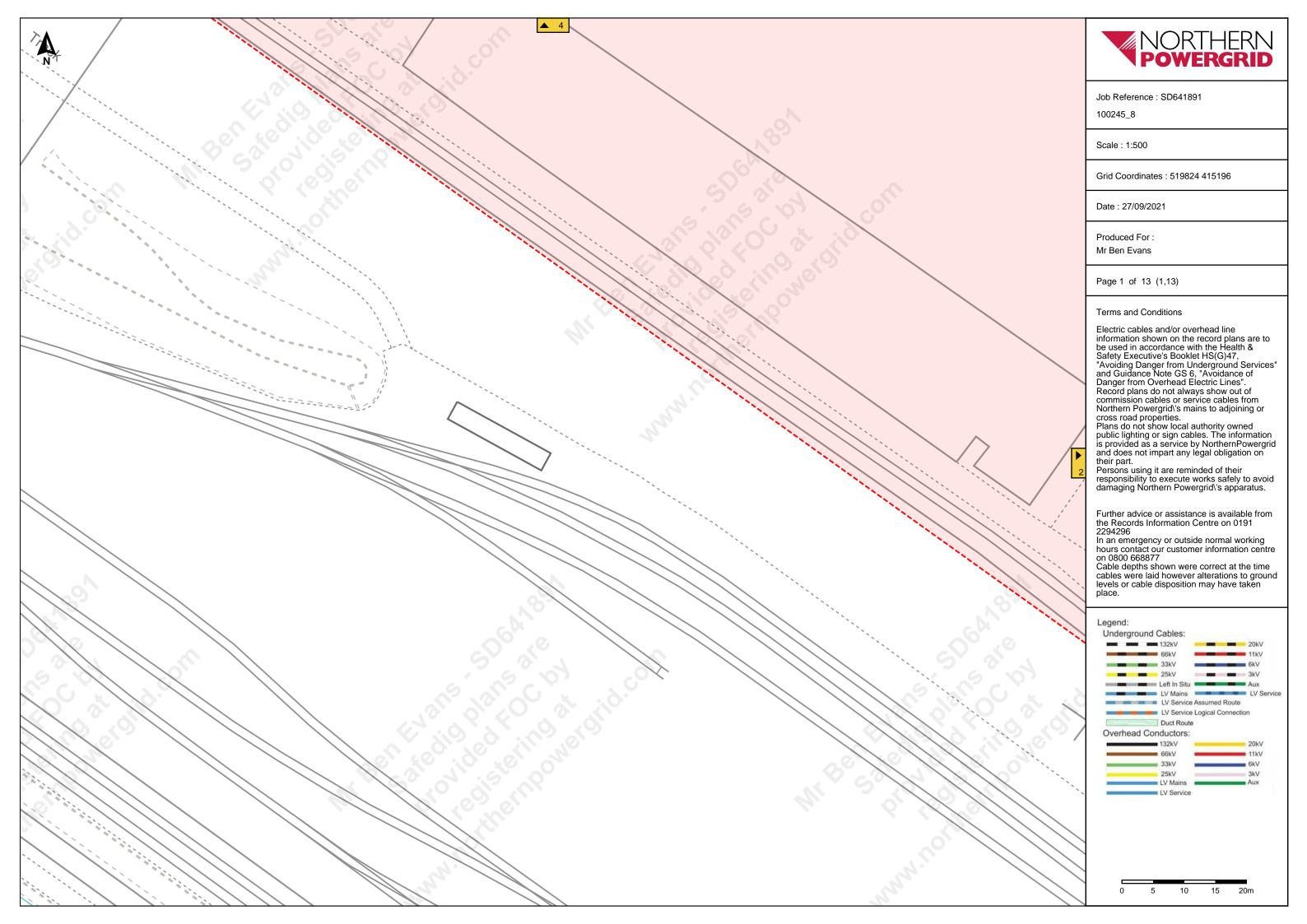


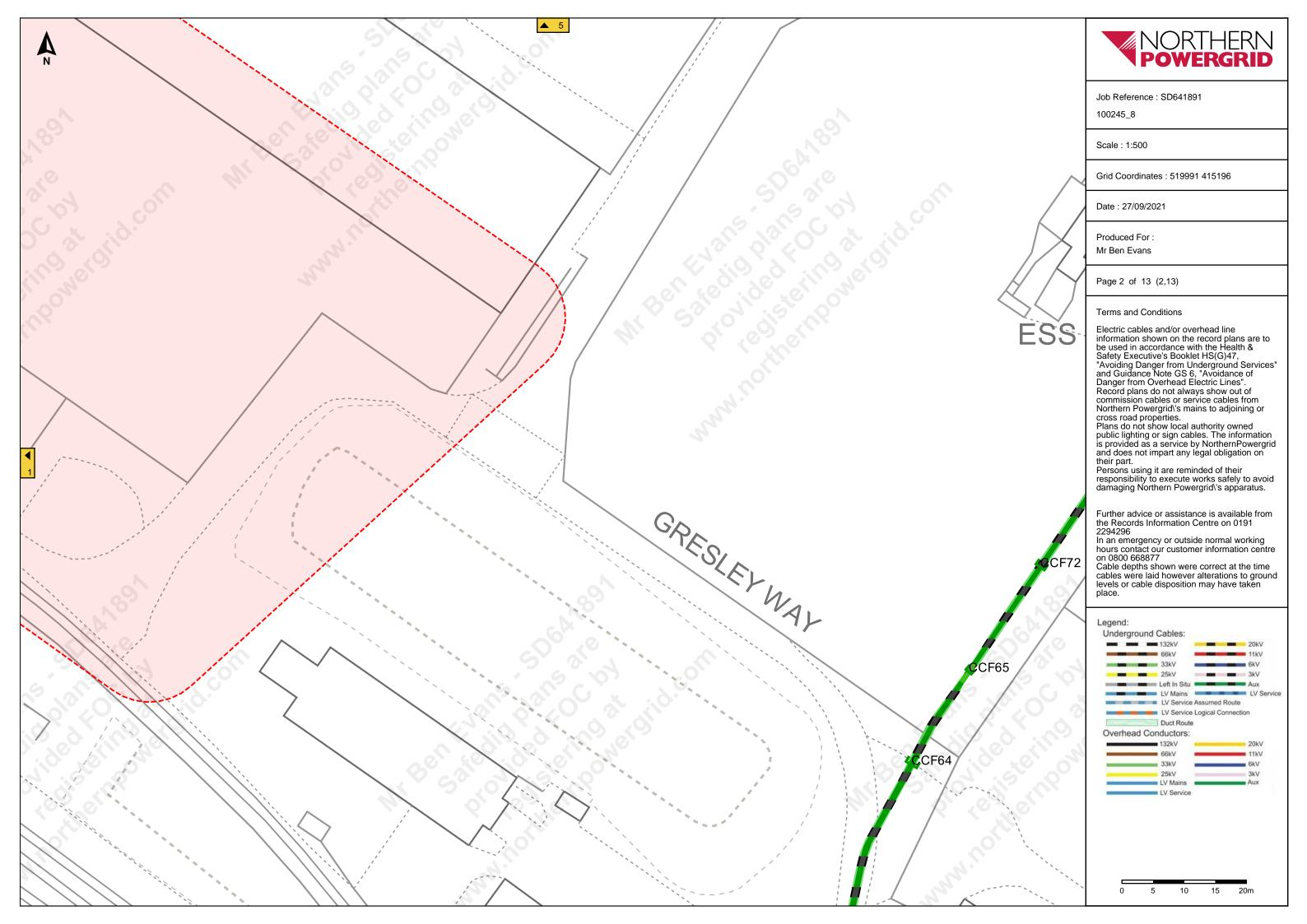


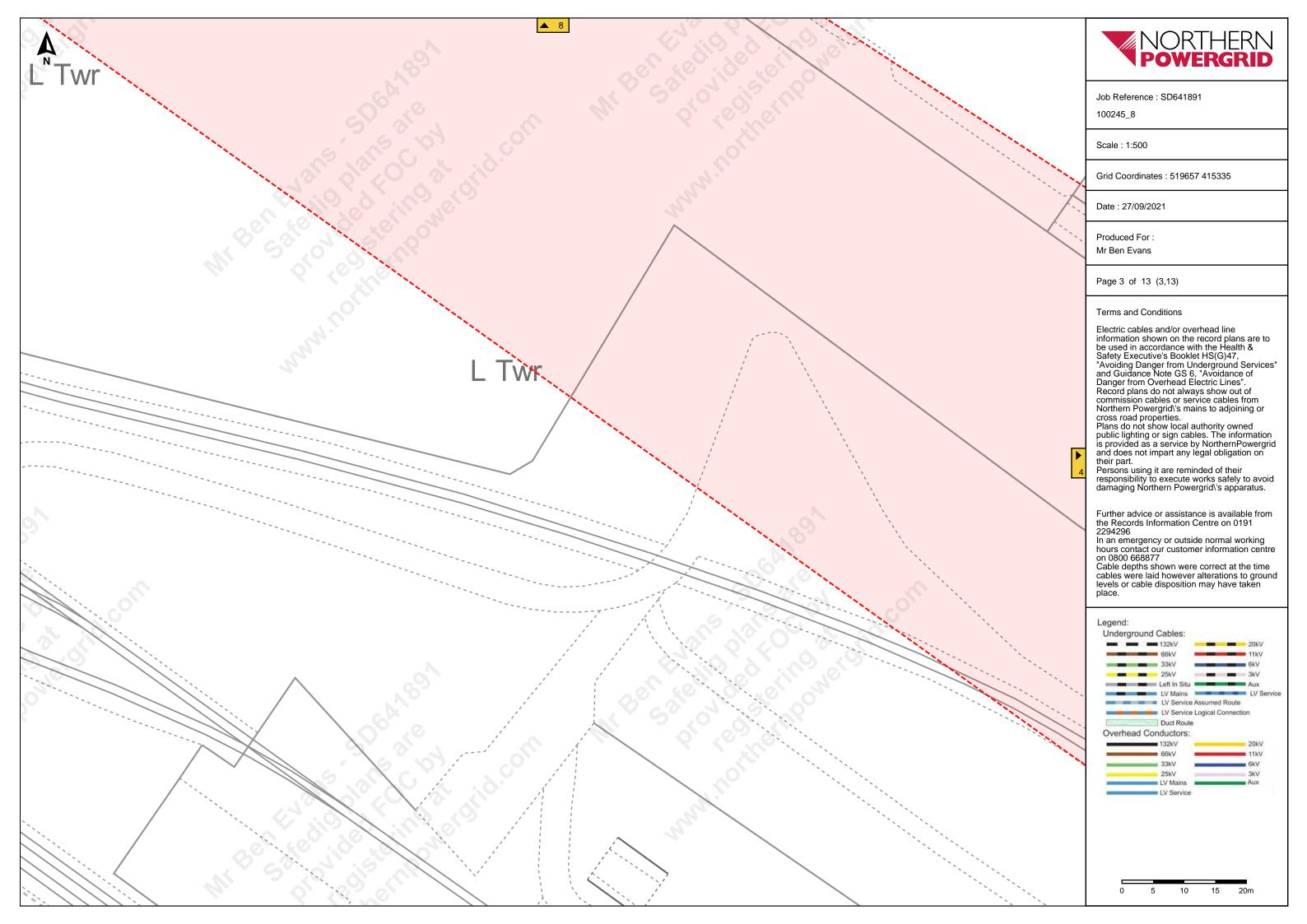


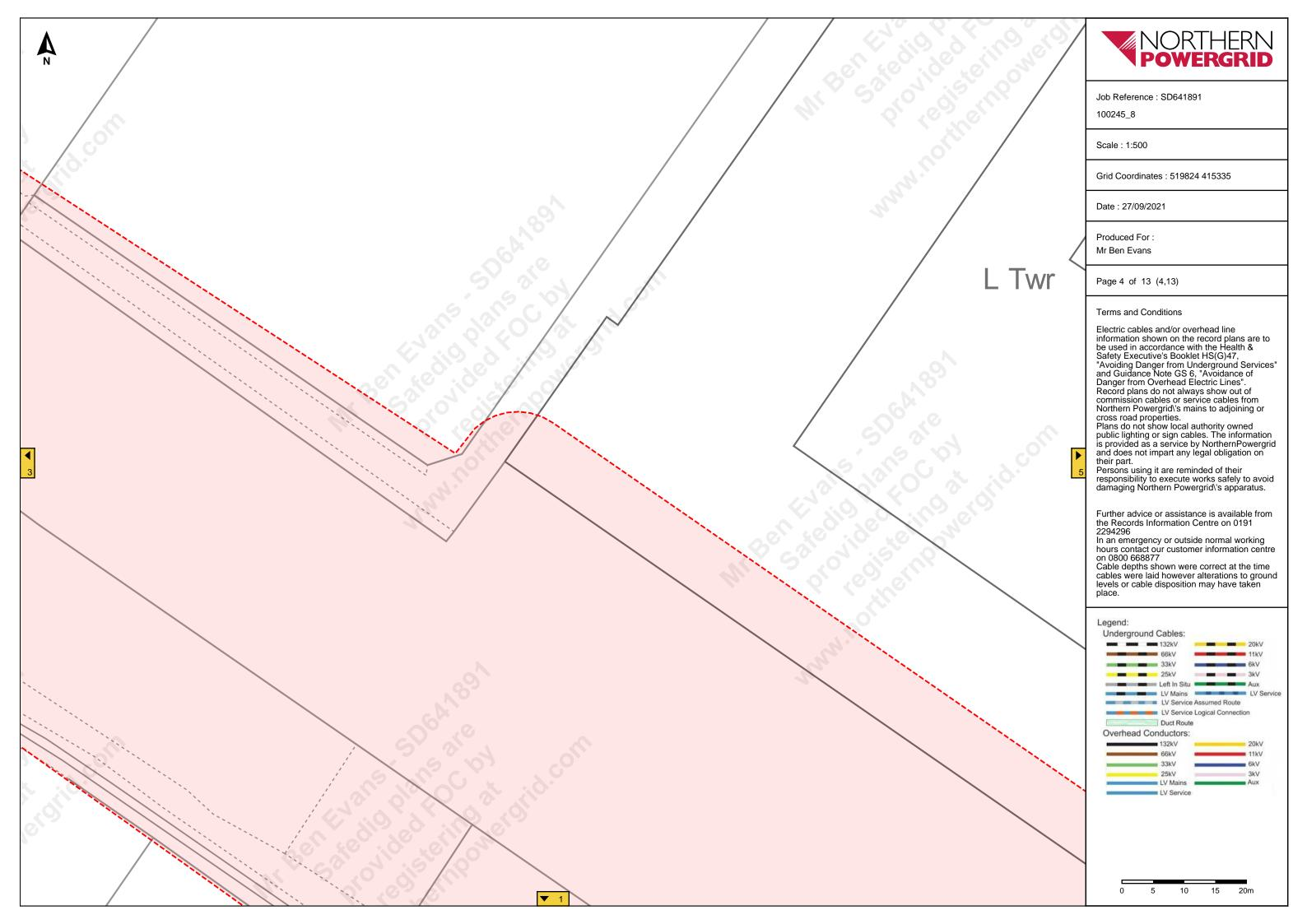




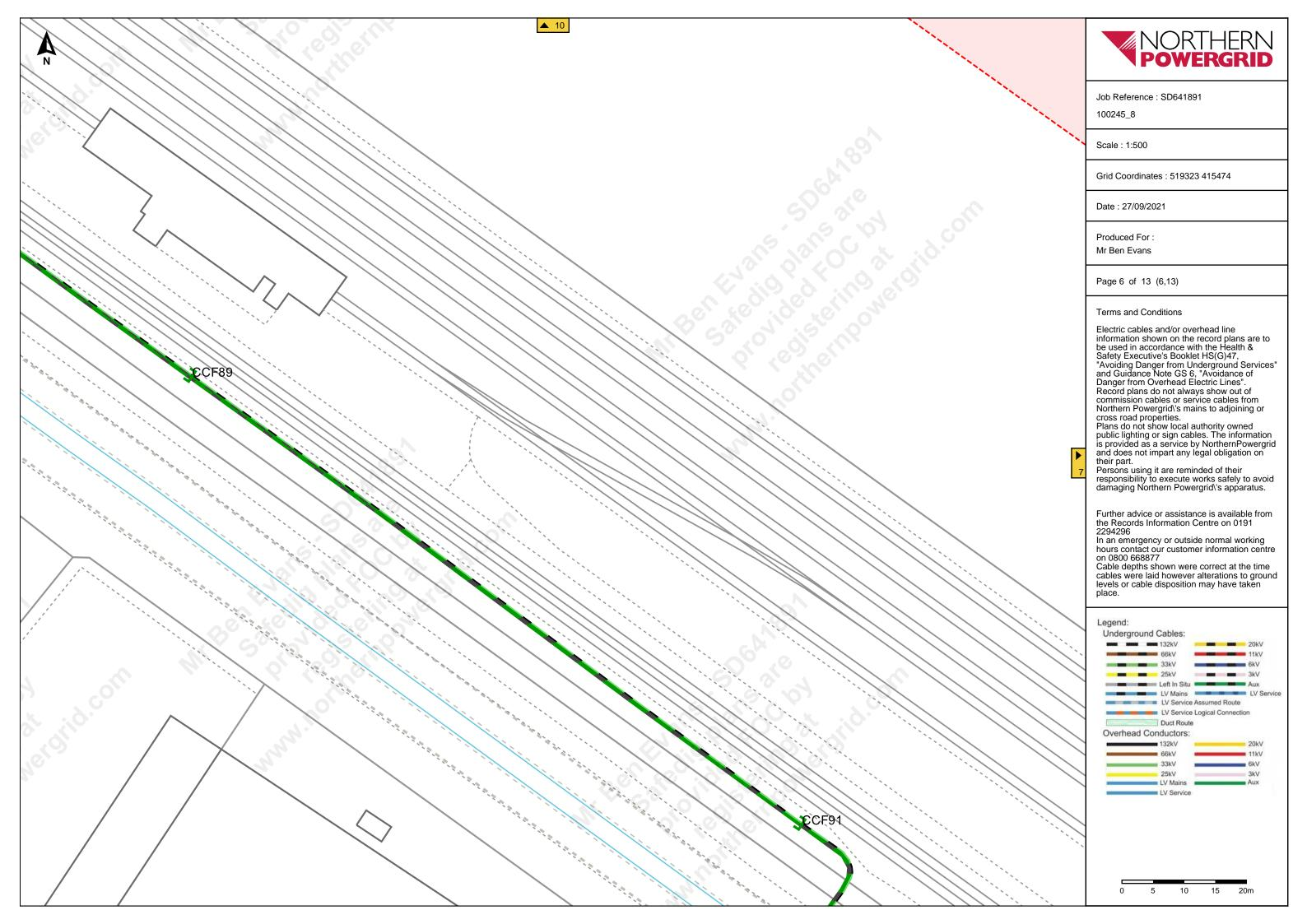


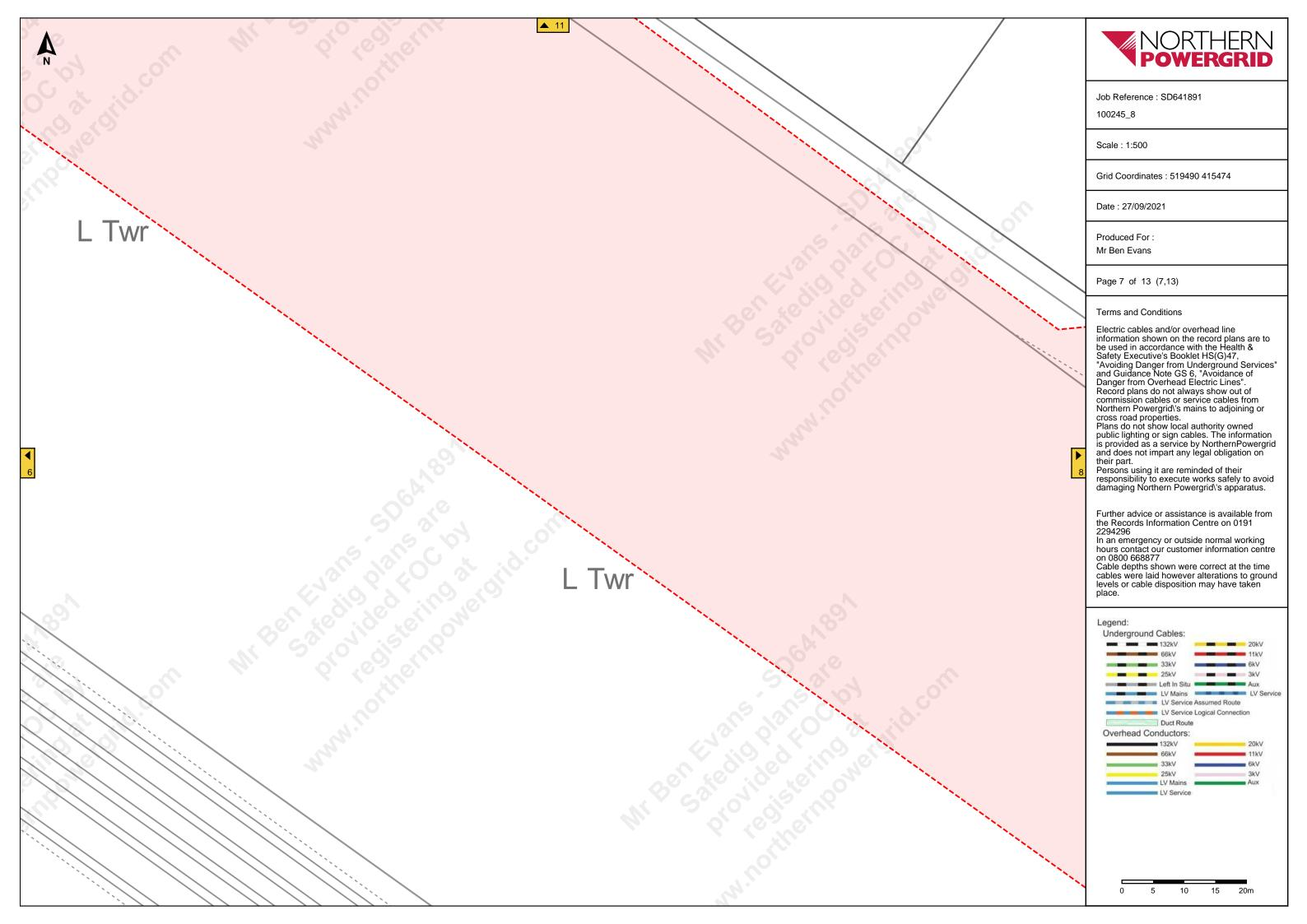


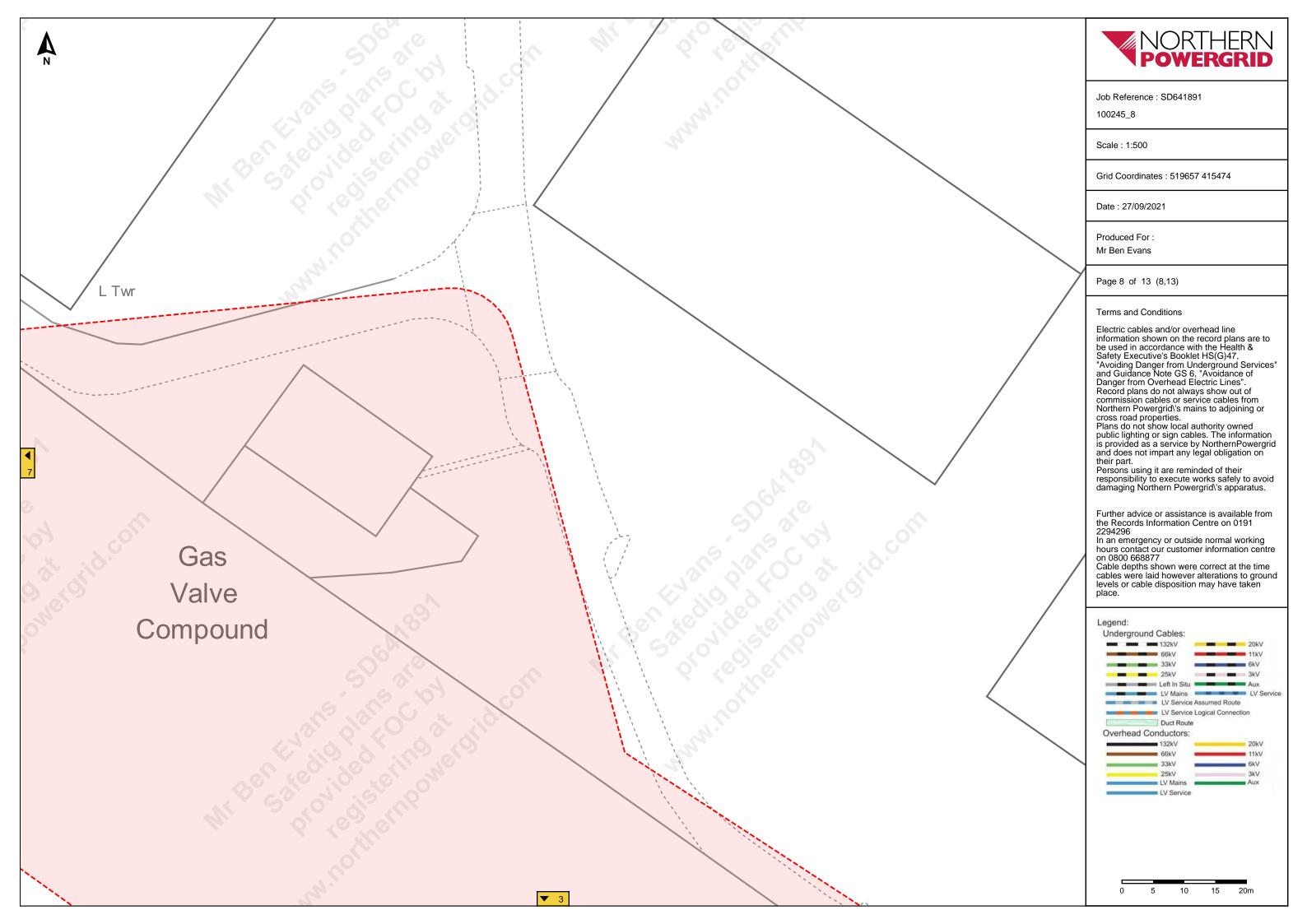


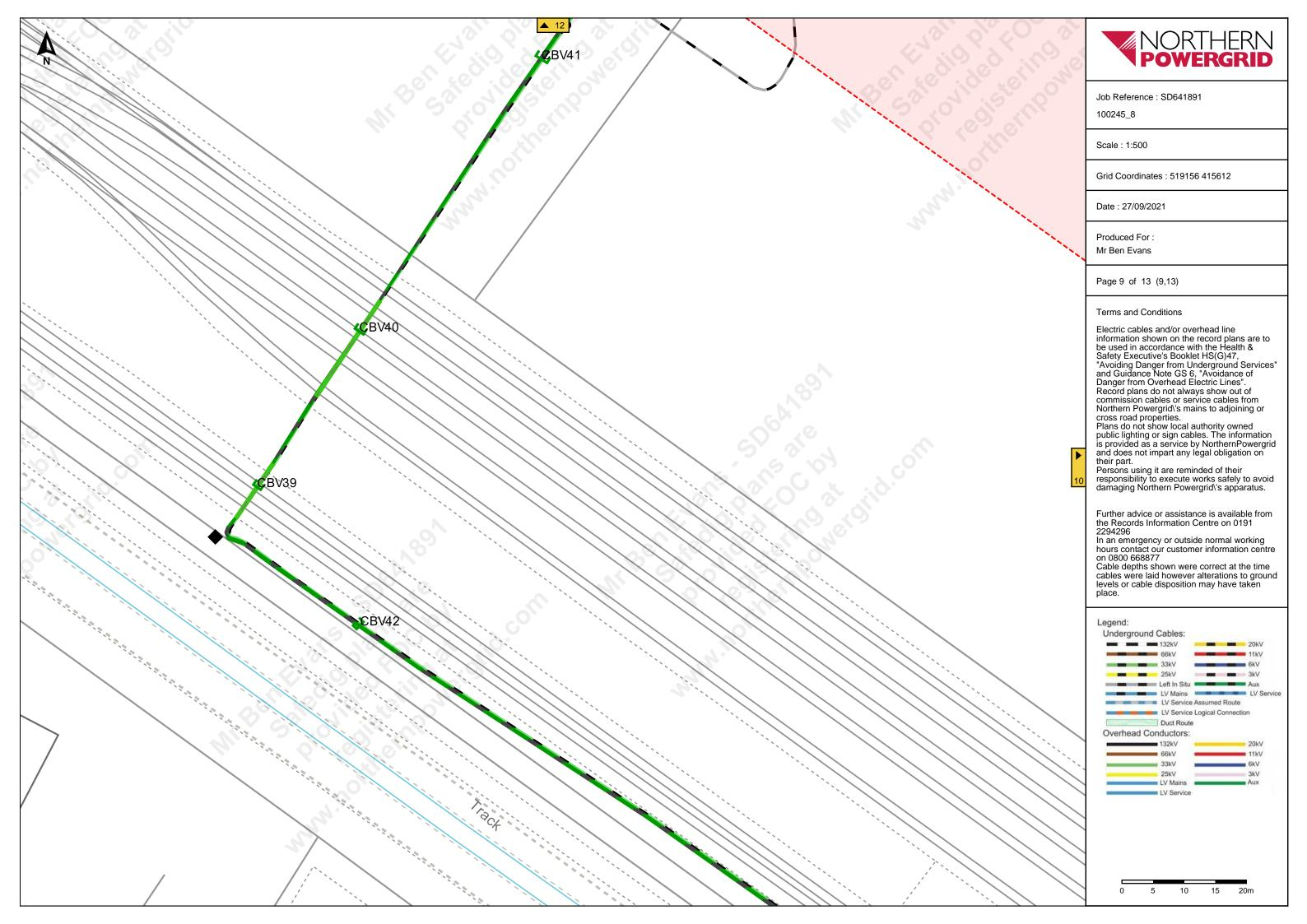


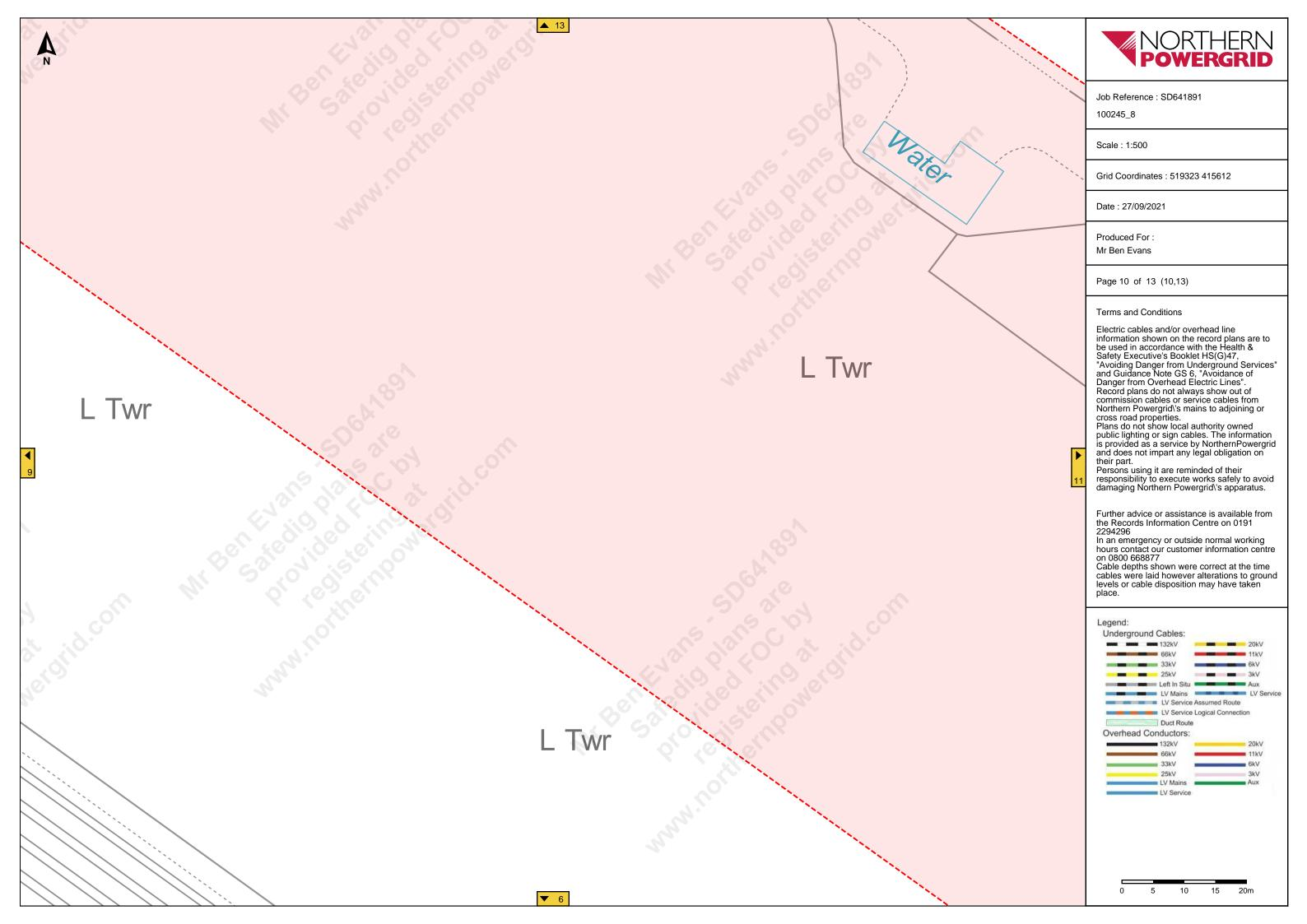


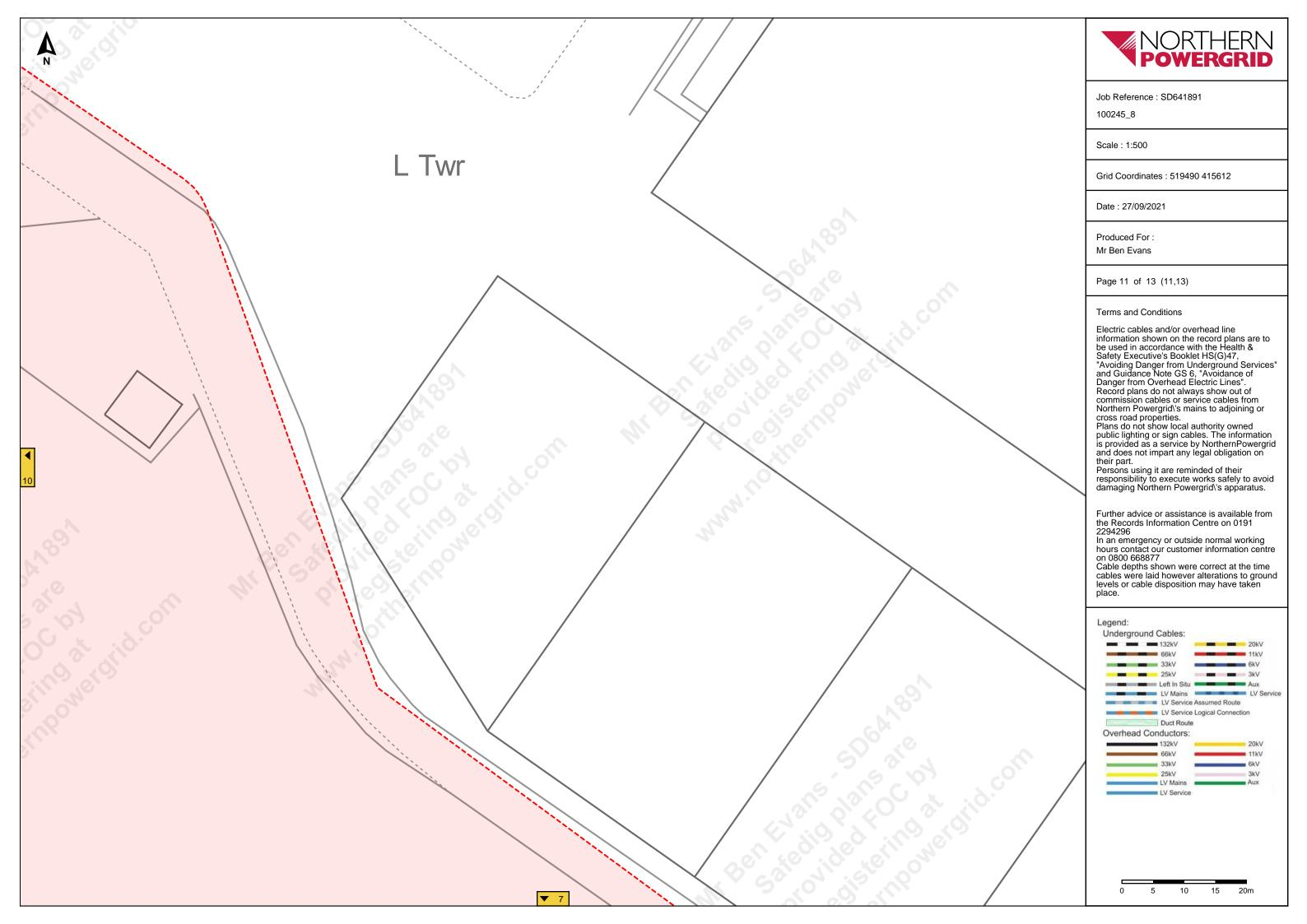


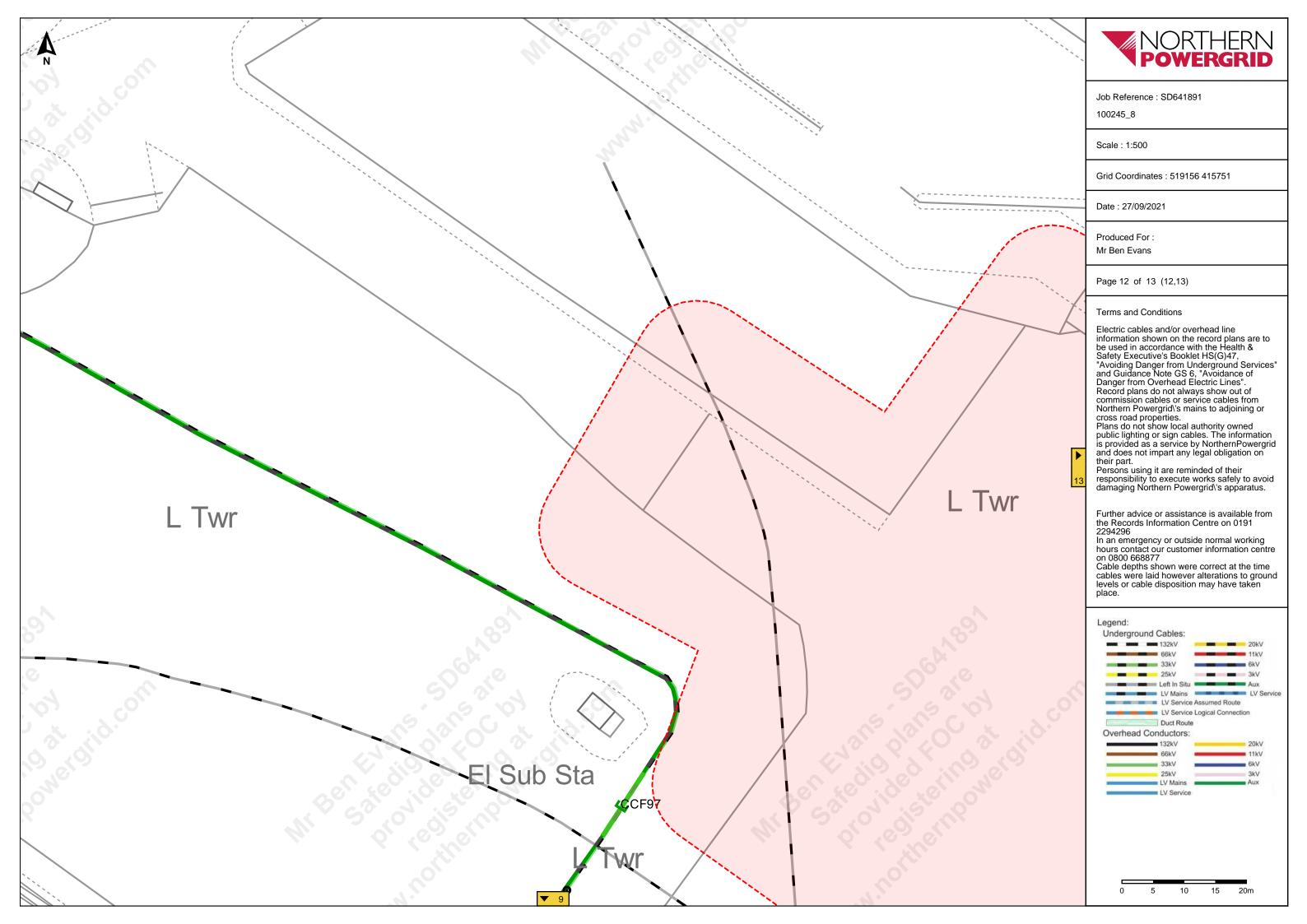


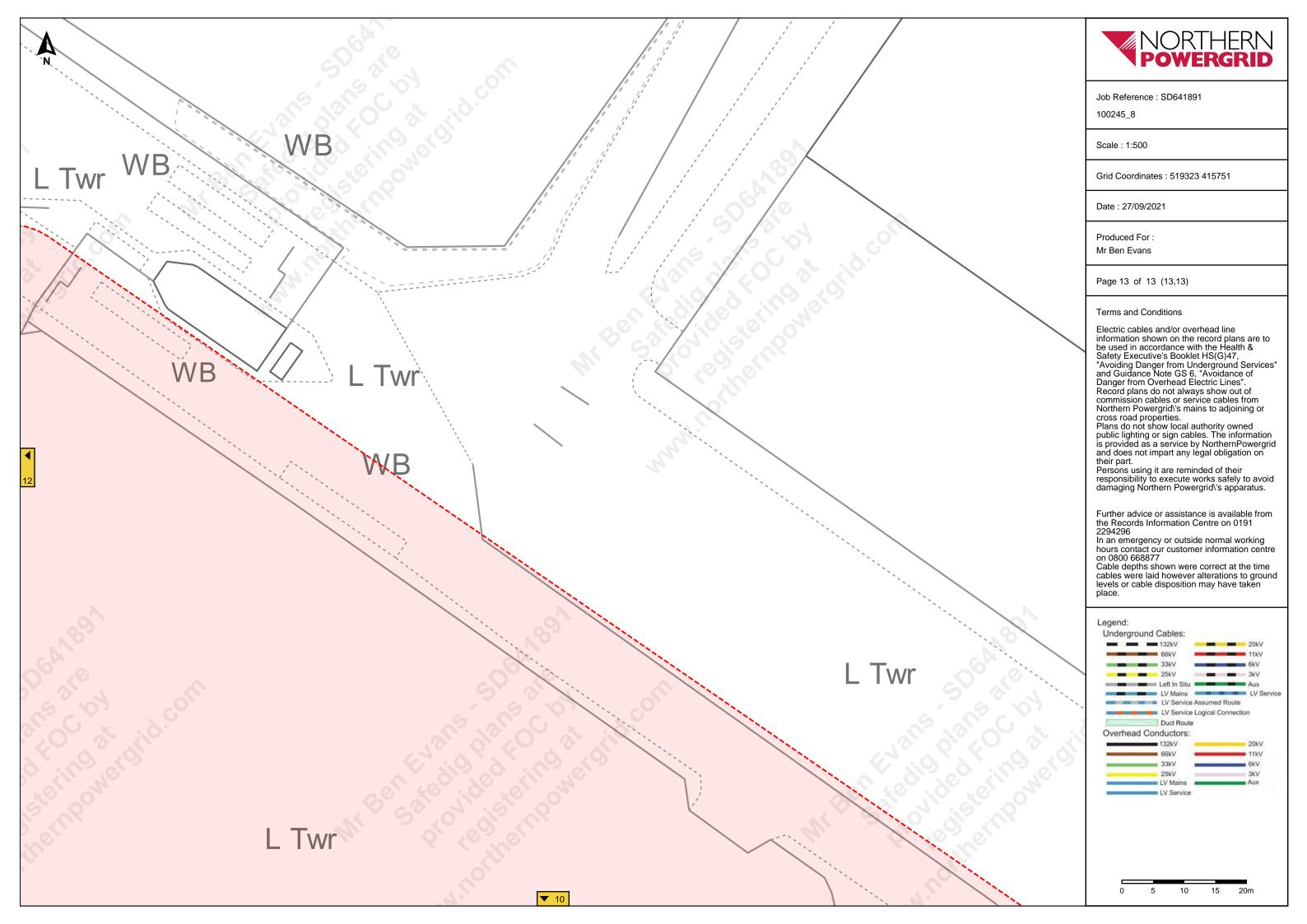


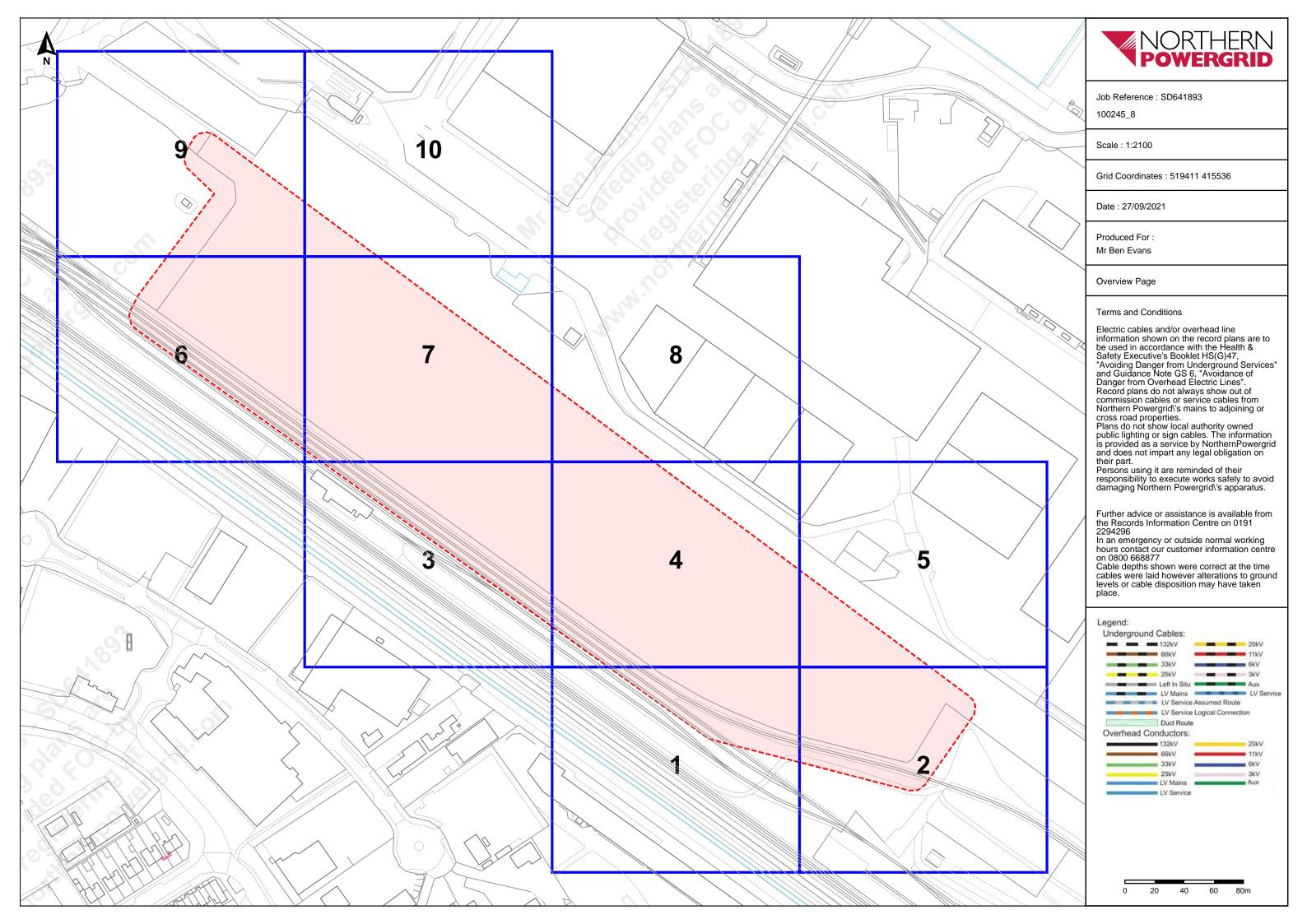


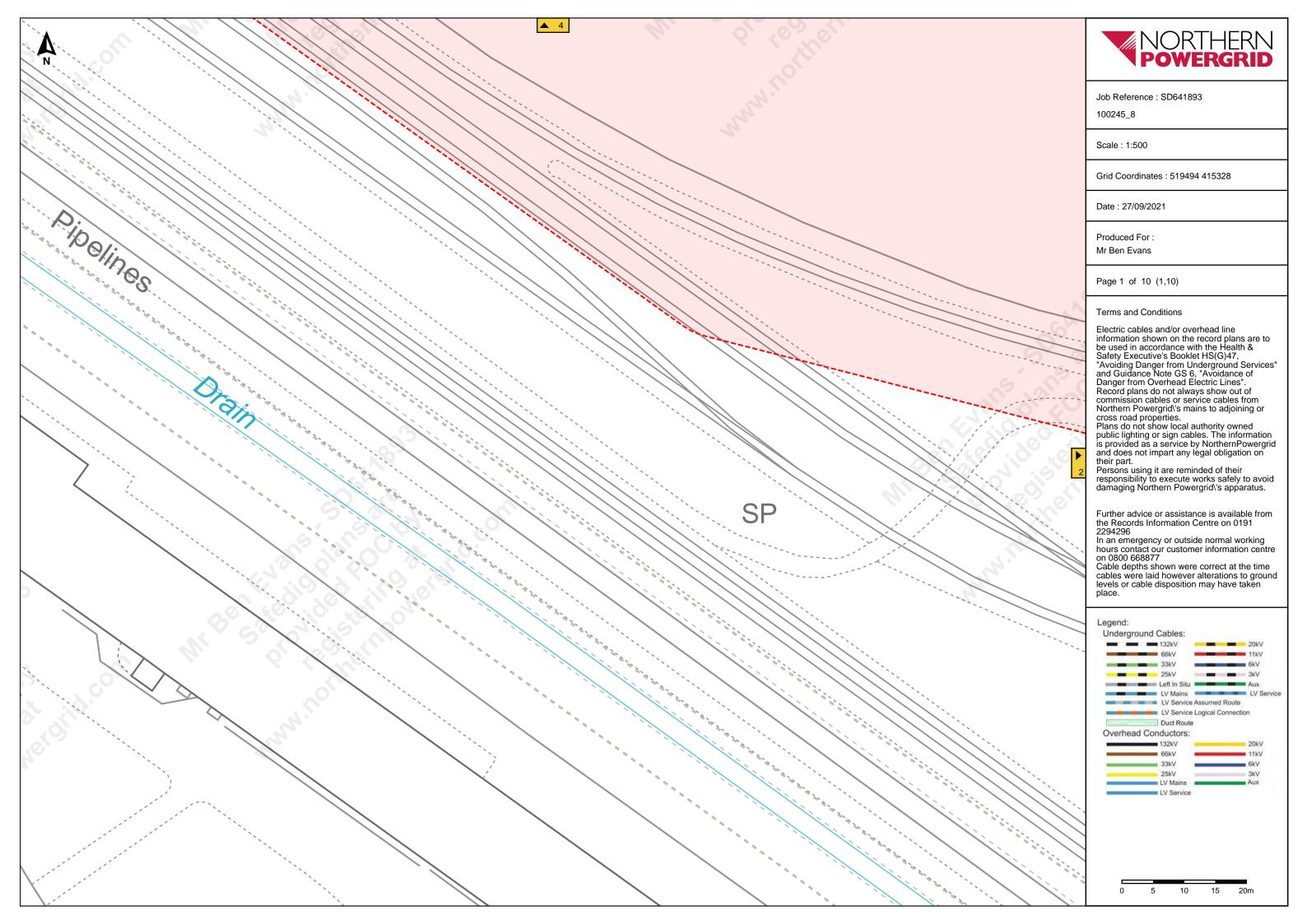


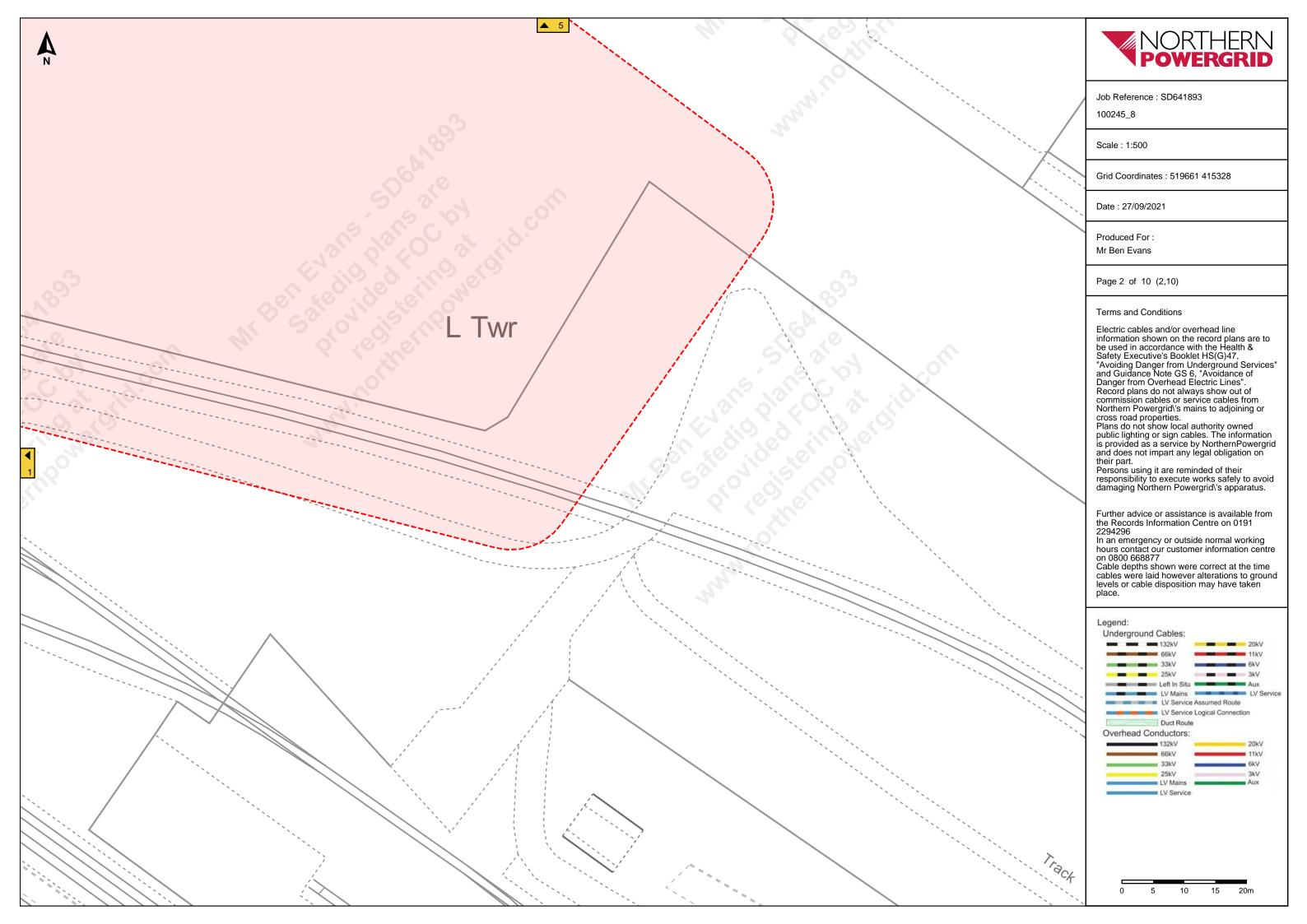


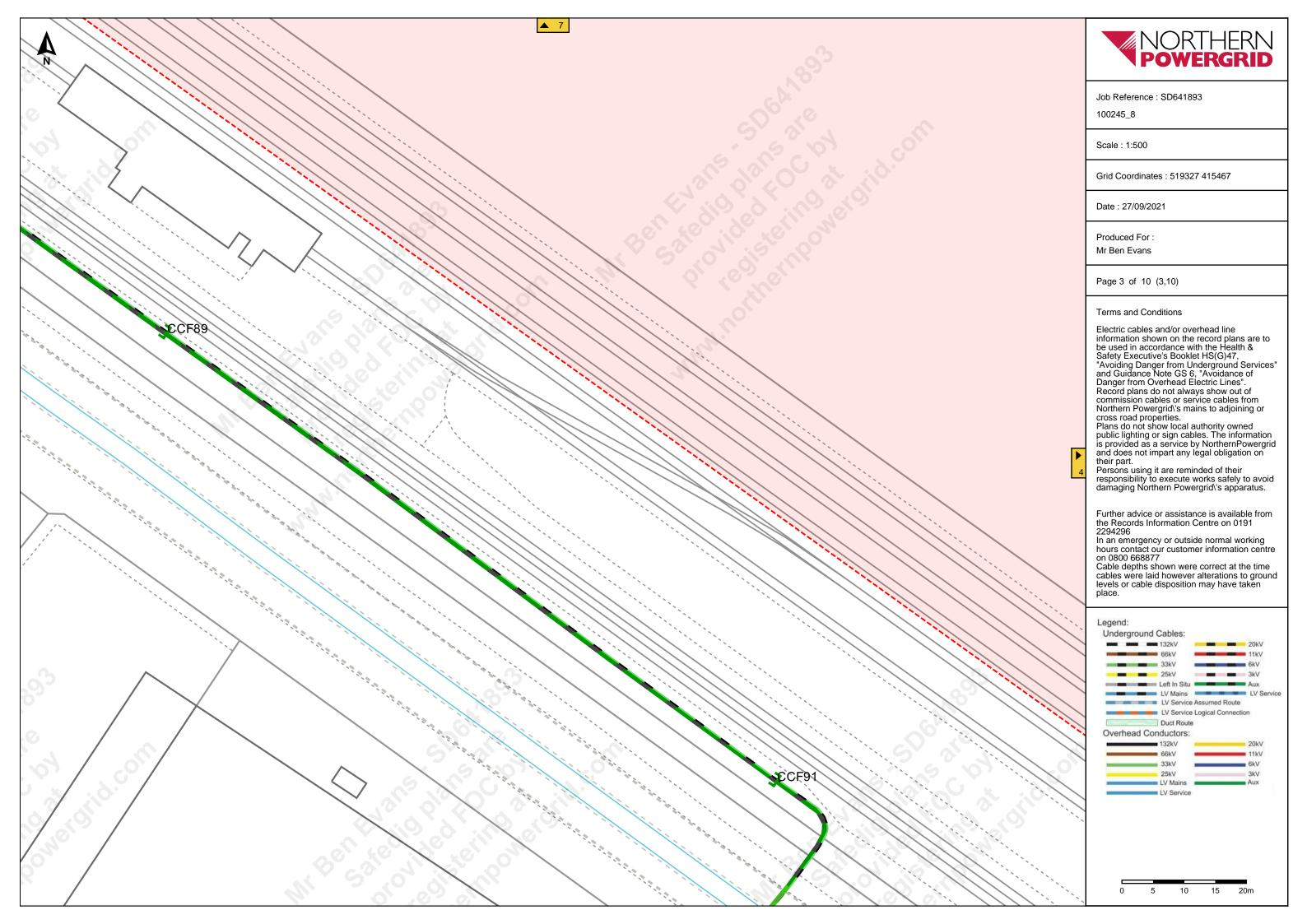


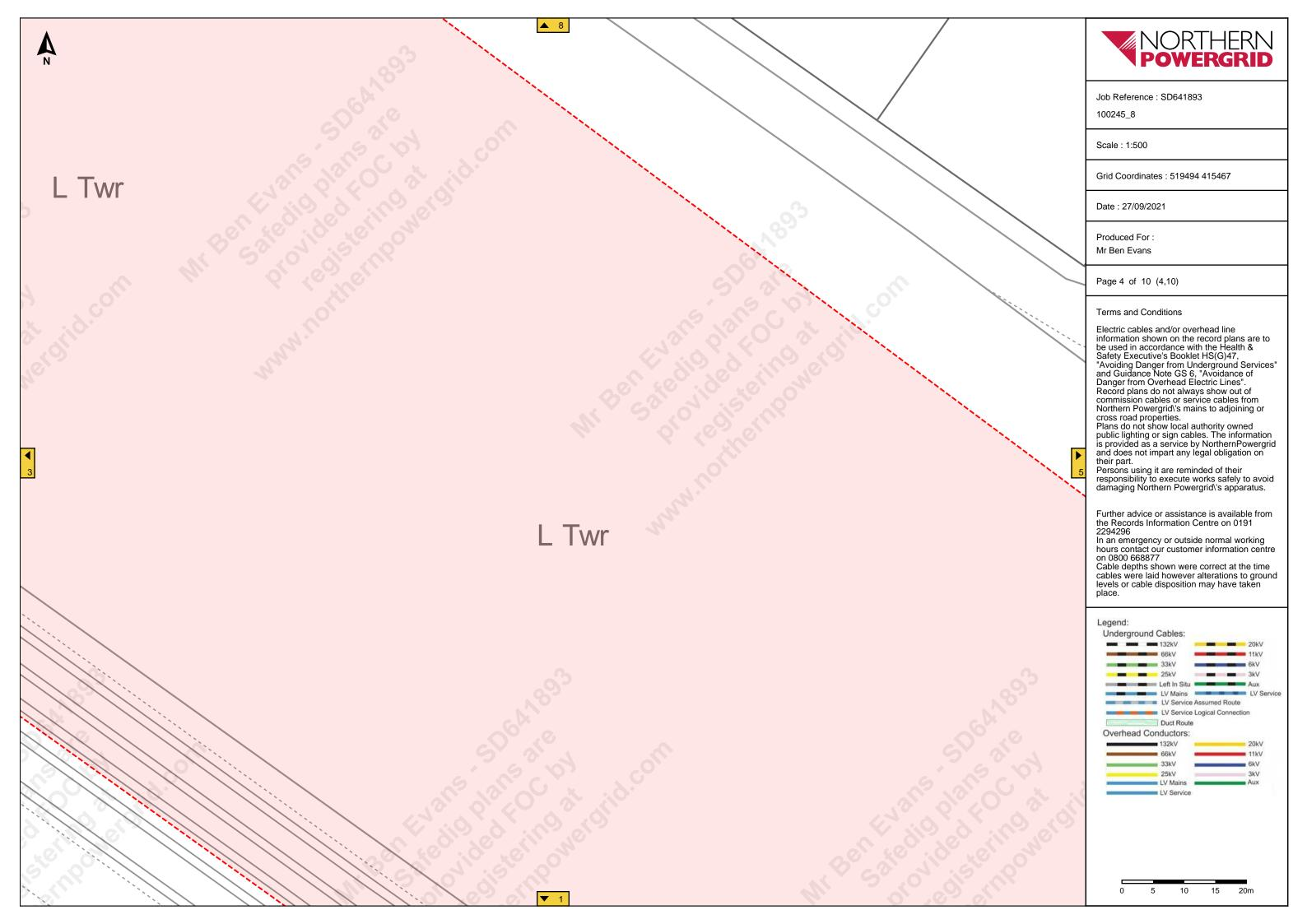


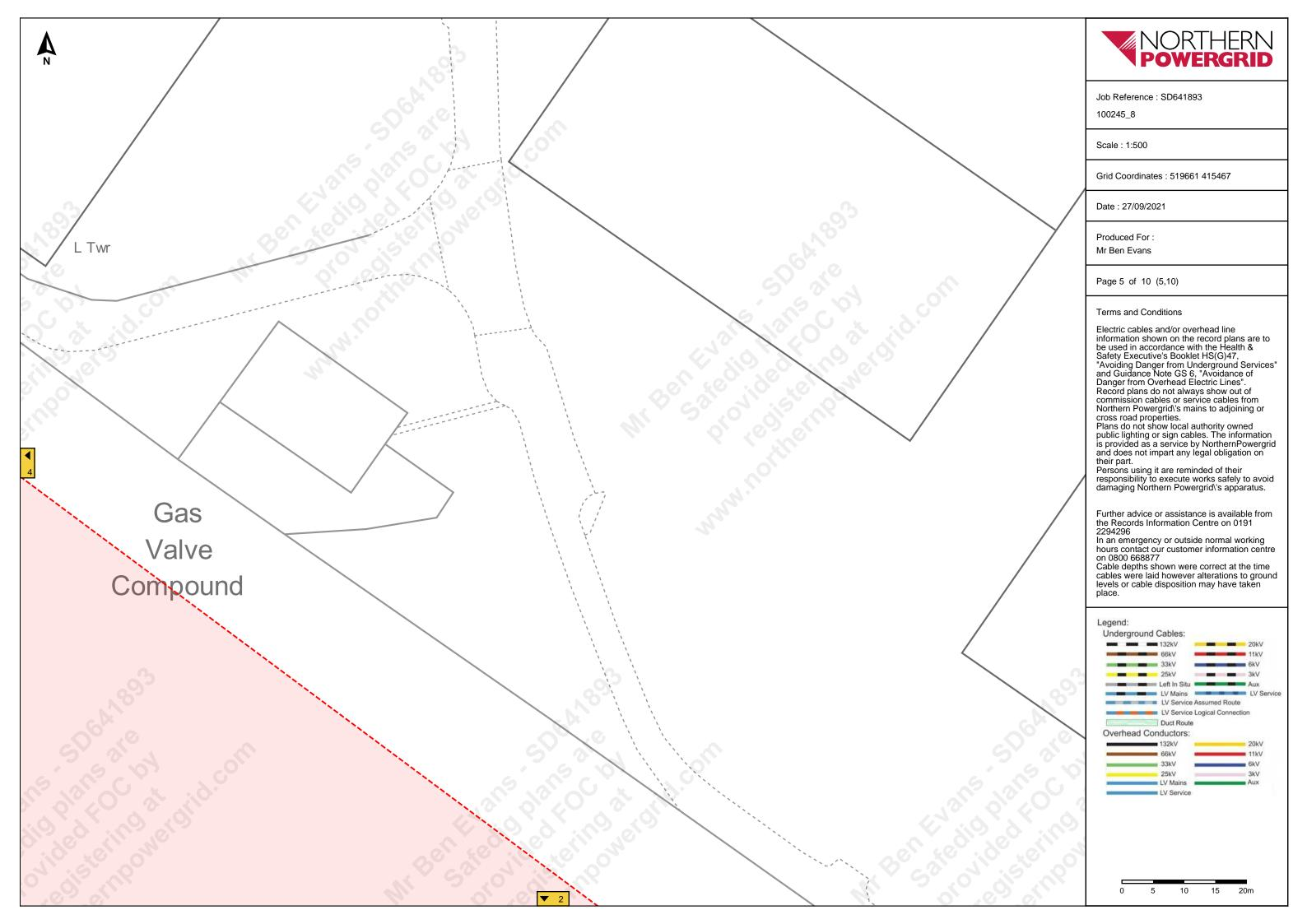


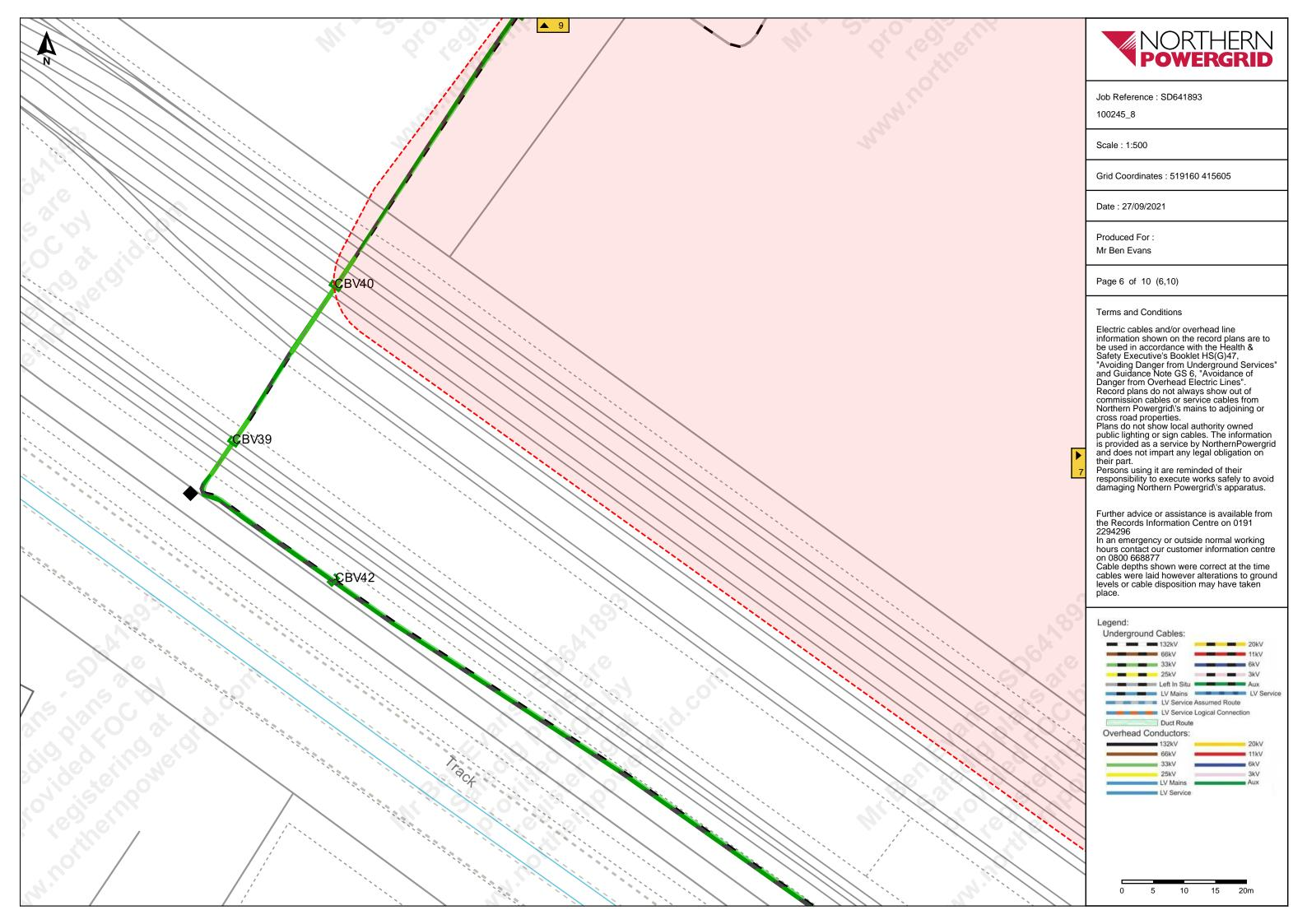


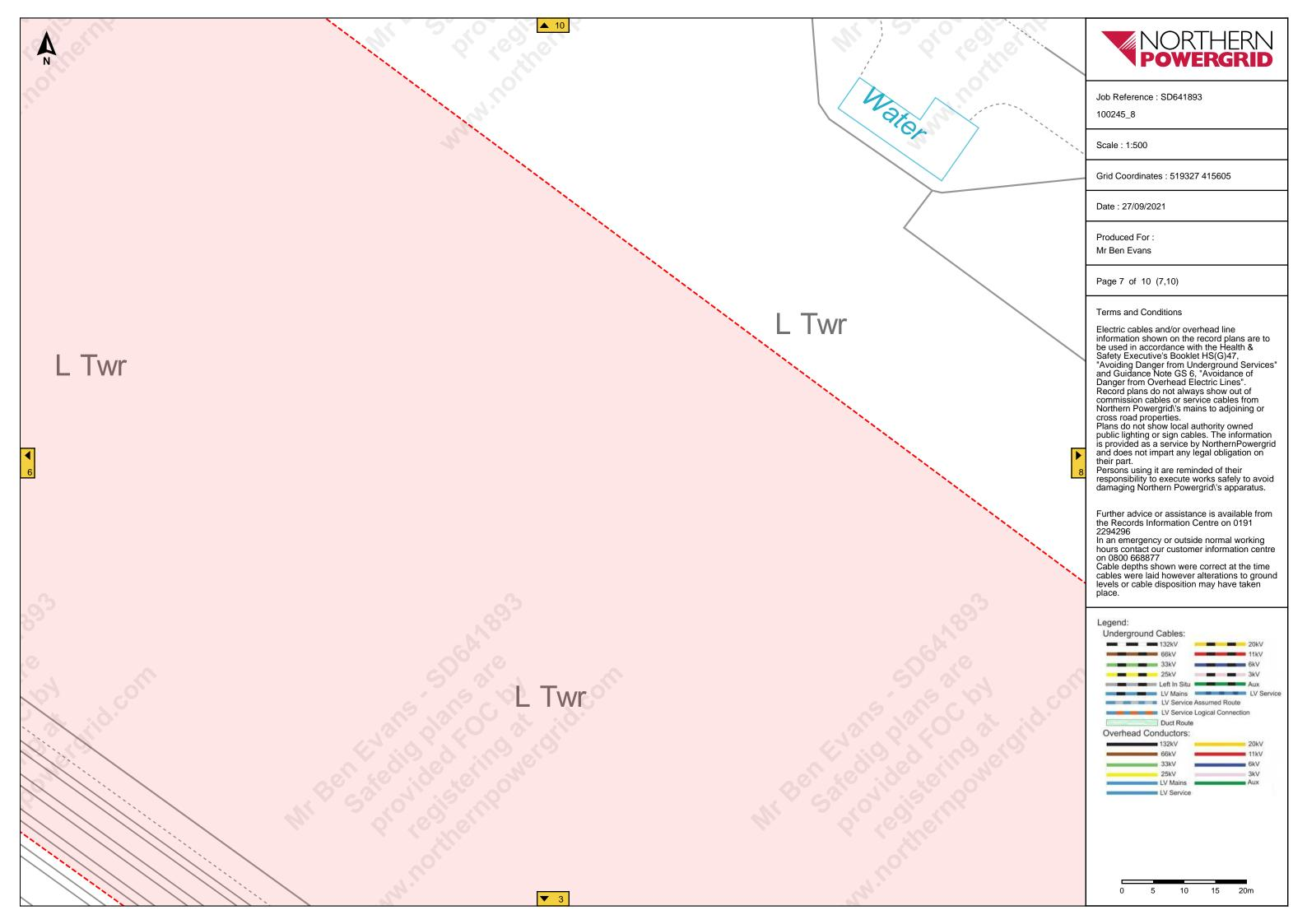


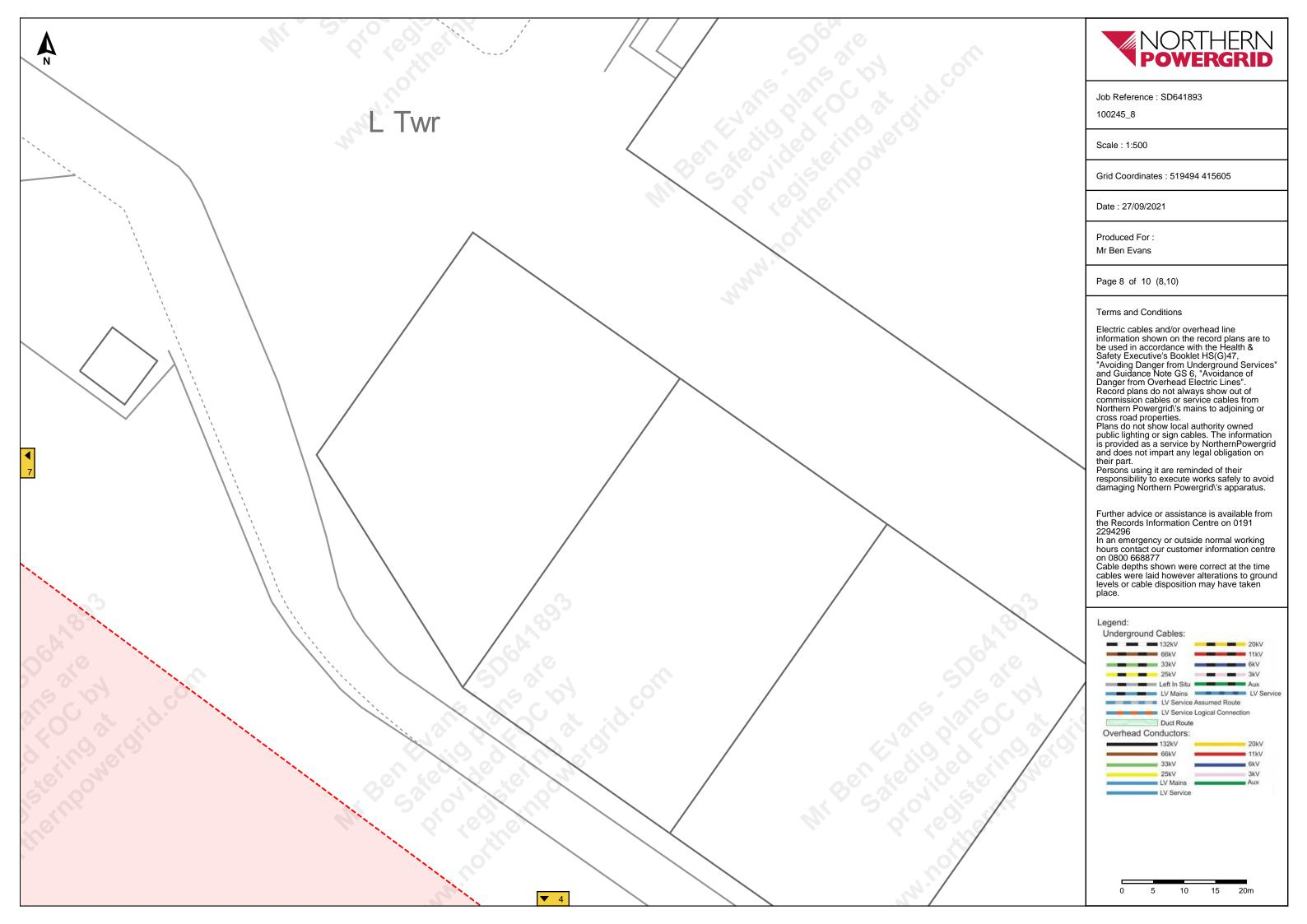


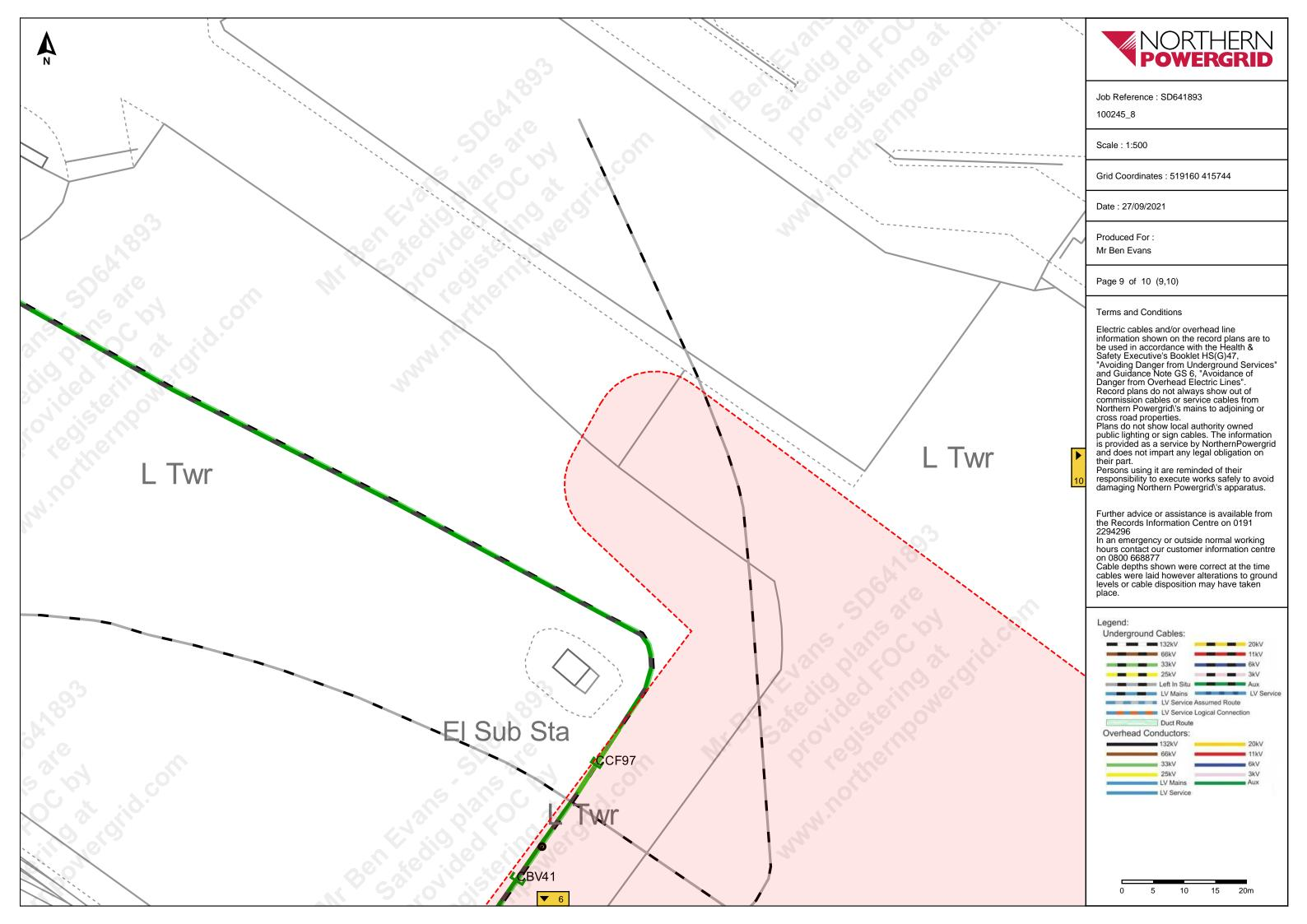


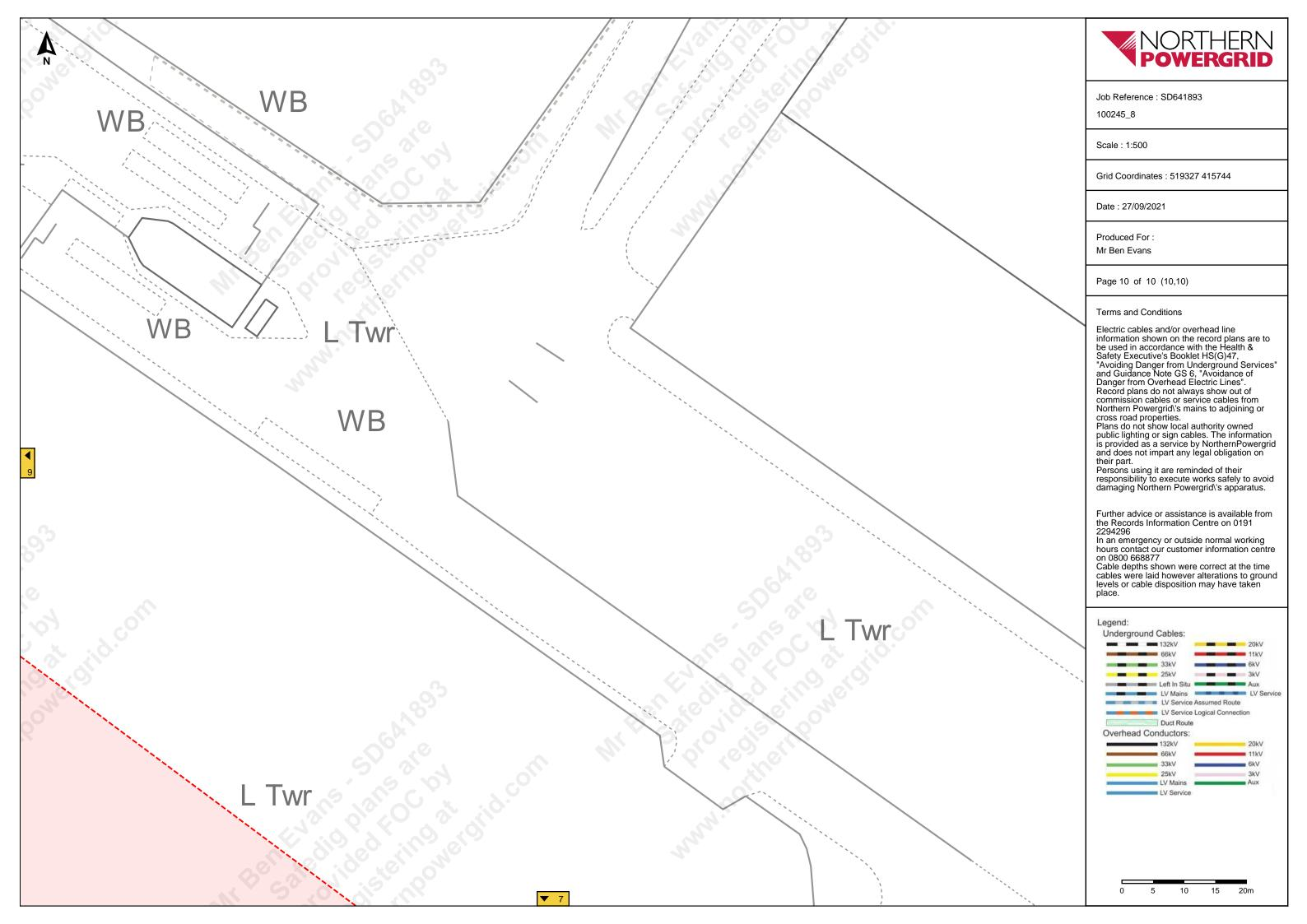














Assume all Northern Powergrid assets are live, unless proved otherwise

Please establish the on-site position of Northern Powergrid assets prior to the commencement of site works

For specialist assistance or enquiries, please use one of the following options:

General enquiries-0800 011 3332

- Option 1 -Electricity emergency or power cut
- Option 2- Electricity bill enquiries
- Option 3- New connection, disconnection, meter enquiry, increased load, service alteration
- Option 4- Request for Safedig Plans
- Option 5- Other general enquiries; including request for site visit, safe working heights

Public safety emergency line -(0800 151 3255)

• Reports of exposed underground cables, grounded overhead conductors etc.

Network connections or diversions - 0800 011 3433

Maximum load enquiries, connection quotation

Wayleave enquiries- Northeast (0191 229 4604) or Yorkshire (01977 605 104)

• Queries relating to ownership of assets, wayleave agreements

If site works are to be performed more than 3 months after you have received safe dig plans from Northern Powergrid, it is advisable that you request a more up to date copy.

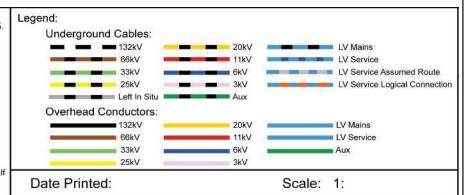
Call Centre Phone Numbers: If the area is located in: North East call 0800 668877, Yorkshire or North Lincs call 0800 375675

Northern Powergrid Holdings Company

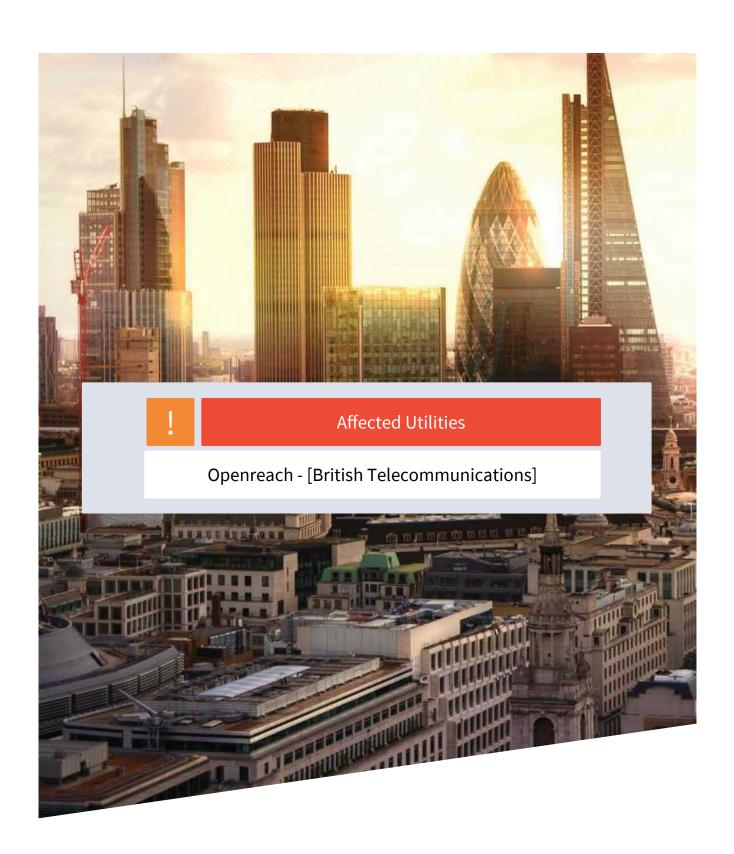
The position of our equipment is shown on the plan as accurately as possible, it may have changed since the plan was produced. Therefore the position of our equipment and those services which may not be shown should be established on site. Electricity cables not owned by Northern Powergrid Holdings Company may be laid in this area and may not be shown on this plan. Where private cables are shown, the information should not be regarded as accurate and should be used for guidance purposes only. In all cases, accurate information should be obtained from the owner of such cables prior to the commencement of work on site.

Reference should be made to HSE Guidance, HS(G)47 'Avoiding Danger from Underground Services' and GS6 'Avoidance of Danger from Overhead Power Lines'.

Reproduced from or based upon the Ordnance Survey map by Northern Powergrid Holdings Compnany by permission of Ordnance Survey on behalf of the Controller of Her Majesty's Stationary Office. Crown (c) Copyright (Northern Powergrid Holdings Company. EL100017931 and EL100036857).



Version 1.1 26th Feb 2018









Our Ref: Ref shown on map

Date of issue: shown on map

email: nnhc@openreach.co.uk

Dear Customer,

NR & SW ACT 1991 - PROPOSED WORKS AT: **SITE LOCATION**

Prior to commencement of work: For free onsite guidance and accurate up to date location of BT Apparatus please contact our Plant Protection Service by the following methods:-

Email the Click Before You Dig Team CBYD@openreach.co.uk
Visit the Click Before You Dig Website www.openreach.co.uk/cbyd

Thank you for your request of **/**/** describing the above proposals.

Enclosed are copies of our drawings marked up to show the approximate locations of BT apparatus in the immediate vicinity of your works. It is intended for general guidance only. No guarantee is given of its accuracy.

The drawings are valid for 90 days from the date of issue and should not be relied upon after this time period has expired.

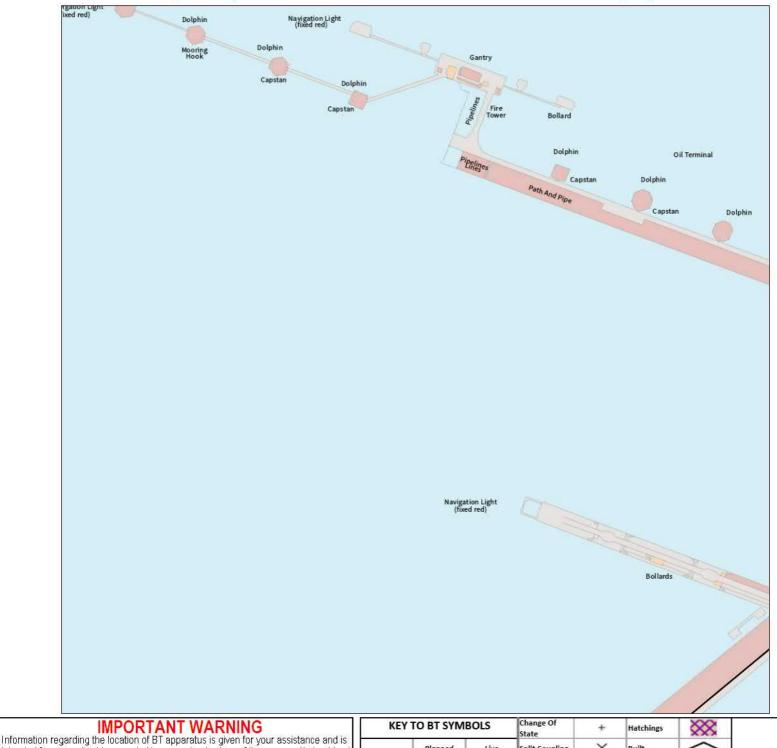
When planning excavation work or other works near to BT apparatus, please be mindful our apparatus may exist at various depths and may deviate from the marked route.

To avoid damage it is recommended that mechanical excavators or borers are not used within 600mm of BT apparatus. If scaffolding is erected, please ensure that our equipment is not enclosed, blocked, covered or otherwise obstructed by the scaffolding.

In the event of BT apparatus being in the area of your works we recommend that your plant/vehicle crossing is either resited, or apply for a budget estimate by submitting detailed plans to our Network Relocation Team at https://www.ournetwork.openreach.co.uk/altering-our-network.aspx

Yours faithfully,

Julie Cullum NNHC & MBE Manager



Information regarding the location of BT apparatus is given for your assistance and is intended for general guidance only. No guarantee is given of its accuracy. It should not be relied upon in the event of excavations or other works being made near to BT apparatus which may exist at various depths and may deviate from the marked route.



openreach

CLICK BEFORE YOU DIG

FOR PROFESSIONAL FREE ON SITE ASSISTANCE PRIOR TO COMMENCEMENT OF EXCAVATION WORKS INCLUDING LOCATE AND MARKING SERVICE

email cbyd@openreach.co.uk

ADVANCE NOTICE REQUIRED (Office hours: Monday - Friday 08.00 to 17.00) www.openreach.co.uk/cbyd

Accidents happen

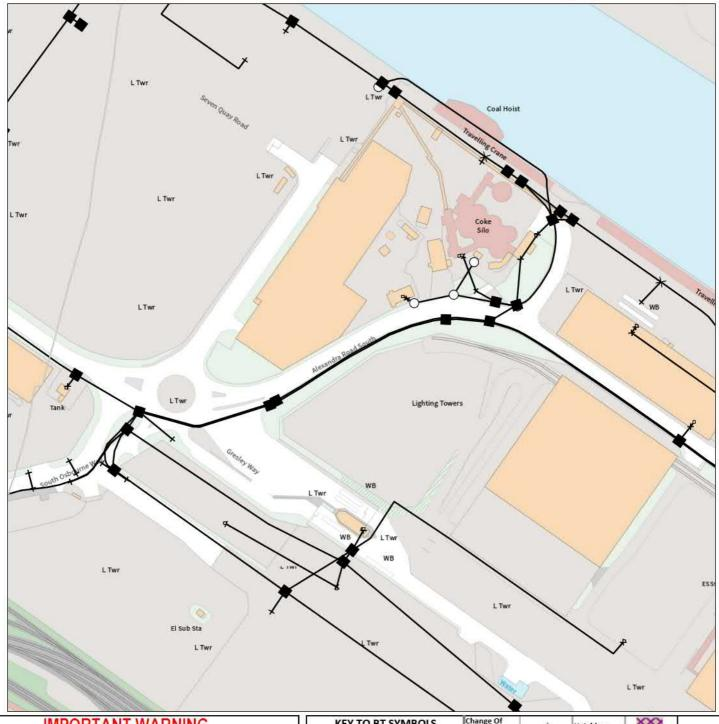
If you do damage any Openreach equipment please let us know by calling 0800 023 2023 (opt 1 + opt 1) and we can get it fixed ASAP

Reproduced from the Ordnance Survey map by BT by permission of Ordnance Survey on behalf of the Controller of Her Majesty's Stationary Office (C) Crown Copyright British Telecommunications plc 100028040

KEY	TO BT SYMI	BOLS	Change Of State	+	Hatchings	***
	Planned	Live	Split Coupling	×	Built	_
PCP	2	図	Duct Tee		Planned	
Pole	0	0	Building		Inferred	^
Box			Kiosk	K	Duct	/
Manhole			100000000000000000000000000000000000000		shown using da bove may be dis	
Cabinet	1		Exist	ing BT Plant n	may not be reco	rded.
					e of preparation ter the date of p	
	Pending Add	In Place	Pending Remove	Not In Use		
Power Cable	HH	NN	AA,	HH		
Power Duct	4 4	1	44	N/A	7	

BT Ref: WHC02239W

Map Reference: (centre) TA2113416356 Easting/Northing: (centre) 521134,416356



IMPORTANT WARNING
Information regarding the location of BT apparatus is given for your assistance and is intended for general guidance only. No guarantee is given of its accuracy. It should not be relied upon in the event of excavations or other works being made near to BT apparatus which may exist at various depths and may deviate from the marked route



CLICK BEFORE YOU DIG

FOR PROFESSIONAL FREE ON SITE ASSISTANCE PRIOR TO COMMENCEMENT OF EXCAVATION WORKS INCLUDING LOCATE AND MARKING SERVICE

email <u>cbyd@openreach.co.uk</u>

ADVANCE NOTICE REQUIRED (Office hours: Monday - Friday 08.00 to 17.00) www.openreach.co.uk/cbyd

Accidents happen

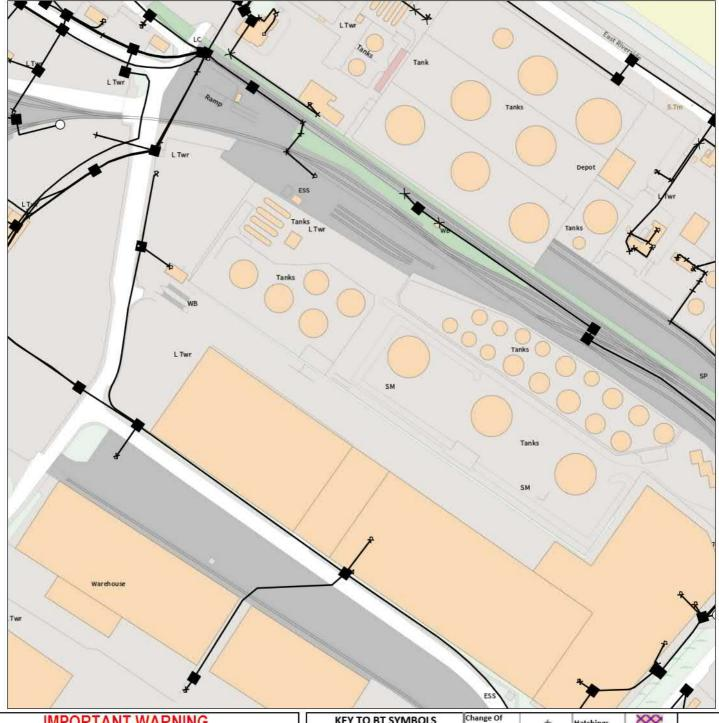
If you do damage any Openreach equipment please let us know by calling 0800 023 2023 (opt 1 + opt 1) and we can get it fixed ASAP

Reproduced from the Ordnance Survey map by BT by permission of Ordnance Survey on behalf of the Controller of Her Majesty's Stationary Office (C) Crown Copyright British Telecommunications plc 100028040

KEY	KEY TO BT SYMBOLS			+	Hatchings	XX
	Planned	Live	Split Coupling	×	Built	^
PCP	2	☒	Duct Tee		Planned	
Pole	0	0	Building		Inferred	^
Вох			Kiosk	K	Duct	/
Manhole			100000000000000000000000000000000000000		shown using da	
Cabinet	Û	Û	Exist Information	ing BT Plant m n valid at time	nay not be reco of preparation ter the date of p	rded. n. Maps are
	Pending Add	In Place	Pending Remove	Not In Use		
Power Cable	HH	NN	AA.	HH		
Power Duct	##	N/N	111	N/A		

BT Ref: EZP02231G

Map Reference: (centre) TA1927615891 Easting/Northing: (centre) 519276,415891



IMPORTANT WARNING
Information regarding the location of BT apparatus is given for your assistance and is intended for general guidance only. No guarantee is given of its accuracy. It should not be relied upon in the event of excavations or other works being made near to BT apparatus which may exist at various depths and may deviate from the marked route



CLICK BEFORE YOU DIG

FOR PROFESSIONAL FREE ON SITE ASSISTANCE PRIOR TO COMMENCEMENT OF EXCAVATION WORKS INCLUDING LOCATE AND MARKING SERVICE

email <u>cbyd@openreach.co.uk</u>

ADVANCE NOTICE REQUIRED (Office hours: Monday - Friday 08.00 to 17.00) www.openreach.co.uk/cbyd

Accidents happen

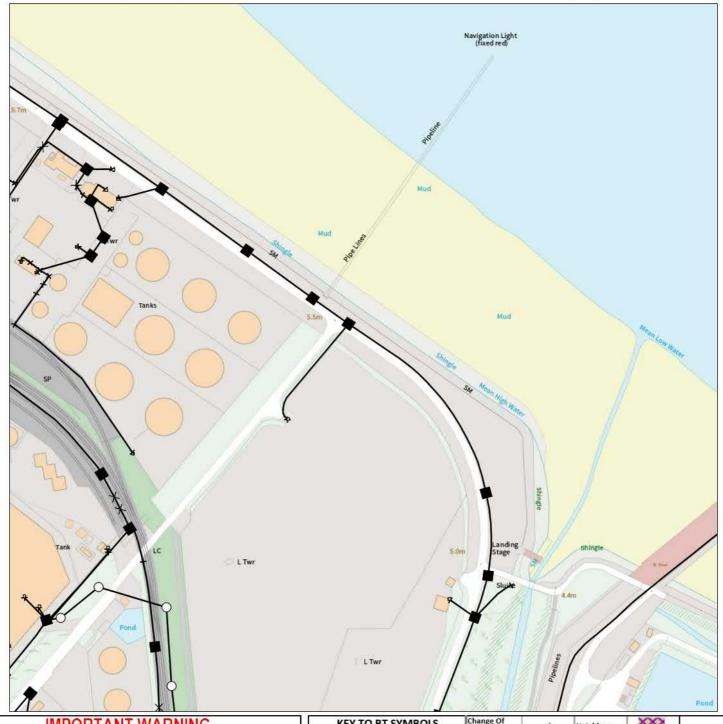
If you do damage any Openreach equipment please let us know by calling 0800 023 2023 (opt 1 + opt 1) and we can get it fixed ASAP

Reproduced from the Ordnance Survey map by BT by permission of Ordnance Survey on behalf of the Controller of Her Majesty's Stationary Office (C) Crown Copyright British Telecommunications plc 100028040

			- 1	1		11/
KEY TO BT SYMBOLS			Change Of State	+	Hatchings	XX
	Planned	Live	Split Coupling	×	Built	^
PCP	2	図	Duct Tee	•	Planned	
Pole	0	0	Building		Inferred	^
Вох			Kiosk	K	Duct	/
Manhole		•	A CONTRACTOR OF THE SECOND		shown using di	
Cabinet	Û	Û	Exist Information	ing BT Plant r n valid at tim	bove may be di may not be reco e of preparatio ter the date of p	orded. n. Maps are
	Pending Add	In Place	Pending Remove	Not In Use]	
Power Cable	HH	NN	A A	HH		
#2000 SUI#884#8	4 4	1	44	51/5	7	

BT Ref: VSM02237B

Map Reference: (centre) TA2020515891 Easting/Northing: (centre) 520205,415891



IMPORTANT WARNING
Information regarding the location of BT apparatus is given for your assistance and is intended for general guidance only. No guarantee is given of its accuracy. It should not be relied upon in the event of excavations or other works being made near to BT apparatus which may exist at various depths and may deviate from the marked route



CLICK BEFORE YOU DIG

FOR PROFESSIONAL FREE ON SITE ASSISTANCE PRIOR TO COMMENCEMENT OF EXCAVATION WORKS INCLUDING LOCATE AND MARKING SERVICE

email <u>cbyd@openreach.co.uk</u>

ADVANCE NOTICE REQUIRED (Office hours: Monday - Friday 08.00 to 17.00) www.openreach.co.uk/cbyd

Accidents happen

If you do damage any Openreach equipment please let us know by calling 0800 023 2023 (opt 1 + opt 1) and we can get it fixed ASAP

Reproduced from the Ordnance Survey map by BT by permission of Ordnance Survey on behalf of the Controller of Her Majesty's Stationary Office (C) Crown Copyright British Telecommunications plc 100028040

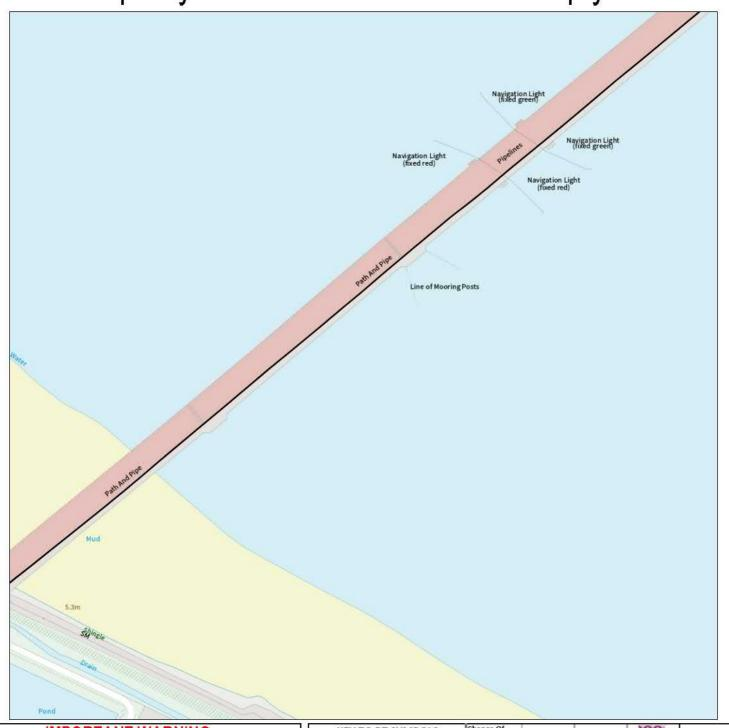
KEY TO BT SYMBOLS			Change Of State	+	Hatchings	XX
	Planned	Live	Split Coupling	×	Built	^
PCP	2	図	Duct Tee		Planned	
Pole	0	0	Building		Inferred	^
Вох			Kiosk	K	Duct	/
Manhole			100000000000000000000000000000000000000		shown using da	
Cabinet	Û	Û	Exist Information	ing BT Plant r n valid at tim	may not be reco e of preparation	rded. n. Maps are
	r			or 90 days at	ter the date of p	oublication.
	Pending Add	In Place	Pending Remove	Not In Use		
Power Cable	HH	HH	AA.	HH		
	1 1	/	1 1 1		7	

BT Ref: EXG02231J

Map Reference: (centre) TA2067015891 Easting/Northing: (centre) 520670,415891

Issued: 27/09/2021 14:24:07

Power Duct / / /



IMPORTANT WARNING
Information regarding the location of BT apparatus is given for your assistance and is intended for general guidance only. No guarantee is given of its accuracy. It should not be relied upon in the event of excavations or other works being made near to BT apparatus which may exist at various depths and may deviate from the marked route



CLICK BEFORE YOU DIG

FOR PROFESSIONAL FREE ON SITE ASSISTANCE PRIOR TO COMMENCEMENT OF EXCAVATION WORKS INCLUDING LOCATE AND MARKING SERVICE

email <u>cbyd@openreach.co.uk</u>

ADVANCE NOTICE REQUIRED (Office hours: Monday - Friday 08.00 to 17.00) www.openreach.co.uk/cbyd

Accidents happen

If you do damage any Openreach equipment please let us know by calling 0800 023 2023 (opt 1 + opt 1) and we can get it fixed ASAP

Reproduced from the Ordnance Survey map by BT by permission of Ordnance Survey on behalf of the Controller of Her Majesty's Stationary Office (C) Crown Copyright British Telecommunications plc 100028040

KEY TO BT SYMBOLS			Change Of State	+	Hatchings	XX		
	Planned	Live	Split Coupling	×	Built	^		
PCP	2	図	Duct Tee		Planned			
Pole	0	0	Building		Inferred	^		
Box			Kiosk	(K)	Duct	/		
Manhole			A CONTRACTOR OF THE SECOND	Other proposed plant is shown using dashed lines. BT Symbols not listed above may be disregarded.				
Cabinet	Û	Û	Exist	ing BT Plant n	nay not be reco	rded.		
					ter the date of p			
	Pending Add	In Place	Pending Remove	Not In Use				
Power Cable	HH	NN	A A	HH				
-			1 1		7			

BT Ref: TKN02249L

Map Reference: (centre) TA2113415891 Easting/Northing: (centre) 521134,415891



IMPORTANT WARNING
Information regarding the location of BT apparatus is given for your assistance and is intended for general guidance only. No guarantee is given of its accuracy. It should not be relied upon in the event of excavations or other works being made near to BT apparatus which may exist at various depths and may deviate from the marked route



CLICK BEFORE YOU DIG

FOR PROFESSIONAL FREE ON SITE ASSISTANCE PRIOR TO COMMENCEMENT OF EXCAVATION WORKS INCLUDING LOCATE AND MARKING SERVICE

email <u>cbyd@openreach.co.uk</u>

ADVANCE NOTICE REQUIRED (Office hours: Monday - Friday 08.00 to 17.00) www.openreach.co.uk/cbyd

Accidents happen

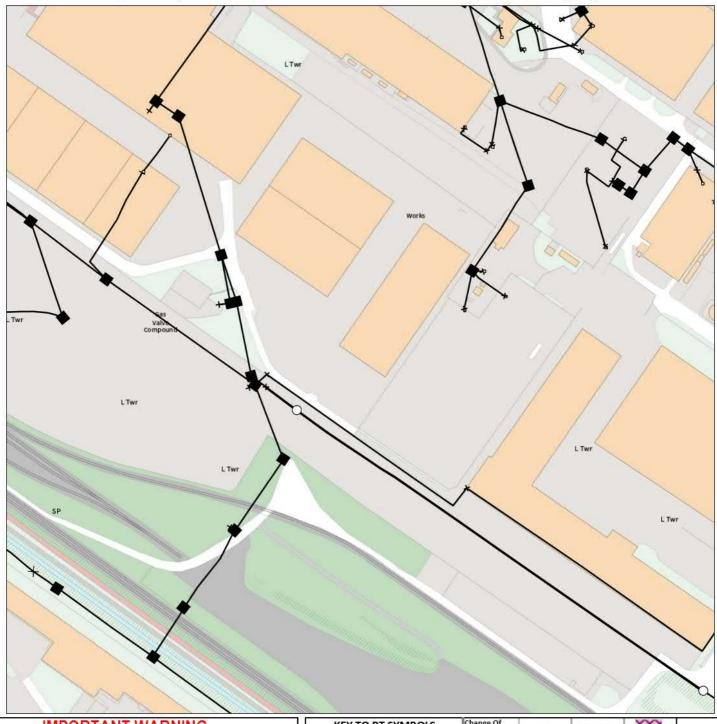
If you do damage any Openreach equipment please let us know by calling 0800 023 2023 (opt 1 + opt 1) and we can get it fixed ASAP

Reproduced from the Ordnance Survey map by BT by permission of Ordnance Survey on behalf of the Controller of Her Majesty's Stationary Office (C) Crown Copyright British Telecommunications plc 100028040

KEY	TO BT SYM	BOLS	Change Of State	+	Hatchings	XX
	Planned	Live	Split Coupling	×	Built	^
PCP	2	図	Duct Tee		Planned	
Pole	0	0	Building		Inferred	^
Вох			Kiosk	K	Duct	/
Manhole			3.671.630.630.630.630.630.630		shown using da	
Cabinet	Û	Û	Existi Information	ing BT Plant r valid at tim	bove may be di: may not be reco e of preparation ter the date of p	rded. n. Maps are
	Pending Add	In Place	Pending Remove	Not In Use		
Power Cable	HH	NN	AA.	HH		
Danis Direk	44	-	44	N1/6	7	

BT Ref: NWQ02245X

Map Reference: (centre) TA1927615426 Easting/Northing: (centre) 519276,415426



IMPORTANT WARNING
Information regarding the location of BT apparatus is given for your assistance and is intended for general guidance only. No guarantee is given of its accuracy. It should not be relied upon in the event of excavations or other works being made near to BT apparatus which may exist at various depths and may deviate from the marked route



CLICK BEFORE YOU DIG

FOR PROFESSIONAL FREE ON SITE ASSISTANCE PRIOR TO COMMENCEMENT OF EXCAVATION WORKS INCLUDING LOCATE AND MARKING SERVICE

email <u>cbyd@openreach.co.uk</u>

ADVANCE NOTICE REQUIRED (Office hours: Monday - Friday 08.00 to 17.00) www.openreach.co.uk/cbyd

Accidents happen

If you do damage any Openreach equipment please let us know by calling 0800 023 2023 (opt 1 + opt 1) and we can get it fixed ASAP

Reproduced from the Ordnance Survey map by BT by permission of Ordnance Survey on behalf of the Controller of Her Majesty's Stationary Office (C) Crown Copyright British Telecommunications plc 100028040

KEY	TO BT SYM	BOLS	Change Of State	+	Hatchings	XX
	Planned	Live	Split Coupling	×	Built	^
РСР	2	囟	Duct Tee		Planned	
Pole	0	0	Building		Inferred	^
Box			Kiosk	K	Duct	/
Manhole			A COLOR DE LA CASA DEL CASA DE LA CASA DEL CASA DE LA C		shown using da	
Cabinet	Û	Û	Exist Information	ing BT Plant n n valid at time	bove may be di nay not be reco e of preparation ter the date of p	rded. n. Maps are
	Pending Add	In Place	Pending Remove	Not In Use		
Power Cable	HH	NN	AA.	HH		
-	The second second	Anna San San San San San San San San San		-	-	

BT Ref: OUG02244F

Power Duct

Map Reference: (centre) TA1974115426 Easting/Northing: (centre) 519741,415426



IMPORTANT WARNING
Information regarding the location of BT apparatus is given for your assistance and is intended for general guidance only. No guarantee is given of its accuracy. It should not be relied upon in the event of excavations or other works being made near to BT apparatus which may exist at various depths and may deviate from the marked route



CLICK BEFORE YOU DIG

FOR PROFESSIONAL FREE ON SITE ASSISTANCE PRIOR TO COMMENCEMENT OF EXCAVATION WORKS INCLUDING LOCATE AND MARKING SERVICE

email <u>cbyd@openreach.co.uk</u>

ADVANCE NOTICE REQUIRED (Office hours: Monday - Friday 08.00 to 17.00) www.openreach.co.uk/cbyd

Accidents happen

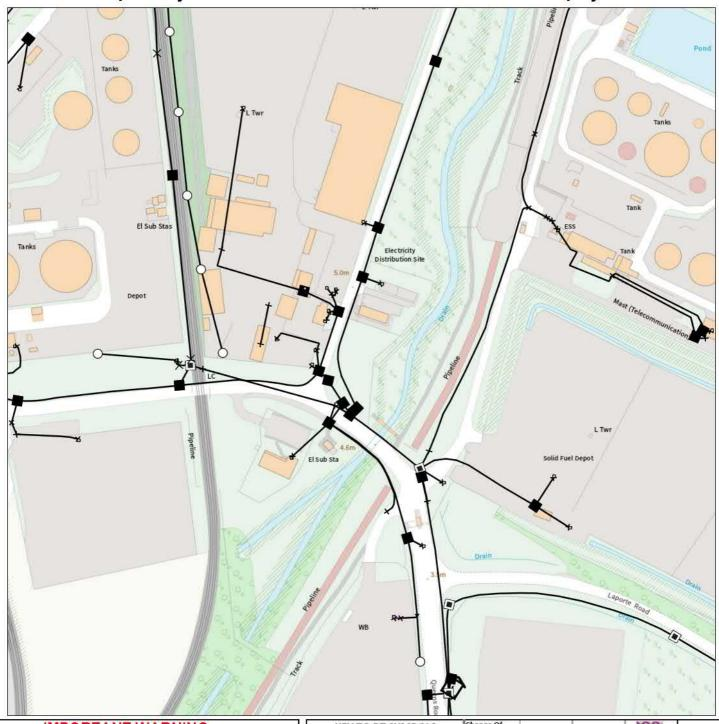
If you do damage any Openreach equipment please let us know by calling 0800 023 2023 (opt 1 + opt 1) and we can get it fixed ASAP

Reproduced from the Ordnance Survey map by BT by permission of Ordnance Survey on behalf of the Controller of Her Majesty's Stationary Office (C) Crown Copyright British Telecommunications plc 100028040

KEY TO BT SYMBOLS			Change Of State	+	Hatchings	XX
	Planned	Live	Split Coupling	×	Built	^
PCP	愈	図	Duct Tee		Planned	
Pole	0	0	Building		Inferred	^
Вох			Kiosk	(K)	Duct	/
Manhole			100000000000000000000000000000000000000		shown using da	
Cabinet	Û	Û	Exist	ing BT Plant m	nay not be reco of preparation	rded.
			only valid f	or 90 days aft	ter the date of p	ublication.
	Pending Add	In Place	Pending Remove	Not In Use		
Power Cable	HH	NN	AA.	HH		
Power Duct	##	W N	##1	N/A	7	

BT Ref: UHM02249A

Map Reference: (centre) TA2020515426 Easting/Northing: (centre) 520205,415426



IMPORTANT WARNING
Information regarding the location of BT apparatus is given for your assistance and is intended for general guidance only. No guarantee is given of its accuracy. It should not be relied upon in the event of excavations or other works being made near to BT apparatus which may exist at various depths and may deviate from the marked route



CLICK BEFORE YOU DIG

FOR PROFESSIONAL FREE ON SITE ASSISTANCE PRIOR TO COMMENCEMENT OF EXCAVATION WORKS INCLUDING LOCATE AND MARKING SERVICE

email <u>cbyd@openreach.co.uk</u>

ADVANCE NOTICE REQUIRED (Office hours: Monday - Friday 08.00 to 17.00) www.openreach.co.uk/cbyd

Accidents happen

If you do damage any Openreach equipment please let us know by calling 0800 023 2023 (opt 1 + opt 1) and we can get it fixed ASAP

Reproduced from the Ordnance Survey map by BT by permission of Ordnance Survey on behalf of the Controller of Her Majesty's Stationary Office (C) Crown Copyright British Telecommunications plc 100028040

KEY TO BT SYMBOLS			Change Of State	+	Hatchings	XX
	Planned	Live	Split Coupling	×	Built	^
PCP	2	図	Duct Tee		Planned	
Pole	0	0	Building		Inferred	^
Box			Kiosk	K	Duct	/
Manhole			100000000000000000000000000000000000000		shown using da	
Cabinet		Û	Exist Information	ing BT Plant n n valid at time	nay not be reco of preparation ter the date of p	rded. n. Maps are
	Pending Add	In Place	Pending Remove	Not In Use		
Power Cable	HH	NN	AA.	HH		
Power Duct	##	W N	100	N/A	1	

BT Ref: VYK02246U

Map Reference: (centre) TA2067015426 Easting/Northing: (centre) 520670,415426



IMPORTANT WARNING
Information regarding the location of BT apparatus is given for your assistance and is intended for general guidance only. No guarantee is given of its accuracy. It should not be relied upon in the event of excavations or other works being made near to BT apparatus which may exist at various depths and may deviate from the marked route



CLICK BEFORE YOU DIG

FOR PROFESSIONAL FREE ON SITE ASSISTANCE PRIOR TO COMMENCEMENT OF EXCAVATION WORKS INCLUDING LOCATE AND MARKING SERVICE

email <u>cbyd@openreach.co.uk</u>

ADVANCE NOTICE REQUIRED (Office hours: Monday - Friday 08.00 to 17.00) www.openreach.co.uk/cbyd

Accidents happen

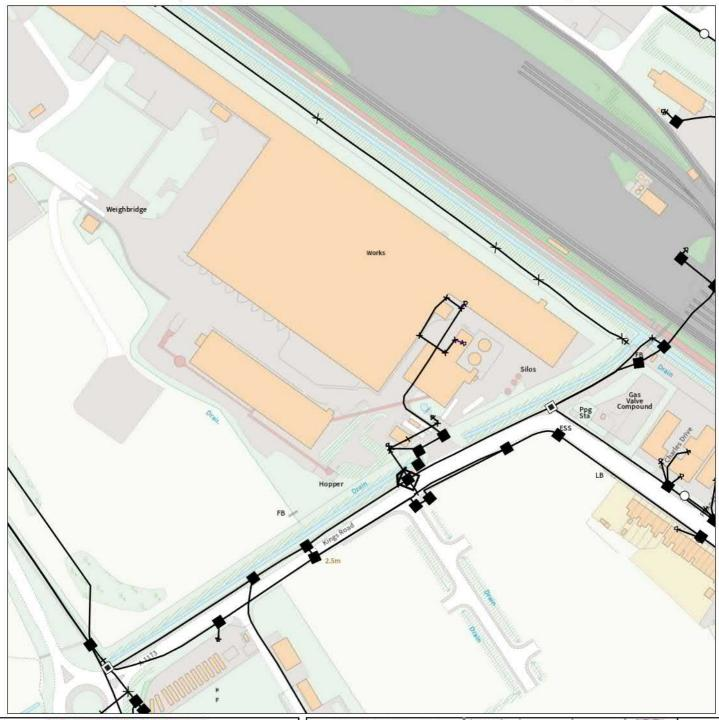
If you do damage any Openreach equipment please let us know by calling 0800 023 2023 (opt 1 + opt 1) and we can get it fixed ASAP

Reproduced from the Ordnance Survey map by BT by permission of Ordnance Survey on behalf of the Controller of Her Majesty's Stationary Office (C) Crown Copyright British Telecommunications plc 100028040

KEY TO BT SYMBOLS			Change Of State	+	Hatchings	***	
	Planned	Live	Split Coupling	×	Built	^	
PCP	2	Ø	Duct Tee		Planned		
Pole	0	0	Building		Inferred	^	
Вох			Kiosk	(K)	Duct		
Manhole			Other proposed plant is shown using dashed lines. BT Symbols not listed above may be disregarded.				
Cabinet		Û	Existi Information	ing BT Plant n valid at time	nay not be reco e of preparation ter the date of p	rded. n. Maps are	
	Pending Add	In Place	Pending Remove	Not In Use			
Power Cable	HH	NN	AA.	HH			
Power Duct	44	1	44	N/A	1		

BT Ref: MPU02241H

Map Reference: (centre) TA2113415426 Easting/Northing: (centre) 521134,415426



IMPORTANT WARNING
Information regarding the location of BT apparatus is given for your assistance and is intended for general guidance only. No guarantee is given of its accuracy. It should not be relied upon in the event of excavations or other works being made near to BT apparatus which may exist at various depths and may deviate from the marked route



CLICK BEFORE YOU DIG

FOR PROFESSIONAL FREE ON SITE ASSISTANCE PRIOR TO COMMENCEMENT OF EXCAVATION WORKS INCLUDING LOCATE AND MARKING SERVICE

email <u>cbyd@openreach.co.uk</u>

ADVANCE NOTICE REQUIRED (Office hours: Monday - Friday 08.00 to 17.00) www.openreach.co.uk/cbyd

Accidents happen

If you do damage any Openreach equipment please let us know by calling 0800 023 2023 (opt 1 + opt 1) and we can get it fixed ASAP

Reproduced from the Ordnance Survey map by BT by permission of Ordnance Survey on behalf of the Controller of Her Majesty's Stationary Office (C) Crown Copyright British Telecommunications plc 100028040

KEY TO BT SYMBOLS			Change Of State	+	Hatchings	XX	
	Planned	Live	Split Coupling	×	Built	^	
РСР	1	図	Duct Tee		Planned		
Pole	0	0	Building		Inferred	^	
Вох	4		Kiosk	(K)	Duct	/	
Manhole			Other proposed plant is shown using dashed lines. BT Symbols not listed above may be disregarded.				
Cabinet		Û	Existi Information	ing BT Plant n valid at time	nay not be reco of preparation ter the date of p	rded. n. Maps are	
	Pending Add	In Place	Pending Remove	Not In Use			
Power Cable	HH	NN	AA.	HH			
Power Duct	**	N/N	++1	N/A	1		

BT Ref: VYF02249Y

Map Reference: (centre) TA1974114962 Easting/Northing: (centre) 519741,414962



IMPORTANT WARNING
Information regarding the location of BT apparatus is given for your assistance and is intended for general guidance only. No guarantee is given of its accuracy. It should not be relied upon in the event of excavations or other works being made near to BT apparatus which may exist at various depths and may deviate from the marked route



CLICK BEFORE YOU DIG

FOR PROFESSIONAL FREE ON SITE ASSISTANCE PRIOR TO COMMENCEMENT OF EXCAVATION WORKS INCLUDING LOCATE AND MARKING SERVICE

email <u>cbyd@openreach.co.uk</u>

ADVANCE NOTICE REQUIRED (Office hours: Monday - Friday 08.00 to 17.00) www.openreach.co.uk/cbyd

Accidents happen

If you do damage any Openreach equipment please let us know by calling 0800 023 2023 (opt 1 + opt 1) and we can get it fixed ASAP

Reproduced from the Ordnance Survey map by BT by permission of Ordnance Survey on behalf of the Controller of Her Majesty's Stationary Office (C) Crown Copyright British Telecommunications plc 100028040

KEY	KEY TO BT SYMBOLS			+	Hatchings	XX	
	Planned	Live	Split Coupling	×	Built	^	
PCP	2	図	Duct Tee		Planned		
Pole	0	0	Building		Inferred	^	
Box			Kiosk	K	Duct	/	
Manhole			Other proposed plant is shown using dashed lines. BT Symbols not listed above may be disregarded.				
Cabinet	Û	Û	Exist Information	ing BT Plant n n valid at time	nay not be record of preparation ter the date of p	rded. n. Maps are	
	Pending Add	In Place	Pending Remove	Not In Use		asireston:	
Power Cable	HH	HN	A A	HH			
Power Duct	**	-W-W	++1	N/A	1		

BT Ref: QTN02241B

Map Reference: (centre) TA2020514962 Easting/Northing: (centre) 520205,414962